Pilot Study for Contracting and Use of Advanced Classification in the Military Munitions Response Program

John M. Jackson Geophysicist USACE-Sacramento District









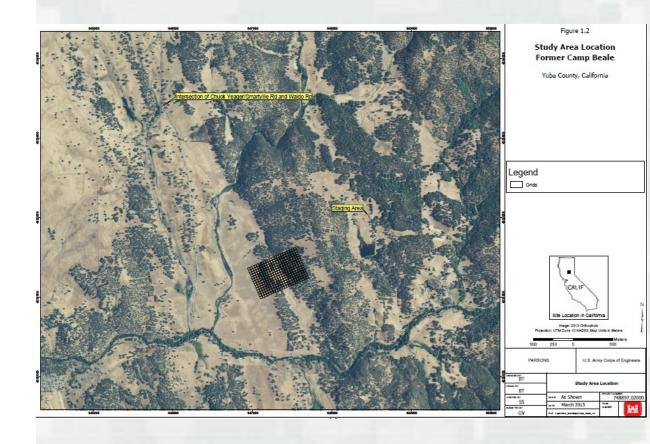
US Army Corps of Engineers BUILDING STRONG_®

Agenda

- Background
- Purpose and Intent of Pilot Study at Camp Beale
- Initial Results
- Intrusive Investigation and Verification Process
- Rough costing estimates



Background



- ESTCP selects Former
 Camp Beale for FY10
 Advanced
 Classification
 Demonstration (fourth in their series)
- 50 acres of EM61 data (75 cm line spacing) is collected across site of which ~10 acres is selected for the demonstration and recollected at 50 cm spacing



Background cont.

- Summer of 2010: During site walk, USACE and DTSC discuss what to do with remaining EM61 data and brainstorm Pilot Study
- Fall of 2011: Multiple Advanced Sensors and multiple processors demonstrate resounding success
- December 2011: Confirm 75cm line spacing detects TOI from Beale Demonstration
- January 2012: Scope of Work for Phase 1 agreed to by USACE and DTSC
- March 2012: Project kick-off meeting with DTSC, USACE and ESTCP
- April 2012: Blind Seeding Plan acknowledged as appropriate by USACE and DTSC and TLI is funded to perform blind seeding
- Spring 2012: Parsons funded to perform Phase 1
- December 2012: Parsons funded to perform Phase II
- Intrusive Investigation and verification planned for May 2013



Pilot Study Objective

- Objective: learn how to apply a classification process in a real-world setting and actually leave metal in the ground, where both USACE and the DTSC agree on what is left in the ground does not need to be recovered
- Two phase project:
 - Phase 1 Classify detected anomalies as TOI or Not TOI; come to consensus on dig list and don't dig list
 - Phase 2 Dig the dig list, verify the process, write a report



What we <u>will</u> get from this pilot study

- A classification process and a verification process that are acceptable to both USACE and DTSC
- UXO recovery over 25 more acres of Former Camp Beale
- A statement from USACE and DTSC that most, and perhaps all, explosive hazards have been recovered from the pilot study area
- A model to implement advanced classification on future projects

What we <u>will not get</u> from this pilot study

- Response Complete for the MRS
- A proven UXO-free site



Beale II, Phase I

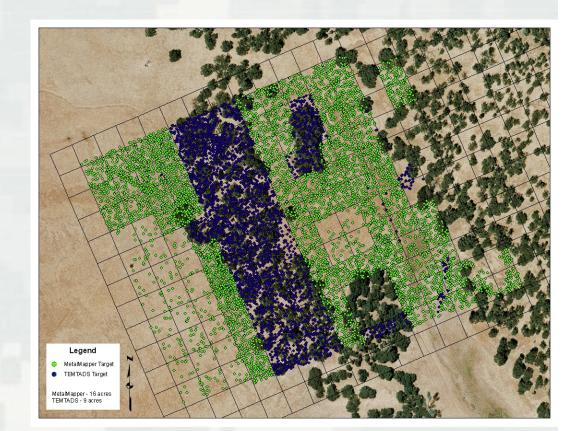
7

MetalMapper

 6,363 targets (green)

TEMTADS

 2,806 targets (blue)





BUILDING STRONG®

Dig List – Phase I Dig Target Statistics

MetalMapper TOI Total analyzed: 6,363

Total TOI: 624

- Can't Analyze: 253
- P1: 273
- P2: 16
- P3: 13
- P4: 64
- Training: 5

Size Predictions

- Large: 78
- Medium: 57
- Small: 231
- Can't reliably call: 258

TEMTADS TOI Total analyzed: 2,806

Total TOI: 415

- Can't Analyze: 97
- P1: 238
- P2: 32
- P3: 15
- P4: 32
- Training: 1

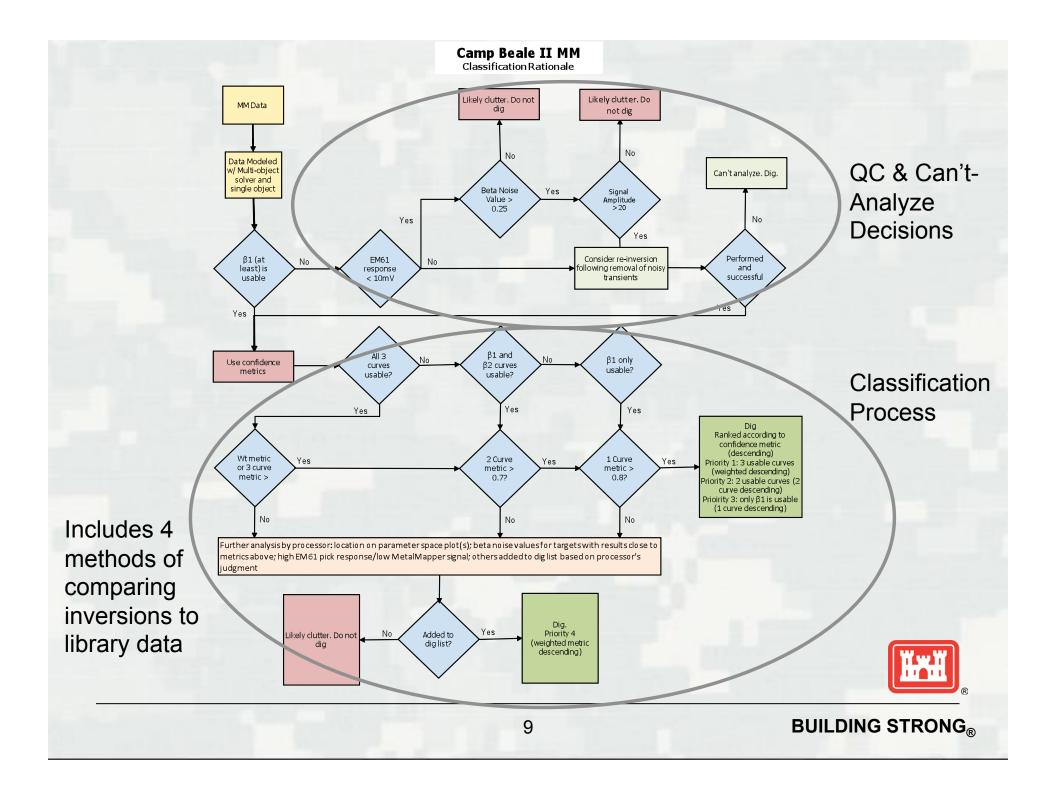
Size Predictions

- Large: 22
- Medium: 113
- Small: 182
- Can't reliably call: 98

Legend

Priority 1: 3-curve Priority 2: 2-curve Priority 3: 1-curve Priority 4: feature space Large: ~large ISO Medium: ~medium ISO Small: ~small ISO





Process Verification Memorandum

Process Verification involves:

- ► QA of collection process
- QA of inversion process
- QA of classification process

Verification digging

Done in Phase IDone in Phase IDone in Phase IDone in Phase I





QA of collection process

Performance Objective	Success Criteria	MetalMapper	TEMTADS
	Collection	on Objectives	
Correctly identify seed items in IVS strip	98% of IVS items identified correctly with confidence metric of > 0.7	Passed	Passed
Correctly position MetalMapper relative to source	100% of inverted locations within 40cm of collection point unless re-shot also outside radius	100% of inverted locations within 40cm of collection point or re-shot performed (9 reshots)	13 re-shots no collected due to time constraints. Al will be intrusively investigated (562 reshots)
Correctly position MetalMapper relative to EM61 target	100% of collection points within 73cm of EM61 target location	100% of collection points within 73cm	Not applicable. Reacquisition performed prior to TEMTADS collection
Collect background point every two hours	Backgrounds collected no less than every two hours	Passed	Passed



BUILDING STRONG®

QA of inversion process

Performance Objective	Success Criteria	MetalMapper	TEMTADS
	Pro	cessing Objectives	
Minimize number of Can't Analyze targets	Less than 15% of points indentified as Can't Analyze	< 4% identified as	< 4% identified as
		Can't Analyze	Can't Analyze
		100% of collection	100% of collection
All collection points corrected with appropriate	All collection points corrected with	points appropriately	points appropriately
background	appropriate background	corrected for	corrected for
		background*	background
Utilize UXAnalyze to perform all inversions	All data points run through multi and/or single solver	Pass- 137 TOI added	
		based on single	Pass
		solver (7 seeds)	
Utilize field notes	All poor inversion results due to field conditions added to dig list	Pass (9 QA added)	Pass (4 QA added)
Correct estimation of target	X, Y < 30 cm (1s)	X, Y 1σ = 7.0 cm	X, Y 1σ = 12.4 cm
ocation	Z < 15 cm (1s)	Z $1\sigma = 13.6$ cm	Z 1 σ = 10.0 cm

12

BUILDING STRONG®

QA of classification process

Performance Objective	Success Criteria	MetalMapper	TEMTADS				
Classification Objectives							
Develop appropriate library	Site/Instrument specific library is developed with appropriate TOI	Pass	Pass				
Perform Feature Space analysis	Identify clusters or anomalies based on feature space relationships	Pass- 33 TOI added	Pass- 23 TOI added				
Maximize correct classification of targets of interest	98% of TOI classified correctly	100% of seeds classified correctly	100% of seeds classified correctly				
Maximize correct classification of non-TOI	60% of non-TOI left in ground	> 92% of non-TOI left in ground (based only on seeds)	> 87% of non-TOI left in ground (based only on seeds)				
Correctly identify type of TOI	75% of TOI identified correctly	93% of TOI Type identified correctly (based only on seeds)	95% of TOI identified correctly (based only on seeds)				
Correctly identify type of non-TOI	50% of non-TOI identified correctly	Pending dig results	Pending dig results				
Correctly classify QC small ISO seeds	100% of QC seeds are classified as TOI	100% of QC seeds on TOI list (48 seeds)	100% of QC seeds on TOI list (24 seeds)				

BUILDING STRONG®

R

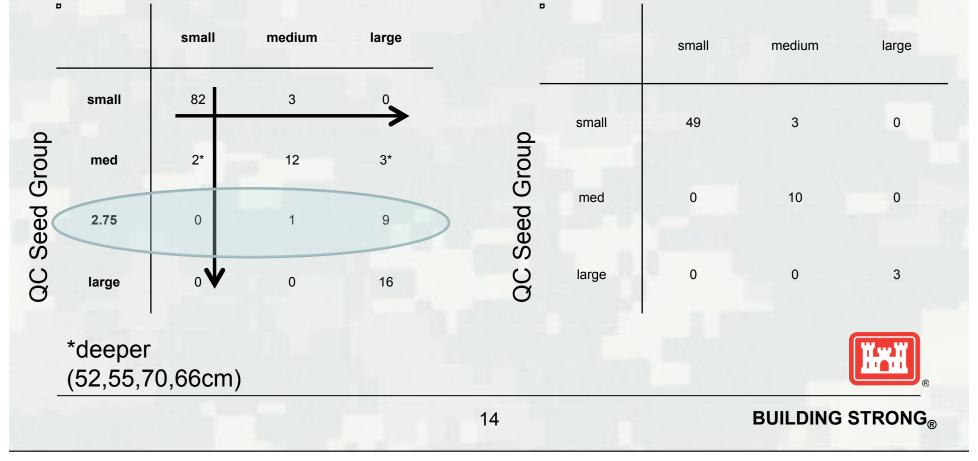
QA of classification process A Look At The Seeds

MetalMapper

TEMTADS

Predicted Item Group

Predicted Item Group



Process Verification Memorandum

Process Verification involves:

QA of collection process
 QA of inversion process
 QA of classification process
 Verification digging

Done in Phase IDone in Phase IDone in Phase IDone in Phase I

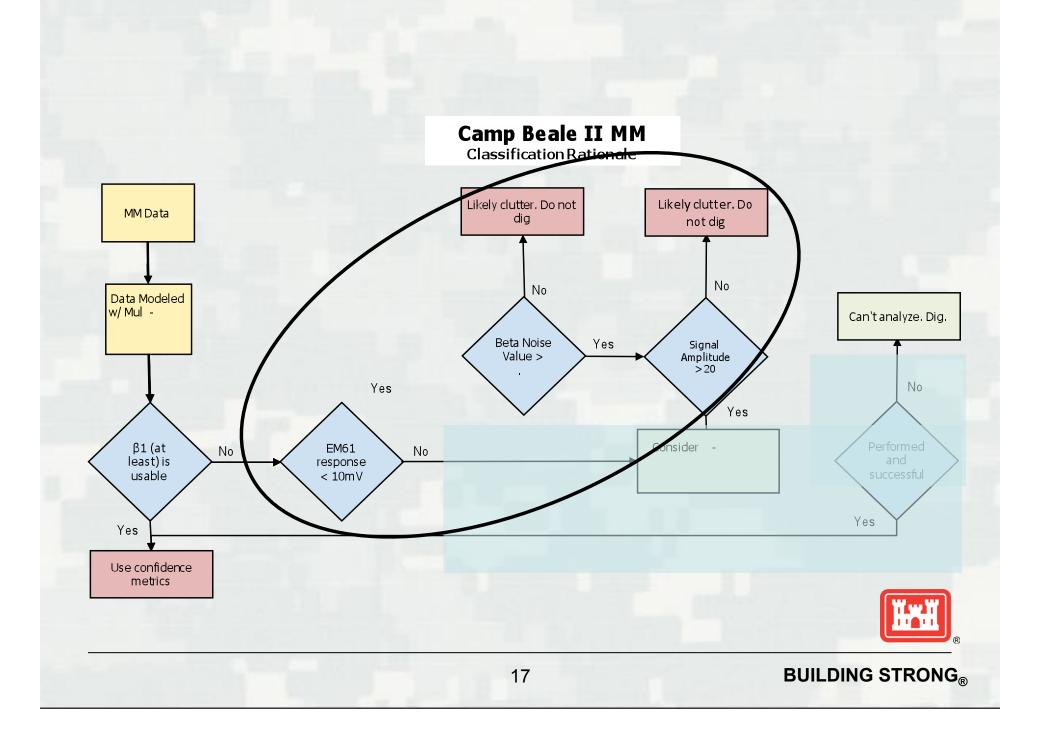


Verification digging

Decision Boundary Verification

- The following components of the Non-TOI classification logic will be tested:
 - Non-TOI predicted deep from lower signal inversions → Did we maybe miss something deep?
 - ► Non-TOI near the can't analyze decision points → Did we miss something shallow?
 - Non-TOI near the Library Match decision boundaries → Did we miss something close to a library match?





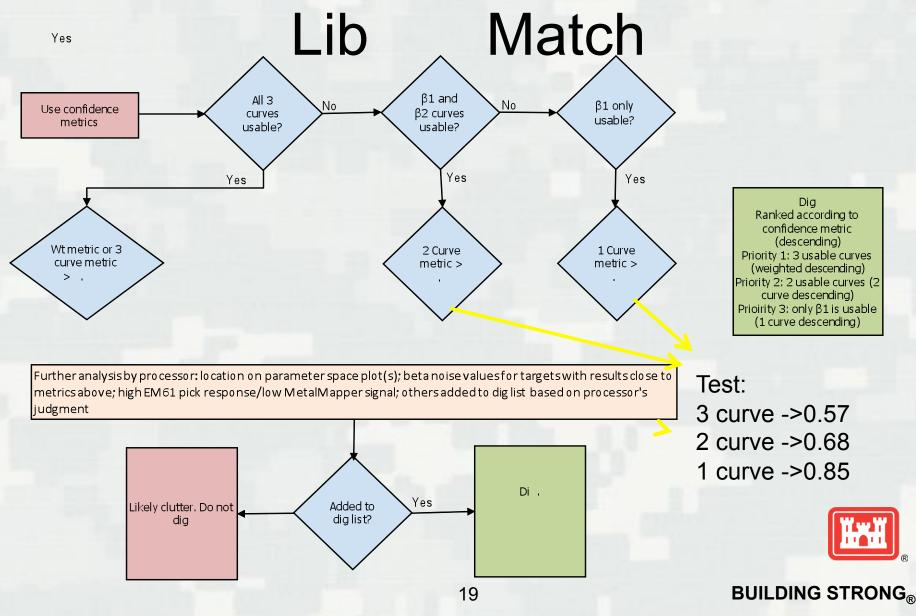
Verification digging

Decision Boundary Verification

- The following components of the Non-TOI classification logic will be tested:
 - Non-TOI predicted deep from lower signal inversions → Did we maybe miss something deep?
 - ► Non-TOI near the can't analyze decision points → Did we miss something shallow?
 - Non-TOI near the Library Match decision boundaries → Did we miss something close to a library match?



Next most likely TOI based on



Preliminary Summary of Proposed Verification Digs

- Total MetalMapper Non-TOI digs: Somewhere around 300
- Total TEMTADS Non-TOI digs: Somewhere around 250
- Will use these anomalies plus all TOI digs to test Inversion Process Verification:
 - Lateral deltas metric: ±0.3m
 - Depth deltas metric: ±0.15m
 - Predicted Shape metric: 75% correct calls
 - Predicted Size: 75% correct calls



Beale 2 Pilot Study

COST STATISTICS

(all include estimated 25% project management costs @ USACE)

MetalMapper: <u>\$562K</u>

- Detection survey: \$75K
- MetalMapper acquisition and analysis: \$314K
- Dig 624 TOI + 300 Non-TOI @\$150/dig: \$173K
- If all 6,363 excavated @ \$100/dig: <u>\$870K</u> = ~54% cost increase

TEMTADS: <u>\$358K</u>

- Detection survey: \$75K
- TEMTADS acquisition and analysis: \$175K
- Dig 550 TOI and 250 Non-TOI @\$150/dig:\$150K
- If all 2,934 excavated @ \$100/dig: <u>\$442K</u> = ~23% cost increase



Beale 2 Pilot Study

Lesson Being Learned

What if we paid for better detection survey (50cm line spacing rather than 75cm line spacing)?

Detection survey = 33% more work

- 205 flags per acre @ 5.2mV = 3,800 flags on 18 acres
- instead of <u>341 flags/acre @ 4.5mV</u> threshold in this study

You also get improved efficiency

- less time to hunting for source: at least 15% less time on target
- Number of re-shots goes way down: 8%→3% (from ESTCP demo)

22

Number of TOI = unchanged

~10% make it on the dig list = ~380

Number of Non-TOI for Verification= Goes Down

~5% make it on the verification dig list = ~170



Beale 2 Pilot Study Lesson Being Learned

What if we paid for better detection survey (50cm line spacing rather than 75cm line spacing)?

Advanced Classification: \$355K

- Detection survey (33% more work): \$100K
- MetalMapper Acquisition and analysis: \$152K
- Recover 380 TOI + 170 Non-TOI @ \$150/dig: \$103K
- ~37% decrease in overall project cost (from slide #21)



Special Thanks

SERDP/ESTCP

 Anne Andrews and Herb Nelson

 DTSC

 Ed Walker, Roman Racca, Steve Sterling

 USACE

 Andrew Schwartz and James Austreng



Stay Tuned...anticipate publishing Pilot Study Report in early FY14





BUILDING STRONG®