# LESSONS LEARNED FROM MINING-INFLUENCED WATERS STUDIES AT THE NEW MEXICO BUREAU OF GEOLOGY AND MINERAL RESOURCES

Virginia T. McLemore

New Mexico Bureau of Geology and Mineral Resources

New Mexico Institute of Mining and Technology, Socorro, NM

ginger@nmbg.nmt.edu





### **ACKNOWLEDGMENTS**

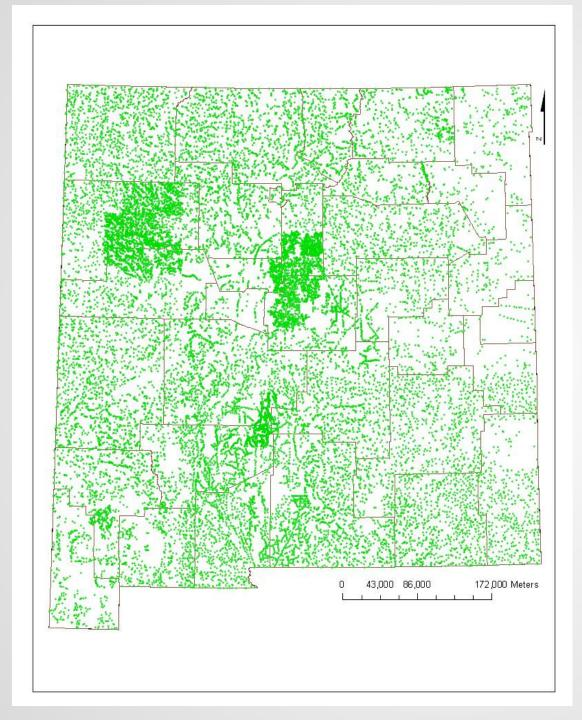
- Numerous colleagues and students have assisted with studies presented in this paper and their help is appreciated
- Funding agencies over the years USGS, BOR, EPA, ACofE, Chevron

### **OUTLINE**

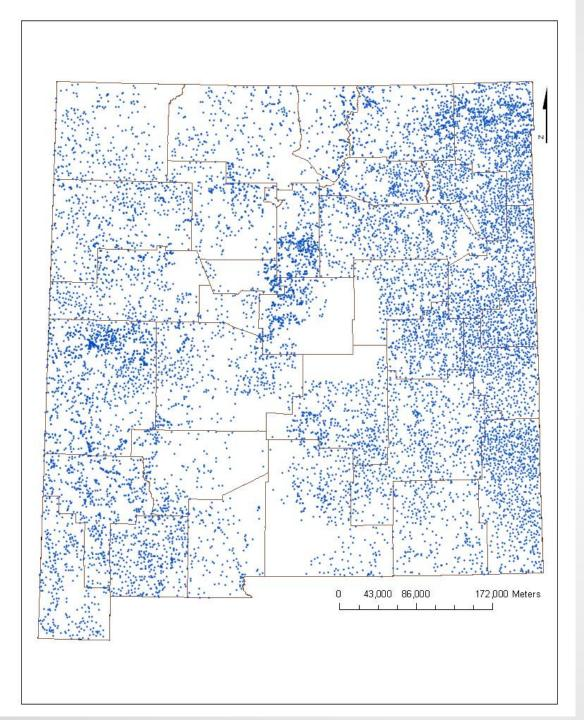
- NURE data
- Uranium in the Española Basin, Santa Fe County
- Orogrande district, Otero County
- Terrero (Pecos) mine, Willow Creek district, San Miguel County
- Questa waste rock piles, Taos County
- Lessons learned

### **NURE DATA**

- National Uranium Resource Evaluation program during the 1970s
- >27,000 stream sediments samples
- >12,000 surface and well water samples
- Provides a first order of geochemical background conditions in New Mexico
- Part of the USGS National Geochemical Database http://mrdata.usgs.gov/geochem/doc/home.htm



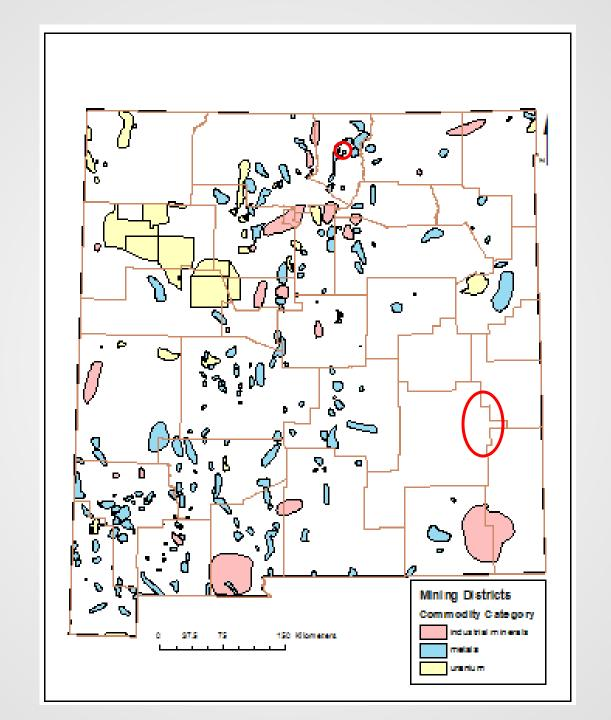
Distribution of NURE stream-sediment samples in New Mexico

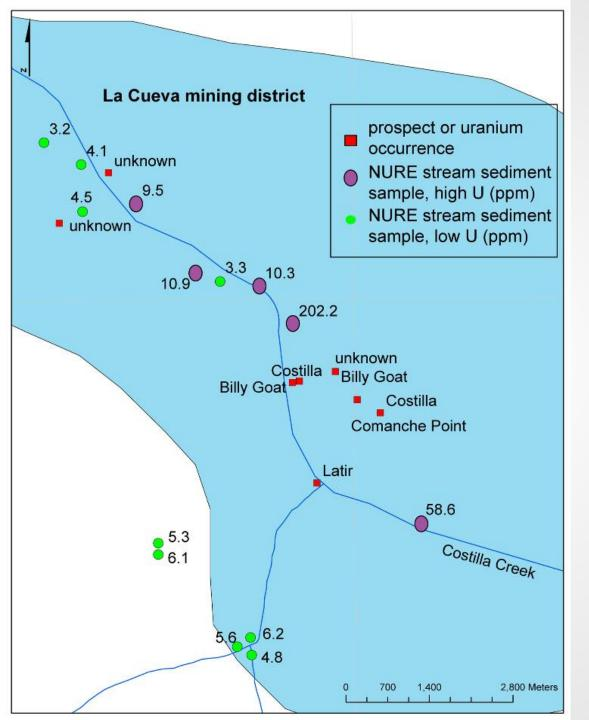


### Distribution of NURE water samples in New Mexico

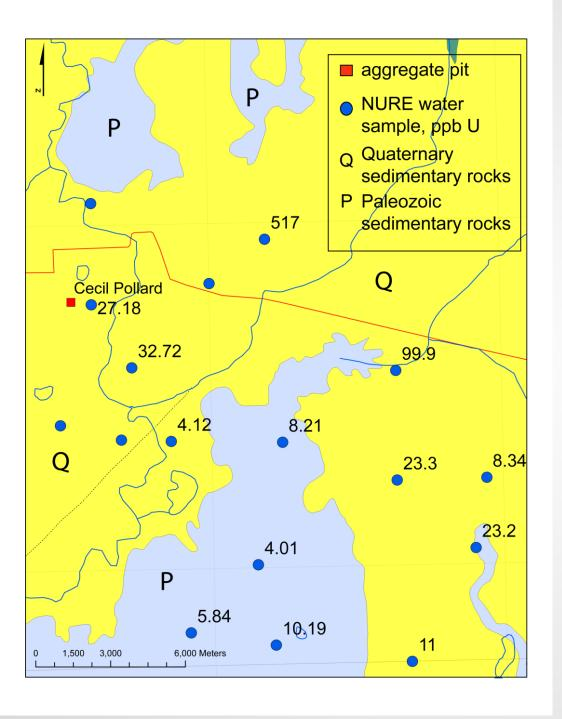
#### ISSUES AND CONCERNS ENCOUNTERED WITH THE NURE DATA

- Different laboratories
- Normality of the data
- Below detection values
- Identification of geochemical anomalies and background
- Scale of the survey
- Geochemical anomaly maps





Uranium in stream-sediment samples in the La Cueva mining district, Taos County



Uranium in water samples in eastern New Mexico, possibly from the Ogallala Formation

### Conclusions—NURE Data

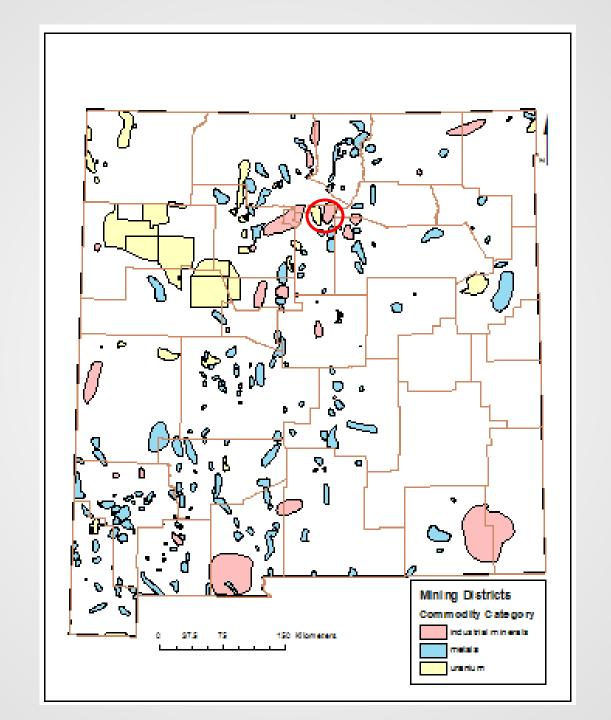
- Incorporation of various data sets into ArcMap has resulted in identification of several areas with anonymously high U concentrations
- Only a few areas examined thus far in NM at the scale of the NURE data are a result of solely contamination from mining and other anthropogenic inputs
- Most areas are a result of natural processes related to local rock chemistry, weathering, or formation of mineral deposits

### Uranium in the Española Basin, Santa Fe County

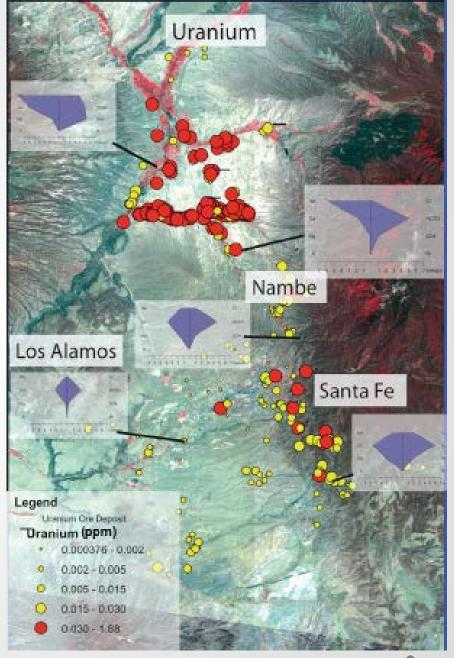
#### **Drinking-Water Treatment**

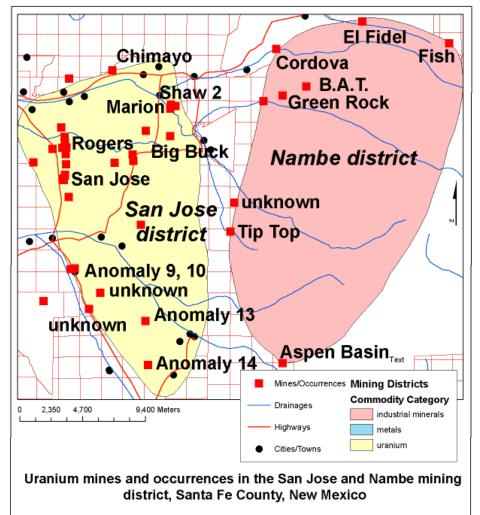


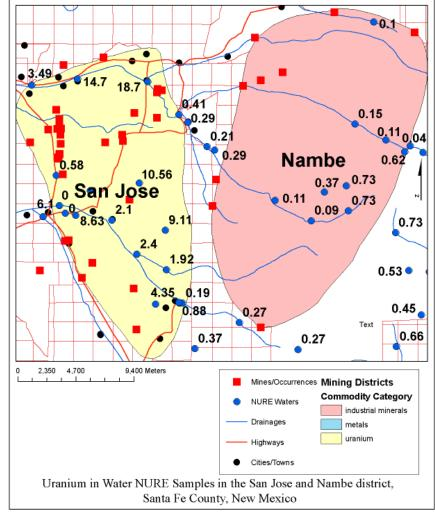




- Sampling by the New Mexico Environment Department and Los Alamos National Laboratory have shown elevated concentrations of uranium in drinking water in the Española Basin
- Many samples have concentrations of dissolved uranium that exceed 100 µg/L and some as much as 1,820 µg/L within the Española Basin








Uranium prospects (red), mining districts (yellow, pink), water samples (blue) in the San Jose and eastern Nambe mining districts, Santa Fe County

# olcanic ash beds in the Tesuque Formation.

## Volcanic ash beds in the Tesuque Forma

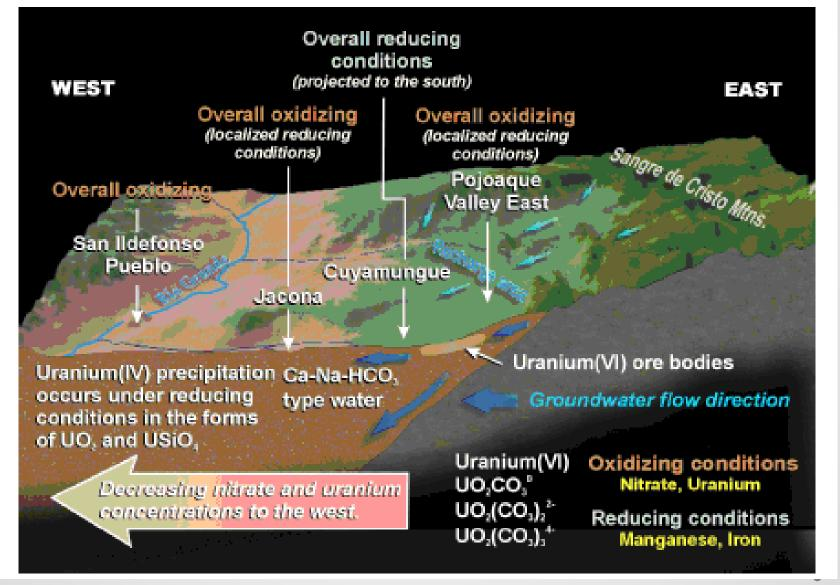
Reworked ash beds

#### SOURCE OF URANIUM





#### Hydrochemical Conceptual Model for Part of the Española Basin, New Mexico

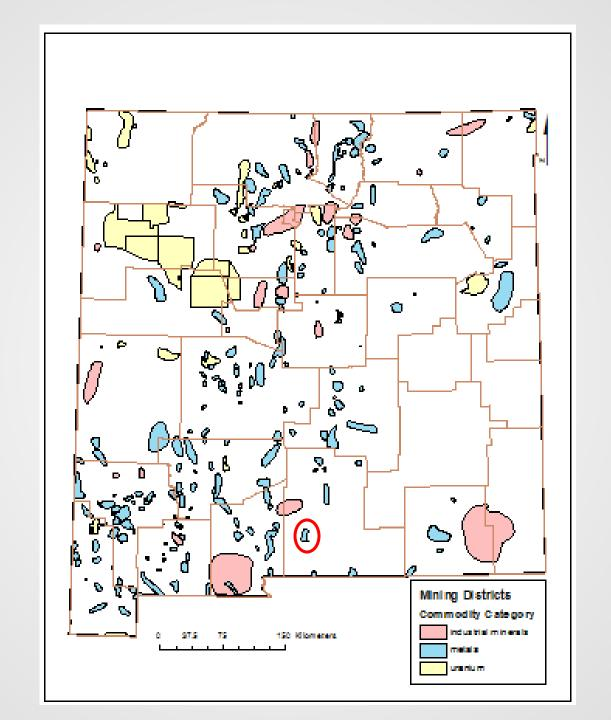


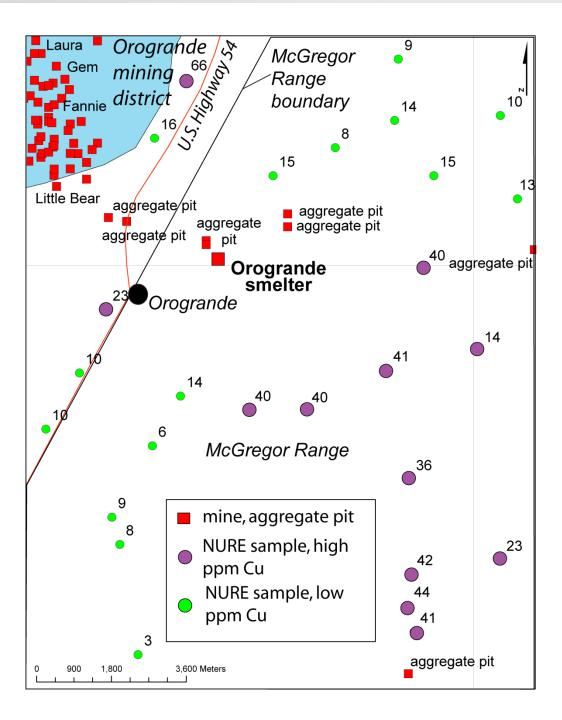
### Conclusions—U in Española Basin

- Uranium from
  - o Proterozoic granite, pegmatites, and veins
  - Tesuque Formation sandstone U deposits
  - Rhyolitic ash beds found interbedded within the Tesuque Formation
- Mineralization that is not of economic grade can be of great concern for contaminating water supply wells

### Orogrande district, Otero County





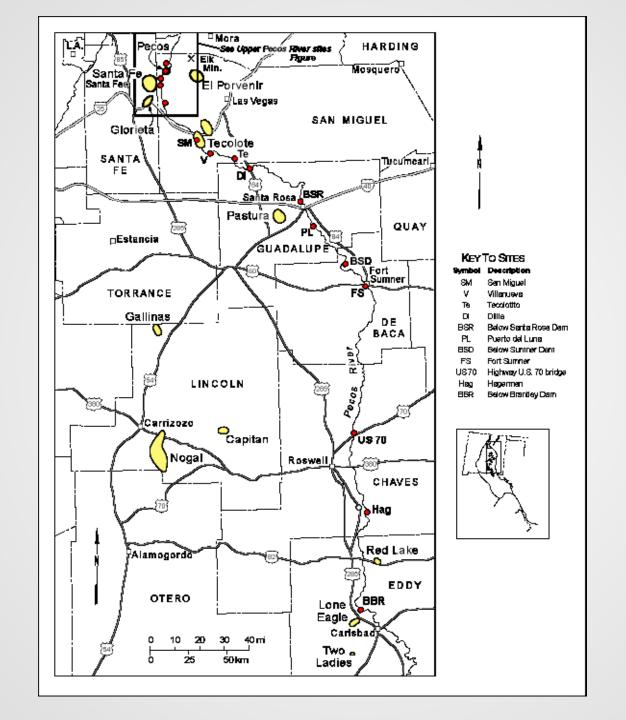


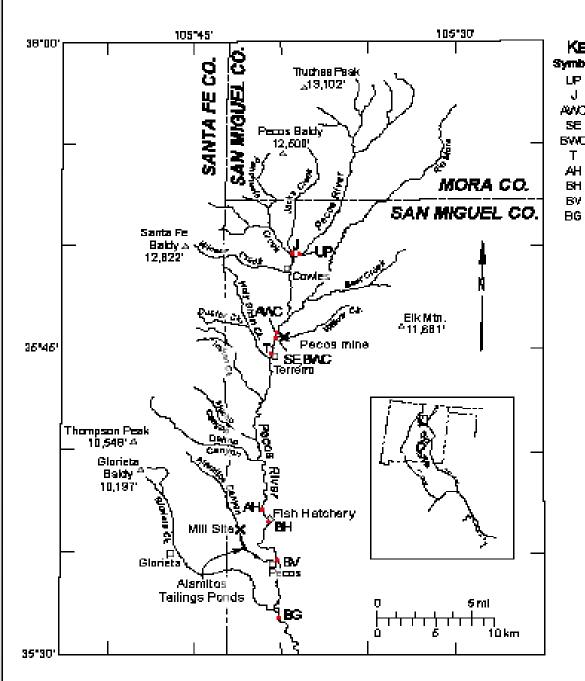
Copper in streamsediment samples in the Orogrande area, Otero County. Note the samples (in purple) high in copper south and east of the Orogrande smelter (section 14, T22S, R8E) that is likely due to contamination from the smelter

### Terrero (Pecos) mine, Willow Creek district, San Miguel County

### Terrero (Pecos) mine

- Volcanogenic massive-sulfide deposit containing Pb, Zn, Cu, Ag, and Au as sulfide minerals with pyrite
- Mined on and off for 42 years beginning in 1902
- Generated ~70,000 m3 of waste rock, which was a source of acidic drainage
- The ore was shipped 18 km SW by aerial tram to the Alamitos Canyon mill where the mill tailings were deposited along Alamitos Canyon
- Point sources of contamination for Pb, Zn, Cu, Se, Cd, and Cr
- Reclamation began in the early 1990s until about 2003
- 9 yr study (1992-2000) of geochemistry of stream sediments and water along the Pecos River






#### KEYTO SITES

NET	luolis
Symbol	Description
ᇣ	Upper Pecos
J	Jadks Creek
AWC	Peccs above Willow Creek
SE	Seep below mine
BWC	Paces below Willow Creak
T	Peccs at Terreiro
AH	Peccs above the hatchery
BH	Peccs below the hatchery
BV	Paces below Pecos village

Below Glorieta Creek



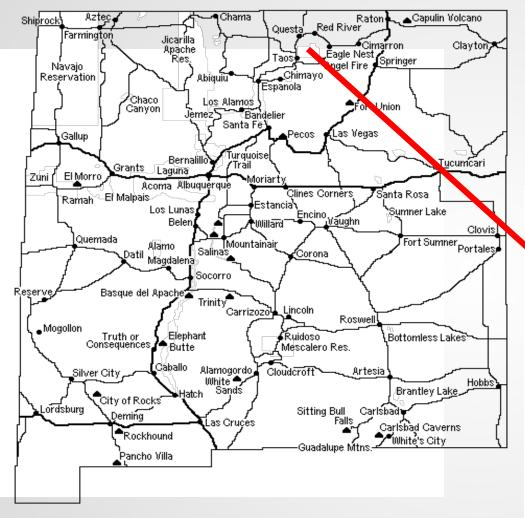
Pecos River area—stream sediments draining a VMS deposit



### Conclusions—Terrero mine

- Cu, Pb, Zn, and other metals were eroded and leached from the Terrero mine waste pile and the tailings
- Overall metal concentrations dramatically decrease in stream sediments below Pecos Village, mostly due to dilution of sediment derived from the red bed sedimentary units
- Decrease in concentrations with time since reclamation began, especially in the immediate vicinity of the Pecos mine
  - o Cu levels from 310 to 92 ppm
  - o Cd from 17 to 4.7 ppm
  - Pb from 300 to 160 ppm
  - o Zn from 3100 to 2080 ppm

### Questa weathering study, Taos County



### Questa mine is located 5 miles east of the town of Questa in Taos County in north central New Mexico.

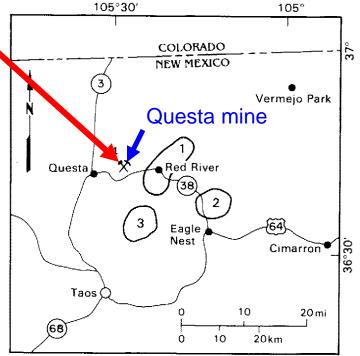




FIGURE 1. Location map of the Red River mining district. 1 = Red River district; 2 = Elizabethtown-Baldy district; 3 = Twining district; 4 = Molycorp Questa mine.

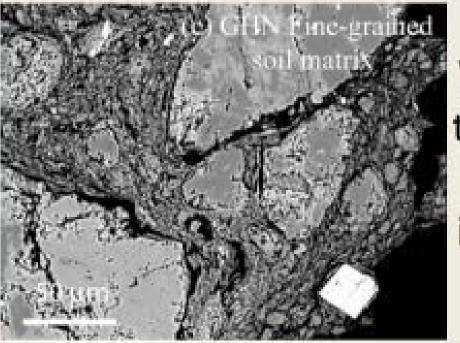
During the period of open-pit mining (1969-1982), approximately 317.5 million metric tons of overburden rock was removed and deposited onto mountain slopes and into tributary valleys, forming 9 rock piles surrounding the Questa open pit.

Since the rock piles were emplaced, a number of shallow-seated failures, or slumps, have occurred at Questa, and a previous foundation failure occurred at Goathill North. (GHN) rock pile that resulted in sliding of the rock pile. This slide was halted by unloading and buttressing of the rock pile, and GHN is now stable.










Weathering—In rock piles, the fine-grained soil matrix is weathered, while interiors of rock fragments are not



These are typical weathering textures.

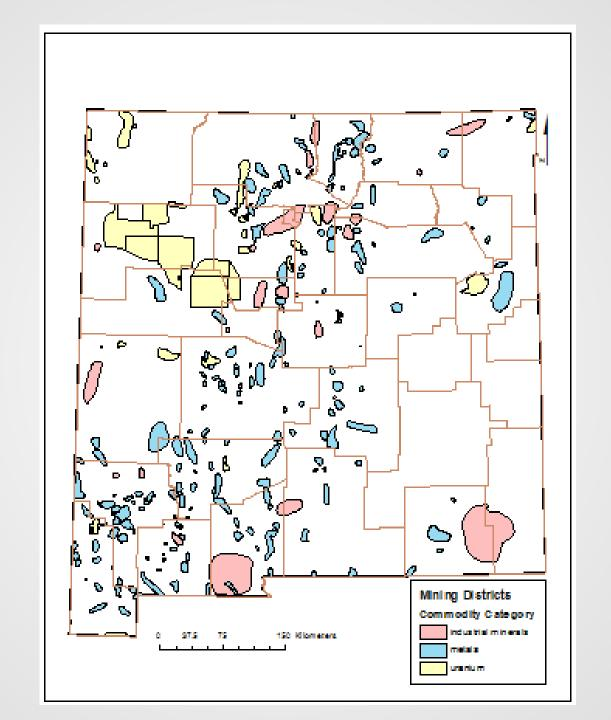
Note the lack of weathering of the rock fragments.

### Conclusions—Questa

- Predominant weathering reactions in the GHN rock pile are oxidation of pyrite, dissolution of carbonate, and formation of sulfate minerals (gypsum, jarosite, and soluble, efflorescent salts)
- Clays are predominantly from the pre-mining hydrothermal alteration, not the result of chemical precipitation in the rock piles under low pH during weathering over the last 25-40 years

### Other data

- Geochemical analyses of mineral deposits throughout New Mexico
- Geochemical analyses of mine dumps in Sierra and Otero Counties



### LESSONS LEARNED

- NURE data provides a first order of geochemical background conditions in NM, especially for U
- Some areas in NM have elevated U in water, which is a result of natural processes not mining
- Some areas in NM have elevated metals in stream sediments or soils, but not in water that are possibly a result of mining
- Weathering in most mine waste rock piles involve the oxidation of pyrite, dissolution of carbonate, and formation of sulfate minerals, but little if any clay minerals are forming as a result of weathering; instead the clays are from pre-mining altered rocks

### LESSONS LEARNED

- Differences in chemistry of MIW within the various mining districts in NM are due to differences in geology, type of mineral deposits, and alteration of adjacent rocks, including weathering
- Each area is site-specific and must be examined in detail and over a period of time to determine the cause of the adverse MIW

### LESSONS LEARNED

- However, as more people are building houses in and near mining districts, even natural geochemical anomalies could become a health problem and may have to be addressed in some manner
- More detailed sampling is required in these areas
- Additional analysis and evaluation of these data sets is on-going

### More Information

- http://geoinfo.nmt.edu/staff/mclemore/projects/h ome.html
- http://geoinfo.nmt.edu/
- https://nmgs.nmt.edu/publications/guidebooks/h ome.cfm?ListBy=Number
- ginger@nmbg.nmt.edu