



Before and after photos of a brownfield property along the Detroit River in Wyandotte, Michigan

Application of Field-Based Characterization Tools in the Waterfront Voluntary Setting

Prepared by Brian Pietruszewski

National Network for Environmental Management Studies Fellow

Compiled May - July 1999

Prepared for U.S. Environmental Protection Agency Office of Solid Waste and Emergency Response Technology Innovation Office Washington, DC http://clu-in.org

Application of Field-Based Characterization Tools in the Waterfront Voluntary Setting

Prepared for

U.S. EPA Technology Innovation Office under a National Network of Environmental Management Studies Fellowship

by

Brian Pietruszewski

Compiled May - July 1999

Notice

A National Network for Environmental Management Studies grantee under a fellowship prepared this document for the U.S. Environmental Protection Agency. This report was not subject to EPA peer review or technical review. The U.S. EPA makes no warranties, expressed or implied, including without limitation, warranty for completeness, accuracy, or usefulness of the information, warranties as to the merchantability, or fitness for a particular purpose. Moreover, the listing of any technology, corporation, company, person, or facility in this report does not constitute endorsement, approval, or recommendation by the U.S. EPA.

About the National Network for Environmental Management Studies (NNEMS)

NNEMS is a comprehensive fellowship program managed by the Environmental Education Division of EPA. The purpose of the NNEMS Program is to provide students with practical research opportunities and experiences.

NNEMS fellows receive a stipend determined by the student's level of education and the duration of the research project. Fellowships are offered to undergraduate and graduate students. Students must meet certain eligibility criteria.

Acknowledgments

Many thanks to those contacts who provided information from agencies and organizations around the nation. I would particularly like to thank my project officer, Mr. Carlos Pachon, as well as Mr. Dan Powell, Mr. Kelly Madalinski, and Mr. Jeff Heimerman, all from the EPA's Technology Innovation Office in Arlington, VA. Particularly helpful and persistent professional staff included Ms. Monica Smith of EPA Region 6, Ms. Susan Sandells of Michigan DEQ, Mr. Kent Kitchingman of EPA Region 9, Mr. Tom Mix of EPA Region 9, the EPA Region 5 Brownfields team, Ms. Barbara Dick of EPA Region 4, and Ms. Debi Morey of EPA Region 7.

Obtaining electronic copies of this report

This report was designed to be viewed electronically due to its extensive use of hyperlinks. A complete electronic copy of this report is available from the Hazardous Waste Clean-Up Information Internet site (http://clu-in.org), sponsored by EPA's Technology Innovation Office.

Table of Contents

	d Goals of This Report	
1 logicssion an		,1
1. Introduction	n to the Voluntary Market	2
1.1 Im	portant definitions	2
1.2 Ba	ackground	2
1.3 Ov	verall market size of the waterfront voluntary sphere	
1.4 M	arket fragmentation by contaminant	4
	hy use field-based tools for waterfront and other voluntary sites?	
	eneral obstacles to field-based characterization technologies under curr	
pro	ograms	5
2		(
Ų	Aqueous Sediment	
	entifying contamination and the decision to characterize	
	1a Driving mechanisms for assessment	
	dditional funding mechanisms to drive sediment assessment	
	2a Navigation projects and the beneficial reuse of sediment	
	2b Loans and grants	
	ost-characterization risk assessment for sediment	
	otential impact of prospective EPA Contaminated Sediment Standards	
	sessment nerging field screening and sampling technology for CS	
Voluntary S 3.1 M 3.1 3.2 De 3.3 Ba 3.4 Re 3.5 Ca 3.6 Fu 3.0	plication of Innovative Characterization Technology at Waterfront Sites ethods of data collection 1a National Brownfields Assessment Pilot (Federal Pilot) properties 1b State voluntary cleanup and brownfields programs 1c General exceptions and advisories for data collection ecision making in the characterization tool selection process aseline assumptions esults ases 6a Cost/benefit analysis needs 6b Additional research needs	15 16 17 17 17 18 19 25 25
4. Conclusion	S	26
Other Reference	ces and Recommended Reading	27
Appendix A Appendix B	Data Matrix, Contact List, and data tables for 115 sites on the followit topics: Oversight, Progress, Field Tool Application, Contaminants, Remediation, Sediment Assessment, and proximity to NPL	A1

Acronyms

ASTSWMO - Association of State and Territorial and Solid Waste Management Officials CADF - Confined Aquatic Disposal Facility CDF - Confined Disposal Facility CERCLA - Comprehensive Environmental Restoration, Compensation, and Liability Act CFR - Code of Federal Regulations CMI - Clean Michigan Initiative CS - Contaminated Sediment CWA - Clean Water Act CWSRF - Clean Water State Revolving Fund CZMA - Coastal Zone Management Act DEQ - Department of Environmental Quality DEP - Department of Environmental Protection DOI - Department of Interior EDA - Economic Development Authority **EIS - Environmental Impact Statement** ESA - Endangered Species Act FRTR - Federal Remediation Technologies Roundtable GIS - Geographic Information System MPRSA - Marine Protection, Research, and Sanctuaries Act NAS - National Academy of Science NFA - No Further Action letter NOAA - National Oceanographic and Atmospheric Administration NRC - National Research Council NRMRL - National Risk Management Research Laboratory (ORD) NSI - National Sediment Inventory ORD - Office of Research and Development (EPA) OSWER - Office of Solid Waste and Emergency Response (EPA) OSPS - Outreach and Special Projects Staff (EPA) PRP - Potentially Responsible Party RCRA - Resource Conservation and Recovery Act RHA - Rivers and Harbors Act RLF - Revolving Loan Fund SITE - Superfund Innovative Technology Evaluation SVE - Soil Vapor Extraction TIO - Technology Innovation Office (OSWER) TOSCA - Toxic Substances Control Act USACE - U.S. Army Corps of Engineers UST - Underground Storage Tank VCP - Voluntary Cleanup Program (state) WES - Waterways Engineering Station of USACE WRDA 96 - Water Resources Development Act of 1996 XRF - X-ray Fluorescence

For additional definitions and acronyms, please refer to glossaries located in recommended reading documents at the end of this report

Abstract

Voluntary action to redevelop potentially contaminated property operates under vastly different market constraints than mandated corrective action programs. Pressures exist that impact the time scale, cost/benefit ratio, priorities, and resources that allow the action to transpire. Nonmarket pressures, usually in the form of regulation, also affect decisions over the course of redevelopment. Together, these forces also determine the technologies and methods used to characterize the property, as well as the media sampled.

The waterfront voluntary setting provides added value to property owners, potentially providing a greater incentive to sink costs and invest in field portable technologies to characterize contaminated sites. Previous case studies¹ have shown that such tools are not only faster, but more cost effective in the long run, despite a high initial sticker price. However, while the information barrier concerning field-based soil assessment technologies continues to decline, and their application increases, assessment of common property resources, particularly aquatic sediment, remains infrequent without a clear cost recovery mechanism. This report will investigate the reasons behind that and detail the current level of field-based characterization tool application at 115 waterfront brownfield and Voluntary Cleanup Program (VCP) sites.

Progression and Goals of This Report

This paper began as an investigation into innovative remediation technology application in the federal Brownfields program. The rationale involved attempting to collect data for waterfront Brownfields similar to that contained in the Annual Status Report <http://www.cluin.org/products/asr/> for Superfund and other documented sites.

It was known at the start of the research period that consistent documentation did not exist for Brownfields. However, after about two weeks of investigation, it became clear that few waterfront Brownfields sites had reached the remediation phase. Properties targeted under federal pilots comprised only seven of the 25 completed remediations noted here; nearly all of the other properties remained in various phases of characterization, and the attention of the project shifted to application of field portable assessment tools. Additionally, the data pool expanded to include the wider waterfront characterization market in both federal and state brownfield sites, as well as state VCP properties. Very little separates these categories in terms of characterization needs, as long as the setting remains constant for research control purposes.

Then, as now, evidence of aqueous sediment work was highly desired to test if, when, and how area-wide assessment issues were handled around waterfront property. Such evidence could suggest a market for field-based sediment characterization tools, if and when they become available. Due to cost recovery concerns, most of the voluntary work done on these completed sites involved only landward soil removal within a property boundary. This paper presents several lines of evidence to explain why that has been the case, and also explores mechanisms that allowed stakeholders to overcome such concerns and characterize area-wide problems like contaminated sediment (CS).

Lastly, the data set for this paper does not encompass all waterfront brownfield and voluntary cleanup sites nationwide, though with the advent of online databases, that goal appears at least possible for some states. Due to the brief 12-week supported research period, the goal was to gather as many sites as possible, regardless of geographic location. Therefore, the dataset is not recommended for making comparisons between varying state regulatory environments—however, it does adequately capture nearly all known activity on waterfront properties targeted through the federal Brownfields Initiative. Discussion of further research needs follows at the end of this report.

1. Introduction to the Voluntary Market

1.1 Important definitions

Brownfield (also, federal Brownfield): when capitalized, refers to property that a municipality, state, or other local government has identified for attention under an EPA Brownfield Economic Redevelopment Initiative pilot.

brownfield: any abandoned, idled, or underused industrial and commercial facilities where expansion or redevelopment is complicated by real or perceived environmental contamination.

waterfront property: a parcel of land adjacent to any body of water, including streams, bayous, rivers, lakes, bays, estuaries, harbors, ports, and oceans.

innovative technology: alternative technology with limited full-scale application and a resulting lack of data on cost and performance. Many such technologies have been used for several years; however, information on site-specific cost, multimedia applicability, and performance under different regulatory constraints remains elusive.

media: the physical setting of the characterization process; any one of the following: soils, groundwater, aquatic sediments, air, surface water, etc.

contaminated sediment: aquatic sediment in a natural waterbody (non-industrial containment setting) that contains chemical concentrations posing a known or suspected threat to the environment or human health.

Terms used interchangeably: *field tool, field analysis* or screening tool, *field-portable tool*

firm: contractor or engineering company performing the characterization work. They obtain site characterization tools from vendors.

vendor: developer or supplier of site characterization equipment on the open market.

Sources: EPA—OSPS, EPA—TIO, NAS—NRC, and author.

1.2 Background

For most cities, waterfront property along rivers, lakes, bays, estuaries, ports and harbors holds the highest value and highest resale potential.

As the marquee land for a city, it receives the heaviest use in all sectors (commercial, industrial, and residential), and reflects an image to outsiders and potential investors. Its setting also places it in a position to absorb large amounts of contamination, not only from heavy on-site use, but from sources higher in the watershed as well, through surface runoff, subsurface flow and aqueous transport.

The presence of brownfields along the waterfront hinders the economic health and tax base of a city, and is widely thought to attract crime and other social problems. Redevelopment of waterfront property often drives redevelopment in other areas of the city, particularly for second-tier properties located upland in nearby neighborhoods or industrial zones. For a city attempting revitalization, therefore, the waterfront is a natural place to start.

Depending on a municipality's resources and approach to redevelopment, it may place particular importance on certain priorities for initial waterfront brownfield redevelopment—namely, that it occurs rapidly and on a municipally owned property with a low likelihood of contamination. This not only accelerates the property's return to the tax base, it provides an easy example to convince lenders and property owners to redevelop second-tier sites and additional, more complicated, waterfront sites on their own. Indeed, this has been the example for countless Brownfield pilots across the nation².

The majority of municipal governments, however, lack the capacity and resources to undertake sustained site investigations and cleanups without significant state and/or federal assistance. Meanwhile, owners of contaminated property still perceive a number of legal and technical disincentives to stepping forward and sinking assessment costs that may lead to legal consequences³.

In recent years, two program categories have sought to remedy these problems. At the federal level, since 1995, the EPA's Brownfields initiative has provided pilot grants to over 300 municipal, state, or tribal governments to explore and demonstrate reuse solutions. These grants seek to create frameworks for future redevelopment at the local level, with a focus on stakeholder involvement. Coinciding with the federal policy initiative, over 44 states now have some form of voluntary cleanup program (VCP), and approximately 28 have both state brownfield and VCP programs⁴. Nearly all (95%) of these programs have been developed during the 1990s, with an intent to limit owner liability through "No Further Action" (NFA) letters, cooperative agreements, and memorandums of understanding (MOUs) between EPA Regions and state regulators⁵.

Very few brownfields pilots, however, and only a handful of state initiatives have allocated funds expressly to pay for site characterization or cleanup. Agencies at all levels currently lack funds for this purpose, even if the money remained within the public sector (for instance, a state-city transfer for a municipally owned property). Fortunately, the federal Brownfields Initiative, as well as most states, now have Revolving Loan Funds (RLFs) <http://www.epa. gov/swerosps/bf/rlflocat.htm> to lend resources for this purpose. The bill to reauthorize Superfund, S. 1285, which has languished in committee for over six years, also proposes interest-free loans of up to \$200,000 explicitly for site assessment purposes⁶. In the meantime, however, the broader emphasis remains focused

on developing frameworks so that redevelopment of potentially contaminated sites may continue after funds expire.

Barring a grant or loan to the municipality, the responsibility to pay assessment and remediation costs on a land parcel still rests with either the seller or a prospective buyer who has agreed to assume the risks. Given the needs and priorities of interested parties, cheaper, faster, more effective, and more accurate site characterization should arise as a major demand feature of all media in this market.

For many reasons, however, this only somewhat describes the present scenario for site characterization tools. Gorte (1999), for one, has accurately captured the challenges for such vendors seeking to enter the brownfields market⁷. While the issues she notes are not themselves unique to the waterfront setting—rather, they apply to the technology market on all brownfields projects—they are adequately embodied by the present situation in it.

1.3 <u>Overall market size of the waterfront</u> voluntary sphere

Before information collection began, an exercise was undertaken to estimate the number of waterfront properties falling within the scope of federal and state voluntary cleanup efforts.

Table 1. State VCP and Brownfield Programs at a Glance			
VCP	Brownfields		
 Forty-four (44) states have VCP programs (exceptions are VT, FL, KY, ND, SD, WY) The majority of these were established by statute, most funded via participant fees or reimbursement. Eligibility is generally defined by restrictions on the type of volunteer: municipalities, private industry, persons on/off the state priority/activity list, non- NPL, anyone not responsible for pollution, purchaser, owner/seller, or financial viability of site. Virtually all provide incentives, such as tax rebates, relief from state liability, relief from some federal liability under cooperative agreement, not-to-sue covenants, ability to withdraw, NFAs, and technical assistance. 	 28 States also have brownfields programs, with varying criteria, including: any site eligible for VCP, local government lands only, no parties responsible for contamination, no other state or federal action on the property, and/or must have redevelopment potential. Brownfield identification leaders - IL, DE, AR, MI, CT, and NY. Illinois also has the most cleanups underway (~439). Michigan and Delaware lead in total commitments to redevelopment. The most common brownfield incentives are tax and liability relief. 		

In 1995, EPA estimated that 79,387 non-NPL known or suspected state hazardous waste sites existed in the United States⁸. These numbers were derived primarily from state hazardous site inventories and CERCLIS < http://www.epa.gov/ superfund/sites/cursites/toc/>, the EPA database of potentially contaminated sites. Due to the fact that they are not listed under the federal NPL program, they constitute the balance of sites referred back to the states for action. Once referred back to the states, the properties remain subject to CERCLA and usually end up in socalled "state Superfund" programs, if the states have their own system of prioritization, cleanup, and reimbursement. Of those sites, EPA had information to suggest that 28,997 required further attention⁹.

A 1999 report to the EPA from Kensington Systems, Inc., revised the total 1995 non-NPL figure upward to 92,057¹⁰. It found, however, "no such vehicles to track abandoned and underutilized sites...an important part of the brownfields definition," leaving the true number of brownfields potentially much higher¹¹. In other words, Kensington found it difficult to distinguish which sites on the state Superfund rolls would receive attention through state priority, voluntary cleanup, and brownfields programs. The author sympathizes entirely, and has included the most comprehensive list of publicly accessible online databases in the "contacts" datable.

Before further estimating the waterfront voluntary market size, one should note the impact of non-NPL "state Superfund" market size on environmental technology providers. The vendors remain highly reliant on state enforcement and voluntary actions once the federal facility and Superfund (NPL) work realms are removed from consideration. Furthermore, the health and activity level of a state's mandated corrective action program often parallels and sometimes supports its activities in the voluntary sector. With only 11 State Superfunds spending more than \$10 million in 1997, the already fragmented market has had its viability extremely limited in some places¹². The most current data shows that¹³:

- Six states represent 76.4% of total state Superfund balances
- States represent 43.7% of the total amount added to funds in FY 1997.
- 11 states (including NE, which has no fund) have fund balances insufficient to cover a single cleanup.

Between EPA and the states, no known datasets group specific voluntary sites by contaminant, setting, ownership, or other criteria. For the total number of waterfront properties, we might assume a back of the envelope calculation around 5-10% of the Kensington figure. This hypothetical number has relevance both to the present field-portable technology market and to prospective common property resource (groundwater, sediment) assessors. It is clearly not, however, the limit of the universe for either service provider. Field-portable and on-site lab technology in particular emphasize widely applicable soil and groundwater characterization tools. This sublevel of analysis instead represents the ripest potential market in the voluntary sector for both groups of characterization tool developers. Therefore, this sublevel provides the same obstacles with a much larger overall market size, potentially revealing a more realistic picture of actions transpiring outside the realm of mandated corrective action and/or demonstration programs. The goal will be to assemble a representative dataset with a small fraction of this sublevel.

1.4 Market fragmentation by contaminant

For any contaminated site, the possible assessment technologies depend on the possible contaminants desired for detection. The FRTR Field Sampling and Analysis Matrix (Version 1.0) <http://www.frtr.gov/site> presents most necessary information about such tools and their proper contaminant applications, though, as the name states, its emphasis rests with sampling and collection, rather than longer-term detection and monitoring. While many tools can serve a variety of purposes including detection, screening, and monitoring, the obstacles to designing a multi-*contaminant* assessment tool are many. This causes the characterization technology market to become fragmented by the diverse, contaminant-specific nature of sites. Additionally, sites with multiple contaminants may require several completely different detection tools. Even conventional "non-detect" soil samples, once tested, usually cannot undergo further analysis, because initial testing chemically alters them. Before the advent of field-based technologies, this last fact often necessitated multiple rounds of site sampling.

1.5 <u>Why use field-based tools for</u> waterfront and other voluntary sites?

Field-based tools provide advantages in cost effectiveness and speed, and can screen samples to provide better definition of contaminated areas. Some newer on-site analysis tools can provide results on par or even more accurate than those in labs, depending on the contaminant, its sample handling requirements, and its propensity to degrade or volatilize. For waterfront properties, due to the variety of media that should be tested, screening and onsite analysis tools can provide dramatic savings and eliminate the need to hire multiple contractors for multiple rounds of sampling. The sizable turnaround value of a clean property may offset the high sticker price of using fieldportable tools-a key reason for choosing this setting over others for research. Most importantly, the waterfront voluntary setting may provide the only opportunity for further assessment of common resources—specifically aquatic sediment-in the near future.

1.6 <u>General obstacles to field-based</u> <u>characterization technologies under</u> <u>current programs</u>

Many reports have dealt with the following points as "the barriers to brownfield redevelopment," and Gorte has addressed most regarding their impact on innovative technologies. Without reinventing them, it seemed necessary to mention them here before proceeding further, including elements unique to the waterfront voluntary setting where appropriate.

- **Funding sources**—Funding questions with waterfront brownfields and VCP sites are not as easy to answer, despite the sizable turnaround value of a clean property. In communities where federal pilots have been in place for some time, some property owners and municipalities have waited for government or RLF support before proceeding further with redevelopment, even though they may have taken previous voluntary action. Without such support, funding sources for what is by nature a voluntary cleanup process remain solely in the private sector. Currently, many perceive that the greenfields setting still provides a more secure investment and a more rapid turnaround for private capital.
- **Time scale**—Lenders and investors demand rapid turnaround and have little tolerance for cost overruns due to uncertainties or incorrect application of technology.
- Cost—The limited amount of innovative technology application in all media has limited cash flow for vendors, causing "sticker" prices to remain higher than the non-innovative remedies. This affects inhouse research and development and the availability of characterization and remediation technology overall. Cost/benefit and performance information, where innovative technologies—especially for characterization—tend to perform better relative to conventional methods, is now more readily available, though regulatory acceptance lags dramatically.
- Questions on effectiveness—Most importantly, state and local officials have regularly refused to approve characterization and cleanup plans with "unproven" technology, instead insisting on a sampling standard far in excess of that required by a risk-based approach. Lenders and investors, as well as contractors and engineering firms, also tend to frown upon any method that has not seen significant full-scale application. This effectively closes the market for

hundreds of thousands of brownfields sites to technology vendors.

• **Field problems**—Using technology correctly remains a problem in some field cases. Firms must train personnel to use the tools properly, but more importantly, someone with a chemistry background should review the sampling/screening/ analysis plan to denote the best way to achieve data quality objectives with the new technology.

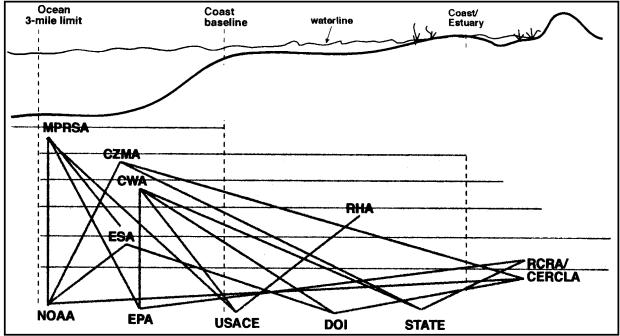
The above problems leave a limited number of providers. In the latter case, a company may lose incentives to develop new technology if that sector is not making a profit, forcing many firms to look overseas—particularly to Europe—where fewer regulatory issues provide greater comfort. Several analysts have set an informal timeline of five years for American firms to enter the international market, fearing that further delays will force some firms out of business¹⁴.

2. Assessing Aqueous Sediment

2.1 <u>Identifying contamination and the</u> <u>decision to characterize</u>

The diagram illustrates that responsibility for sediment issues in the marine waterfront voluntary setting is at best unclear. Further inland, states claim domain over inland waterways such as rivers and lakes, but the agency and statutory web (CWA, ESA, RCRA/CERCLA, RHA; NOAA, EPA, USACE, DOI, States) remains just as complex. Theoretically, phase I investigation results should provide the impetus for a sediment investigation during the succeeding assessment phases. However, constraints surrounding the voluntary and brownfield process often lead to minimal (surface grab), if any, sediment investigation—rather than a more preferable area-wide approach to redevelopment and assessment. The following scenarios illustrate why sediment sampling occurs less frequently in this setting:

Figure 1. Agency and statutory responsibilities for CS along the marine waterfront See acronym list; statutes follow horizontal lines.



Source: 1997 NRC Report http://www.nap.edu/catalog/5292.html Figure 1-1 (see endnotes)

For reference, nearly all CS cleanup *on record* comes primarily from Superfund, employing conventional dredging and disposal, capping, or stabilization methods. Though a number of innovative ex-situ treatments have been accomplished using dredged material, few in situ sediment treatment methods <http://clu-in.org/products/renhold.htm> have passed beyond the demonstration stage. Soon-to-commence beneficial reuse demonstrations will attempt to enhance the viability of navigational dredging, although debates continue about dredging's overall effectiveness as a remedial action tool.

1. <u>Potential extent of problem not viewed as a</u> <u>threat to human health</u>

A phase I investigation may conclude that even if contaminated aqueous sediment exists, it would pose no risk to human health and the environment due to environmental factors like desorption over time or natural recovery (natural influx of clean sediment that serves as a cap). Additionally, the total release may be limited to a safer range if the facility did not discharge directly into the water body and if groundwater contamination appears unlikely. In these cases, the phase I work would have correctly addressed the possible CS issue and concluded that the potential risk did not justify additional testing.

2. Problem not proximate to an area where human health might experience an impact This rationale, though similar to the first, differs in that the phase I assessment will only address CS if some part of the contamination may impact a municipal good, such as a beach, water supply well/intake, or game fish. In some states, namely Michigan, state assessment and characterization funds are explicitly provided according to these priorities. The state's environmental bond fund, the Clean Michigan Initiative http://www.migov. state.mi.us/issues/CleanMI.pdf>, has carried out several projects according to these criteria¹⁵. However, little incentive remains to address CS in phase I, if funding to test it in phase II depends on a factor not present—a factor that, even if present, would likely result in an institutional control (i.e., fish advisory, beach closure) rather than a removal action.

- 2a. Preference for institutional controls Institutional controls mitigate risks to humans, but leave contamination in place for potential impact on biota and elsewhere. For many CS problems, regulators and municipal officials will close off adjacent shallow groundwater wells or surface water intakes, particularly if they serve small private water supplies. In the event of toxin uptake through the food web, fish advisories and fishing bans are implemented on an area by area basis. Beach closures and fencing off the waterfront complete the list of commonly preferred control methods. With the exposure pathways presumably closed and the policy satisfied, the resolution in many cases satisfies the goal of risk reduction to human health and the environment.
- 3. <u>Property line or jurisdictional problems</u> Brownfields and voluntary cleanup programs place great emphasis on cleaning up the actual land that comprises the site. This owes to the emphasis on redevelopment and returning the property to productive, taxable use. However, only in rare brownfield and voluntary cases—in Bellingham, WA, Emeryville, CA, and Portland, OR—have large-scale, area-wide assessment procedures been implemented to address issues outside the property line; specifically, in waterways or aquifers.

The area-wide concept, however, leads to questions about what constitutes good sediment sampling for an institutionalized property line mentality. The clear answer, barring a stable aquatic environment with minimal chance of contaminant and sediment transport, is that expecting an

The State of Michigan uses the following priorities to recommend assessment and remediation grant funds under the Clean Michigan Initiative:

- 1. A threat to human health via contact exposure or the municipal water supply.
- 2. A threat to a sensitive natural resource (defined as game).
- 3. If the work is part of a wider redevelopment or revitalization project.

Source: http://www.deq.state.mi.us/cal/dq030199.htm#partIII

accurate picture under those constraints is unreasonable. From a legal perspective, since most states claim authority over their surface waters, only the landward soils need be accounted for in private cleanups—so long as contamination traceable to the property does not appear elsewhere during any later assessment work for different reasons. The odds of such assessment work occurring and such a link appearing, given the cost, environmental conditions, and boundaries of a future perceived problem seem slim. The contamination, however, remains in the environment, and is continually added to by pollution from surface runoff and industrial sources.

3a. <u>Public ownership of waterway</u> Unless the state also owns the waterfront property, an otherwise voluntary program for a private landowner provides no requirement to sample aquatic sediment. The state's only recourse is to reject such a property from the VCP or deny a NFA letter. Some might argue that only select states would pursue this course of action. Typically, the emphasis remains instead on soil and groundwater beneath the property. Only with evidence of groundwater contamination and the potential for subsurface flow into the water body via sediment would such an assessment occur, likely under a different, mandated program. Action of that kind would probably occur only if the contaminated groundwater impacted a water supply or provided some additional threat to human health. In other cases, contamination would likely go unchecked for an indefinite period of time.

3b. <u>Public (city) ownership of property</u> City ownership of the property may limit liability in some cases; however, the risk of becoming a PRP does not completely disappear—an event that would commit resources most municipalities do not have to the project. In many cases, in the words of a Michigan project manager, "the cities choose to do the easiest sites first and establish a track record, rather than deal with the more complicated properties"¹⁶. This practice benefits the municipalities by

Proximity to: (Points)	Redevelopment Interest
School (2)	Documented (20)
Park (2)	Not Documented (0)
Residential area (2)	
Commercial area (5)	Level of Commitment from Prospective Purchaser
Industrial area (5)	Low level written commitment (0)
Operating business (5)	Mid level commitment with earnest money (5)
	Highest commitment with contingent contract (10)
Level of contamination	
Known high contamination (0)	Employment Creation
Probable low level contamination (5)	Potential job opportunities known (10)
Probable little contamination (10)	Potential job opportunities unknown (0)
Ownership of Site	Number of jobs
Local government entity (10)	Will create at least 10 new jobs (5)
Private citizen or other (0)	Will create under 100 new jobs (10)
	Will create over 100 new jobs (20)
Owner Interest	• • • •
Supports brownfield redevelopment of property (20)	
Opposed to brownfield redevelopment of property (-20)	
Has not responded (0)	

Table 2. New Orleans Brownfield Project Second Cut Evaluation Criteria - Draft Guideline

Source: Internal Document: "New Orleans Brownfields Project Second Cut Evaluation Criteria - Guideline For Consortium Weighting." Interoffice Memorandum from Amy Clipp, Deputy Director, New Orleans Mayor's Office of Environmental Affairs (8/27/97).

putting off any liability problems in the water, but leads to questionable prioritizing among land parcels.

Brownfields projects in New Orleans, by no means the only ones to prioritize according to this system, provide some insight through a draft guideline point scale used in 1996. This scale was used to determine which brownfields in the federal pilot would receive funds for an expedited site assessment demonstration. Here, a previous round of ranking reduced the number of properties under consideration from 80 to 30. In this round, the guiding scale emphasis rests primarily on job creation and ease of redevelopment, with the highest-scoring properties generally receiving the greatest priority. One could surmise that the possibility of having to address CS would not assist a property under these criteria.

4. <u>Proximity to ongoing CERCLA</u> <u>investigation</u>

In general, waterfront properties near CERCLA waterway sites-for example, properties bordering Tacoma, Washington's Thea Foss Waterway—have had offshore aqueous sediment evaluated through Superfund. In this way, what would have been a Corps of Engineers responsibility to assess a navigable waterway was covered under another program. However, questions remain for brownfield cases with upstream polluters resembling General Electric's Fort Edwards and Hudson Falls, NY plants, along the Hudson River. Analysis of downstream property owner behavior, if brownfields or VCP sites existed at the time, would prove insightful.

Due to sediment transport, relative location to a water body impacted by a CERCLA site may affect waterfront redevelopment. Under these conditions, disincentives exist for waterfront owners, particularly private owners, to voluntarily characterize their sites. These include:

- Potential identification and liability as a PRP for the waterway
- Potential detection of subsurface contamination transported from other sites (which solves the problem of paying for cleanup but places property out of market for a much longer time scale).
- Cost of characterization and concomitant threat of remediation need

Additionally, investigating offshore carries heavy disincentives depending on the status of the Record of Decision (ROD):

- If a ROD has been signed, any contaminated sediment problems will, in theory, be eliminated by the remediation action. Although this presents a greater risk the further downstream one travels, from a "threat" perspective it solves the immediate problem. This assumes that all PRPs have been identified and that the cleanup is effective. Brownfield and VCP site owners will not and have not investigated adjacent aquatic sediments in these cases as a result.
- If a ROD does not exist, in all likelihood the project remains at the PRP identification and liability stage, or in the characterization phase. Brownfields owners may choose and often have chosen to wait until obligated, or until an agency seeks to assess their area as part of a larger characterization effort. In a larger sense, when a Brownfield owner chooses not to assess *any* media due to a CERCLA threat, a process known as "mothballing" the property occurs, preventing vital redevelopment.
- 5. <u>Multiple sources and contamination</u> <u>confounding</u>

Aqueous sediment contamination may arise from a variety of sources, including:

- Subsurface plume originating on or offsite
- Groundwater leaching
- Direct discharge from the facility

- Surface runoff from the facility and from higher in the immediate watershed
- Sewage discharges and system overflows
- Transport from upstream sources
- Other water column sources, including the settling of particulate matter from the air and discharges from vessels.

For these reasons, characterizing and assigning liability to the comparatively small share of sediment contamination that may arise from a single waterfront brownfield exceeds the scope of most state and local enforcement agencies. The cost of attempting to do so might well exceed the amount reclaimed. Additionally, other priorities clearly supersede it at the national agency level.

Yet without question, CS remains a problem in the nation's waterways that comprehensive liability laws struggle with, due to the lengthy process of identifying responsible parties. Under WRDA 92, the EPA's National Sediment Inventory identified 96 watersheds in the U.S. as areas of probable concern, where 75% or more of the sediment sampling stations indicated toxicity levels that posed at least some risk to human health¹⁷. This round of sediment sampling, the most extensive ever performed in the U.S., will have to be followed by additional sampling, though, to adequately characterize the problems and identify the highest priorities for cleanup within a watershed. For many locations, the waterfront voluntary setting-in cooperation with outside funding sources-may provide the only opportunity for such work in the near future.

2.1a Driving mechanisms for assessment

Brannon and McFarland (1996) identify three mechanisms driving sediment evaluation: impacts of dredged navigation channel sediments; environmental and human health impacts of existing undisturbed sediments versus natural recovery (usually in the context of an existing project for an identified location); and source identification and control¹⁸. These, together with a few other forces, comprise the primary institutional incentives to test for CS today. Other forces include spills or excessive releases from permitted facilities, sudden human health impacts, and reporting of abnormal conditions by outside parties.

With the exception of preventative source control, none of the above mechanisms causes a state or other agency, to go out and "look" for or at new CS. The CS at Black Lagoon, for the Detroit River/Trenton Channel beneficial reuse demonstration project, was discovered when a child experienced detrimental health effects and skin damage after walking in the water¹⁹. To this day, no viable PRP exists in the area, despite the heavy industrial footprint along the river and extensive ongoing mapping of CS in other river sections before the Black Lagoon discovery. This illustrates not negligence on the part of the agencies involved, but rather the limitations of science when asked to perform the difficult task of PRP identification and differentiation for a common resource with multiple pollution sources. The liability law imposes an incredible scientific burden to drive cost recovery; a burden which may be more easily met for some contaminants and some cases than others.

The result is the unfortunate situation of streams. rivers, lakes, bays, and other common waterways impacted by hundreds or thousands of point and non-point contaminant sources, with no means other than scarce, governmentfunded source control or baseline sediment mapping inventories to further characterize most of them. Although the most serious problems will ideally be addressed by the liability law and navigational dredging by the Corps (as industry tends to concentrate around navigable waterways), the time scale of the law and the lack of funded source control represented by these approaches will still leave future problems. Additionally, the assessment funding provided by navigation and USACE waterfront redevelopment projects is tied to a remediation method — dredging²⁰.

For the remaining waterways, the potential CS problem remains largely uncharacterized and growing, though with less toxicity than in previous decades. An areawide, watershedbased assessment approach provides the best hope of addressing source control and determining where "hot spots" exist. It would also enable the EPA to make more judicious applications of the liability law, while truly solving contamination problems over the long term. In this sense, the Clean Michigan Initiative represents an epic shift in state-federal mindset and responsibility, where a state has volunteered to fund CS remediation in nine non-Superfund designated waterways, while retaining the right to pursue cost recovery against identifiable PRPs²¹.

As stated above, however, the voluntary or brownfield approach seems inadequate to address the problem by itself. The liability scheme, for its part, faces its own challenges, as the National Research Council notes that "it can take up to 15 years or more before a management strategy is put into place"²². Even under sediment cleanup standards, discerning responsible parties and determining investigation priorities will probably not lead to efficient cost recovery. In the meantime, CS continues to accumulate and impact the environment, though perhaps on a slightly smaller scale than before, with constant transport throughout the aquatic ecosystem.

2.2 <u>Additional funding mechanisms to drive</u> <u>sediment assessment</u>

To address the problem, local, state and federal agencies have had to shoulder an additional part of the cost recovery burden. However, by forming consortiums with private stakeholders in the waterfront voluntary setting, some groups have been able to address area-wide contamination problems and may recover, in the long run, some tax income that they may have lost by waiting for a 100%-liability based CS cleanup. Arguments will abound on all sides concerning whether or not the states, in particular, have the resources, cleanup and monitoring standards, and moral obligation to pursue this course²³. Nevertheless, funding

sources do exist for those willing to pursue areawide cooperation.

2.2a <u>Navigation projects and beneficial reuse</u> of sediment

Navigable rivers and harbors tend to absorb the bulk of CS contamination,

U.S. Army Corps of Engineers (USACE)— Waterways Engineering Station, Vicksburg, MS <http://www.wes.army.mil/>

due to contaminant transport and industry concentration around these areas. A primary mission of the US Army Corps of Engineers involves developing and maintaining the navigable channels for these waterways. Because it lacks a line item in the federal budget, the Corps remains dependent on local representatives and other government agencies for work. It estimates that 5 - 10% of sediment in such channels is unsuitable for open water disposal under the Code of Federal Regulations $(CFR)^{24}$. To solve this problem, USACE must theoretically use the least costly approach that complies with disposal regulations. Contracting parties must handle costs above and beyond that, though many cases cast doubt on the severity of that mandate²⁵. The NRC recommends altering the policy for good to emphasize beneficial sediment reuse, because current government policy pays for risky open-water but not landward or beneficial disposal, an obvious disincentive to sponsors²⁶.

The Corps has the authority under WRDA to clean upland properties if contamination migrates from them and impacts a navigable waterway, and brownfields provide suitable locations for beneficial reuse. Typically the sediment in the deep navigable channel does not pose a hazard-most contamination instead appears on the wings of the waterway. Therefore, clean or treated sediment dredged from the channel can cap landward soil contamination on waterfront brownfields, freeing them for reuse. One problem still under investigation, however, is that of microbes and contaminants in untreated fill sediments potentially entering the lungs via aerial exposure pathways.

This approach also leaves the problem sediment outside the channel unaddressed, since the work pattern has evolved this way over time, but the Corps has an interest in attacking that sediment as well. It could accomplish this by joining cooperative efforts, just as it invested heavily in cooperative beneficial reuse research when the number of available CDFs and CADFs began to shrink. Under WRDA, the Corps may dredge outside of the navigable channel to remove CS in other parts of the waterway. Though it has never used this power, cost sharing provisions might make it an attractive option to a port authority and/or state agency.

When the Corps does upland brownfield work for ports and cities, the cost sharing parameters make its involvement much easier than contracting privately, at least in the assessment phase, where the Corps only requires a municipality to cover 50% of the price. However, federal Brownfields pilot funds may not be used to pay the Corps, and additional work—costly if not accounted for in the federal budget—requires 100% funding by the client. Still, covering the upland assessments—which may comprise between 40 and 70% of brownfield redevelopment costs-would remove a sizable burden from municipal redevelopment agencies. Then, under an area-wide model, the Corps could re-enter the water and perform needed CS work and channel maintenance with a federal appropriation.

Recently, Dr. Tommy Myers of the USACE undertook a survey to gauge the demand for beneficial reuse of sediment on waterfront brownfields. Of 60 surveys sent out to ports and harbors around the United States, Myers received 20 responses—consistent with an earlier response that American Association of Port Authorities received when it queried its predominantly deepwater membership about brownfield redevelopment demand. Respondents, Myers notes, likely know of—or highly suspect—CS problems in their waterways, and seek assistance in balancing their desire for dredging and port expansion with the need to address contamination. With the prospect of EPA sediment standards, the Corps may investigate the possibility of a national sediment work strategy, with Congressional authorization and funding.

Finally, the Corps conducts research into field screening and assessment technologies for sediment, which are discussed later in this document, and will need demonstration projects in the future.

2.2b Loans and grants

From an area-wide problem-solving perspective, a loan may provide the resources, but forming a public-private coalition with landowners will prove difficult if they will have to help repay the loan. This approach would only appear attractive if the landowners knew they might face CERCLA liability for impacting a common resource. In the waterfront setting, just such a complication arises when one considers the possibility of contamination not only in landward soils, but in adjacent aqueous sediment as well. Therefore, cooperative agreements among multiple stakeholders that cut across regulatory programs and interests-most often navigation, voluntary cleanup, brownfields, and mandated or liability-driven actions—have proven quite successful at securing funding. The key to effectively utilizing a loan approach likely involves a combination with grants or

Table 3. Survey conducted by Dr. Tommy Myers, USACE-WES, under Section 212 of WRDA 96

Statement 1: Contaminated sediments are a serious problem that impedes maintenance and development of port infrastructure.

Indicate and Comment: Strongly Agree/Agree/Neither/Disagree/Strongly Disagree

Statement 2: Significant opportunities exist for coupling contaminated sediment remediation with waterfront brownfields redevelopment.

Indicate and Comment: Strongly Agree/Agree/Neither/Disagree/Strongly Disagree

other funded projects at the state or federal level. This allows the consortium to address multiple area-wide contamination concerns, particularly regarding upland sources and impacts on wildlife. To property owners nervous about investigating their land, such grants and projects indicate a commitment to solving overall environmental problems rather than simply forcing PRPs to assume costs for a sediment project with an indeterminate scope. This is not to say that the PRPs have to "get away" with their pollution for the cooperation to work. In Bellingham, for instance, Washington's Department of Ecology conducts ongoing State Superfund work in a region that has been well mapped for CS for many years. There, Ecology addresses the most severely affected area-the Whatcom Waterway—through Superfund, while its grant-funded consortium with the Port of Bellingham addresses CS in the inner bay. Additional upland voluntary cleanups in conjunction with CS remediation would also recover some costs for the state.

As stated above, the federal Brownfields Initiative, along with most states, provides Revolving Loan Funds (RLFs) <http://www.epa. gov/swerosps/bf/rlflocat.htm>. Other loan opportunities are available at the state and federal level, however, and one with particular importance for CS and brownfields may expand in the near future.

The Clean Water State Revolving Fund (CWSRF) takes in state and federal contributions, and then pays out low or nointerest loans for water quality projects. Each state, as well as Puerto Rico, has a CWSRF program linked to the fund. Currently, it holds over \$27 billion in assets, providing about \$3 billion worth of water project support annually²⁷.

For brownfields, the CWSRF can fund projects that would mitigate or even eliminate aqueous sediment pollution problems. According to a recent memo, CWSRF funds could cover at least the following tasks²⁸:

- excavation and disposal of USTs
- constructing wetlands as a filtering mechanism
- capping of wells, well abandonment

- excavation, removal, and disposal of contaminated soil or sediments (presumably in situ methods are covered as well)
- tunnel demolition
- phase I, II, and III assessments

Although the states determine project eligibility on an individual basis, most likely anyone qualifying for a VCP program will also qualify for CWSRF funds. The terms of the loan could provide a much needed incentive for waterfront brownfield owners to assess and clean up aqueous sediment, particularly if the owner is a municipality seeking to address wider water quality issues. In some cases, CWSRF proponents note that a loan may provide a better deal than a grant that requires cost sharing²⁹.

In addition, the Administration proposes to earmark 20% of CWSRF funds in its FY 2000 budget for "non-point source and estuary project grants." With a budget request of \$800 million, this could amount to approximately \$157 million in grants. On an individual project, these grants could cover 60% of the costs, with the remaining 40% paid by a no-interest CWSRF loan or other specified financing sources³⁰.

2.3 <u>Post-characterization risk assessment</u> for sediment

Risk analysis rests at the core of CS problems, due to their widespread nature. For many sites, although contamination may spread throughout a waterway, removal or treatment of all CS is both impractical and unnecessary. Under such procedures, low-level pollution may accumulate or have uncertain impacts on the environment and go both unassessed and unremediated due to a lack of distinguishable PRPs and direct threats to human health. Such questions, however, address matters of responsibility and cost recovery, and the fact they remain unresolved to this day emphasizes how a risk-based approach has helped to expedite the actual cleanup process while the debate continues.

For CS, risk and cost/benefit analysis channels resources toward greatest efficiency in the remediation phase. Smaller, high-risk "hot spots" may require more expensive and more complicated solutions; larger, low-risk areas often allow for less expensive methods or natural recovery. The NRC notes, however, that more risk and cost benefit analysis needs to address "risks of sediment removal or relocation or the risks remaining after remediation"³¹.

While diminishing returns serves as the law of risk analysis, quality standards used to evaluate those risks "have not been linked quantitatively to ecological or human health risks," the NRC states³². From a policy perspective, the preventative principle should drive such decisions; however, the NRC statement gives powerful ammunition to those with an incentive to oppose sediment quality standards out of liability fears. If EPA attempted to promulgate such standards without Congressional authority, it face a legal conflict similar to its Clean Air Act air quality standard revisions, recently struck down by a Federal District Appeals Court³³.

2.4 <u>Potential impact of prospective EPA</u> <u>Contaminated Sediment Standards on</u> <u>assessment</u>

What level of risk, though, translates into a quantifiable standard that determines the next step in the cleanup process? As stated earlier, the waterfront voluntary setting provides, in many cases, the only near-term opportunity for sediment assessment in a municipality. Unfortunately, under the present system, assessing CS responsibility without an imminent threat to human health proves difficult—which means that costs of proceeding further cannot be recovered. With the EPA pursuing maximum toxicity standards for sediment, the question of payment for assessment and cleanup has the potential for increasing legal conflict, depending on the rigor of the standards. However, the end result could provide a better benchmark to determine the need for and success of CS cleanups. Projects to date have tended to address toxic "spot contamination" already in place, rather than genuinely addressing issues throughout the watershed, such as surface runoff, because non-NPL CERCLA cleanups lack that authority³⁴. Again, the question becomes one of funding, in this case, money that the liability law does not allocate for such preventative purposes.

Any new sediment standards will strongly drive technology use in the aquatic environment. Under such regulations, sampling tools would have to meet stricter data quality objectives for the quality criteria contaminants, although sediment usually contains multiple contaminants that the criteria might or might not cover.

Currently, dredging or grab sampling from the top of sediment layers risks cross-contamination and remains subject to forces in the water column. It also ignores leaching and does not provide indication of contamination depth. The much more common coring techniques usually have limited core lengths and unrepresentative interior diameters, also making it harder to collect a high quality sample. Furthermore, the NRC labels coring as "slow and expensive," and, depending on site-specific conditions, as "provid[ing] limited spatial resolution"³⁵. Fortunately, on the assessment side, although this report uncovered no full-scale field screening or on-site analysis applications for aquatic CS, better versions of the core samplers themselves will enter the market soon. Combined with the wide range of bench-scale screening technologies and improving lab analysis instruments, at least the cost of assessment will fall, while its effectiveness rises.

2.5 <u>Emerging field screening and sampling</u> <u>technology for CS</u>

Rapid Sediment Screens, developed and tested by the USACE, could save money and provide a more accurate description of the contamination zone for CS. Though the technology relies on an extraction step that must occur in a lab, it still saves money by signaling non-detect samples, providing a chance for additional coring near positively identified contamination. Like most screening technologies, the methods work only for single sediment contaminants (i.e., biomarkers for dioxin in CS), and, unfortunately, their use remains unacceptable under CFR. The Corps has also expressed concerns about its ability to transfer sediment screening technologies from its labs, and would do well to follow the example <http://www.greenstart.org/ efc9/reports /id9_m.htm> set by the Bay Area National Laboratories and the Region 9 Environmental Finance Center³⁶.

The AMS Split Core Sampler http://www.ams- samplers.com/> for Submerged Sediments, recently demonstrated under the SITE Monitoring and Measuring Technology program, collects cylindrical cores to a maximum depth of 36 inches below the surface. AMS created the tool by modifying its existing Split Core Sampler for soils. Two key differences between its design and that of conventional sediment corers allow it to provide a higher quality sample. A ball check valve in the top cap allows water to exit during submersion and creates a vacuum to hold sediment in during retrieval. The modified coring tip contains a basket retainer to hold sediment within the interlocking split core cups. AMS hopes that these modifications will address concerns about conventional coring and lead to more sampling of undisturbed zones not sampled through grabs or dredging. For more information, see the Contacts table or SITE Program Demonstration Bulletin EPA/600/F-99/008.

The ARI Russian Peat Borer <http://www.aquaticresearch.com/ sediment.htm>, originally used for collecting microorganisms in pond sediment, was also recently demonstrated under the SITE program. Along with the AMS Sampler, it successfully collected PCB and arsenic impacted sediments from the Fox River and Dothan Park in Wisconsin and Mystic Lake and Woburn in Massachusetts. The Peat Borer can operate in water depths up to 15 feet, and can collect samples as large as one liter as far down as 65 feet below sediment surface. Borer materials are lightweight, durable, corrosion resistant, and strong. Used in parallel, two borers provide a complete, continuous sediment core, with little surface disturbance and no sediment entry during the driving process. For more information, see the Contacts table or SITE Program Demonstration Bulletin EPA/600/F-99/008.

3. Current Application of Innovative Characterization Technology at Waterfront Voluntary Sites

3.1 <u>Methods of data collection</u>

Site specific information

To gather site-specific technology application data on brownfields and VCP properties, one must rely almost exclusively on intragovernmental documentation and chain-ofcommand interviewing. Factors limiting the effectiveness of this approach include time, resources, and access to the decision-makers involved.

Unlike Superfund and RCRA, brownfields technology use for both characterization and remediation is generally not subject to documentation requirements. Public records of

NRC Report <http://www.nap.edu/catalog/5292.html> comments on site characterization needs for CS

Problems

- Accurate characterization essential for cost effective CS management and risk assessment (p. 8)
- High cost limits precision of defined CS zones; impacts remediation work (p. 9)

Recommendations

- With more research, acoustic profiling may provide for cost effective remote surveying with high precision (p. 9)
- Chemical sensors may work for sediment as they have in soil and groundwater (p. 9)
- "Improved site assessment capabilities need to be developed and implemented to enhance overall cost effectiveness" (p. 169)
- "The EPA and USACE should conduct joint research and development projects to advance the state of the art in site assessment technologies." (p. 172)

decision (RODs) do not exist for these projects, and EPA headquarters does not keep regular tabs on individual federal pilots. Most of that information resides at the regional level of the Agency or with individual project managers. While state VCPs must track individual parcels by the nature of their programs, most do not track technology use. Finally, large amounts of information remain confidential to non-agency and non-government employees.

Therefore, access to documentation on technology use largely depends upon the lead agency and the researcher's relationship to it. The following points summarize the common information access paths used in this report:

3.1a <u>National Brownfields Assessment Pilot</u> (Federal Pilot) properties

- Organization: At the EPA's regional level, a Brownfields team operates out of the main office, under the Superfund program. For each region, one person serves as the Regional Brownfields Coordinator. However, this person tends to have limited or focused day to day work with individual pilot management. Depending on the region and the municipality receiving the grant, project managers will oversee a particular pilot locally or from the main office. Main office oversight remains more common, as managers are often charged with overseeing several pilots in multiple states at one time. In some cases, however, the EPA has found it more efficient to hire a liaison locally to coordinate the pilot, typically when municipalities lack other support agencies to fill that need.
- <u>Reporting Requirements:</u> Local government contacts must file quarterly reports to the EPA regions, but these reports seldom, if ever, contain technical information. Instead, they tend to reflect the focus of their writers as "process intensive," since the bulk of Brownfields grant funds are provided for the purpose of coalition-building, education, and leveraging future cleanups. Additionally, some regions have been slow to press for this information. The lack of technical

information contained, however, appears only to parallel the aversion of "process" types to such material, since no policy mandates the report's content.

- <u>Federal Documentation Sources:</u> Record keeping methods vary widely among the pilots and regions, complicated further by state-federal and municipal-federal control issues. For a property targeted under the pilot, access to technical information typically runs through the regional project manager.
- Local Documentation Sources: In many more cases, however, property is municipally owned, so local governments will keep additional records and take the lead on the project. In this situation, cities will contract out to engineering firms, sometimes with more technical (city engineer) staff serving as contacts. Often, however, a city will have only an economic development agency representing it in the redevelopment process, with all technical services contracted out. This does not mean that the city or redevelopment agency lacks such records on the project. It does, however, tend to signify that efficient retrieval of this information, short of personal visits to sift through files, is better left to the engineering firm contact. Therefore, despite the federal nature of the pilot, the only easily accessible records may rest with a private firm-a more efficient yet harder to track approach.

3.1b <u>State voluntary cleanup and</u> brownfields programs

• <u>Organization:</u> As with the federal Brownfields program, state VCP and Brownfields programs usually run under the state's Superfund program. Management and resource commitments vary widely among states, but project managers typically handle more cases than feasible and cannot commit large portions of time to investigating or advocating innovative technologies.

- Reporting requirements: Again, these vary among states. Theoretically, for the EPA to issue a NFA letter, and for the state to declare closure, an assessment report must be generated. This leads to the question of document repositories and sources. The most efficient means of storing this data would be in a publicly available database, which a few states have begun placing online. Still though, many states do not include assessment information (other than phase I-II-III progress) in these databases or GIS sources. The recently published Kensington Report provides the best available contact info for state brownfield and VCP programs, as well as their databases 37 .
- <u>State documentation sources:</u> Given the large legal ramifications of site characterization conducted under a VCP or brownfields program, results should remain in the public record within the state agency responsible. Finding this information, however, demands time and persistence. In many cases, documentation on site characterization tools and methods may not exist within the state agency (see below), but instead with local governments.
- <u>Local documentation sources:</u> Reporting requirements depend on contamination. In some states, when contamination does not reach a further action level, reporting on technical details like characterization tools may stop at the agency-regional, county or city level. This level of recording would be almost impossible to survey on a national scale, and, as above, contracting firms may provide the most efficient means of access.
- <u>Hazards:</u> Since the state rarely has the resources necessary to provide comprehensive oversight, it is often left to the firm to 1) provide the range of technology alternatives, and 2) to self-police and ensure that the tools are used correctly. The first tendency presents a hazard because the firm may artificially limit choices to excessively complex sampling plans, to

conventional tools already at its disposal, and to higher cost options than necessary. Despite competitive bidding procedures, this information may be lost on or unavailable to local decision-makers. The second tendency also presents a hazard, because firms may promise widespread application of innovative tools to cut costs in the bidding process, but then perform shoddy work due to field problems or poor planning.

3.1c <u>General exceptions and advisories for</u> <u>data collection</u>

Since characterization and remediation phases are usually bid separately, this creates the possibility of two or more firms holding information on a single redevelopment project. Fortunately, the remediation contractor ends up with data from the assessors, and may obtain reports from surrounding properties depending on the requirements and professional quality of the job. If, however, the property is under consideration for mandated corrective action, assessment contractors usually will not share characterization information for confidentiality reasons.

3.2 <u>Decision making in the characterization</u> tool selection process

The final decision to use field portable technologies in the voluntary setting usually rests with the agency project manager, who usually relies on the consulting engineer. This reliance may manifest itself in an "enhanced review process," but no amount of streamlining will compensate for an overly rigid policy that hinders field tool application. The several sets of factors noted above constantly impact, dilute authority among, and affect the decision-making within this relationship. The overall approach presents several problems.

First, the project manager is often over-reliant on the engineer. Workload and lack of technical expertise, as well as hesitancy to deviate from standard procedure, causes the agency representative to assume an approve/disapprove posture. If the consulting engineers can show that their sampling plan meets agency policy requirements, regardless of whether or not it may provide the best quality, most efficient, or most appropriate data, then it satisfies the firm's burden. Keep in mind that data quality objectives or other means to ensure quality control are relatively new to some states.

From a documentation perspective, the process of devising a characterization plan and selecting tools and technology remains relatively opaque. Some observers at the federal level have noted that the informational and creative burden on the firm not only proves efficient amidst limited agency resources, but helps deflect accountability as well. Any mistake or undetected contamination becomes the fault of the contractor.

The firm, which may have its own motives and those of its voluntarily acting client to contend with, is left to advocate its plan before the regulators (known as "providing a deliverable"). Unfortunately, some firms hesitate to apply innovative characterization technologies, either due to poor cost/benefit information for the client or an uncertain performance perception. Without an open policy that efficiently permits and effectively promotes innovative alternatives from the start, the state regulators will end up approving plans that meet their conventional sampling criteria. Less than effective and less than efficient site characterization results from this cycle, particularly in light of the unique needs of waterfront property and brownfields stakeholders.

Agency attempts to push an innovative technology at the approval stage—with inadequate resources to review each plan, select the proper technologies, and incorporate data quality objectives that may not have been designed with innovative tools in mind—would only draw out the process and alienate VCP participants. Unfortunately, in the voluntary and brownfield process, most states do not get involved until this point, leaving the assessment work to the client and firm. This places the burden on them to step forward and "claim" a status for their property, whereupon the state determines the necessity of and verifies cleanup actions.

3.3 **Baseline assumptions**

Due to this market's preferences noted above, and despite state pressures, field portable tools should theoretically appear frequently throughout the dataset. Longtime observers of brownfields and the environmental assessment technology market, however, know all too well the problems with the above statement. These problems include overly rigid state policies regarding innovative technology, as well as traditional obstacles noted in Section 1.6. Because of the national nature of this project, it seems futile to explicitly predict if field-based characterization tools will experience more or less application than conventional tools. The distribution and concentration of sites among the states would skew the data and mask the large impact of state agency policies on sediment assessment and technology use. Without explicitly comparing every state and EPA regional policy, it remains difficult to predict whether the pilot sites or VCP sites will exhibit greater use of these tools.

The voluntary waterfront redevelopment setting, with its tight budgets and short time frames, lacks tolerance for technical mistakes. Therefore, the data on innovative characterization tool application for this setting should support a few conclusions:

- 1. Any innovative characterization technology used should have available cost and performance data for the suspected contaminants involved. No site will try a tool straight out of the lab.
- 2. Field screening technologies will see far greater deployment than on-site analysis tools, as on-site analysis has yet to gain the widespread acceptance of screening tools, both among firms and states.
- 3. Sampling of aqueous sediment will only occur if a state or local agency has employed an area-wide approach to characterization, for the purpose of examining groundwater issues or for identification of PRPs under a potential state or federal Superfund scenario. No

other regulatory incentive, aside from USACE dredging, compels an agency to examine aqueous sediment for waterfront voluntary or brownfield properties.

3.4 <u>Results</u>

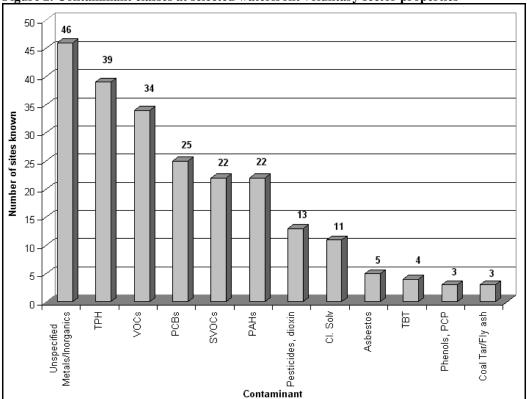
A large percentage of information in the data tables, specifically the Contact data tables, contain hyperlinks to web pages or email. This was by design, as the data tables are meant to serve as a resource for researchers in addition to simply providing information for this project. A stable dataset compiled over time is necessary to both accurately gauge progress and identify problem areas with voluntary cleanup programs. For our waterfront subset, it provides the opportunity to test the impact of various policy programs, redevelopment theories, and political proposals. With finer examination, it also shows a great deal about the organizational structure behind implementing these programs, how it works, and where connections need to be made or strengthened. More work needs to be done,

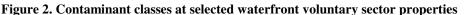
and with scarce information on site specifics for the voluntary market, these tables represent a starting point that researchers will hopefully build on, cite, and communicate their ideas with.

Data collected directly support assumptions one and two, and with few exceptions, also support the third assumption.

Data Tables (Appendix A): Data Matrix, Contact List, and data tables for 115 sites on the following topics: Oversight, Progress, Field Tool Application, Contaminants, Remediation, Sediment Assessment, and proximity to NPL.

A large percentage of information in the data tables, specifically the Contact data tables, contain hyperlinks to web pages or email. This was by design, as the data tables are meant to serve as a resource for researchers in addition to simply providing information for this project. More work needs to be done, and with scarce information on site specifics for the voluntary market, these tables represent a starting point





that researchers will hopefully build on, cite, and communicate their ideas with.

Site selection

Waterfront location was the primary criteria for site inclusion. Secondary criteria included planned or completed work and identification as a targeted property under a Brownfield pilot. Inclusion was slightly biased to collect as much information about properties that had completed phase II work in as short a time as possible. Since properties were followed up on immediately once identified-the dataset had to be created from scratch within a 12-week time constraint—it seems obvious that waterfront sites with complete site characterizations would prove of more interest than those without. For that reason, this paper does not provide a nationwide "universal status report" on all waterfront voluntary properties.

Contacts

Most information for this project was collected over the phone or via email. The idea of voluntary submission via a web-based form, database, and possibly GIS seemed appealing; however, the State of Pennsylvania has tried exactly this approach for gathering less technical information than contained in this report. Their result, 21 sites, has been supported by a grant program that pays local government entities \$1,000 per brownfield they submit to the voluntary database³⁸.

At the time this project began, the EPA volunteered no centralized nationwide contact list for brownfields project managers, and one may not exist. Contacts listed on the scant fact sheets were at times out of date and rarely the best persons for the information sought here. Nearly all of the site contacts listed with this report were contacted over the phone and/or via email. As this was in some ways an on-the-job learning process, there were no "standardized" questions, though certain topic headings always were covered depending on the contact's expertise and access to relevant site information—these comprise the data tables. A fair amount of information not included in this report was also collected, as project managers and engineers tend to relate background

knowledge and unique challenges facing their sites as well.

Below the site contacts are a list of other contacts, all experts in their particular field whose insight was invaluable in shaping portions of this report. The contacts file also includes a linked list of online state databases explicitly containing or searchable for voluntary properties. One of the major drawbacks of the Kensington Report was its failure to include a list similar to this. Finally, the contacts file concludes with contact info for firms and others that deal extensively with voluntary industrial cleanups.

Progress

One large drawback with this table involved groundwater testing; because the project's intent focused on obtaining information field-based characterization tools, some sites focused their information-providing efforts on soils and sediments. Though data gaps exist with regard to media, it seems clear from industry protocol that the vast majority of sites that have sampled soils have probably also sampled their groundwater. With additional time, a firmer correlative link could have been established between sites sampling (or not sampling) groundwater and sites sampling (or not sampling) sediment. In this way, analysis of the groundwater leaching contaminant pathway could occur.

Field-portable tool application frequency

Clearly, from the descriptions above, determining a progress of a site proved many orders of magnitude easier than accessing field tool information. However, 21 sites did apply field-portable screening or analysis technology, and an additional five used only Geoprobe or direct push methods, which still fit the definition of field tools despite their non-innovative qualities and established market position.

Among the sites applying innovative methods, handheld photoionization devices (PIDs) and soil gas samplers, both screening tools used to better define regions of contamination, were the most common choices. A total of 15 PIDs, used mainly to detect VOCs, and six soil gas samplers, were employed. Four sites chose to use on-site labs, including one private site outside of the New Orleans federally funded demonstration, a former explosives plant in DuPont, Washington. The Navy, with its sizable in-house research division, has taken the lead in applying innovative field technologies to its sites—though even under base-closure conditions, it operates under a different set of funding and market parameters.

In time, additional follow-ups or data contributions will allow us to obtain a more accurate picture of exactly how many sites nationwide employ field tools and for which purposes (screening or analysis). For now, due to state policies and communication gaps regarding on-site analysis' reliability, screening tools experience far more widespread application. Screening frequency with the tools noted is consistent with the high number of sites reporting VOCs, though the high number of sites reporting heavy metals would lead one to expect high frequency in XRF application as well, to counter the large cost of soil removal. XRF, however, saw rather limited application in the waterfront voluntary setting.

Contaminants

No particular type of waterfront industry was targeted by this report; as a result, the dataset reflects a wide variety of contaminant classes from many different industrial and, at times, non-industrial sources. The most prevalent contaminants in sediments, however, included traditionally common materials such as PCBs, PAHs, pesticides (dioxin in particular). VOCs, metals, and TPH were the dominant contaminant classes in landward soils. Where groundwater information was available, TPH appeared to be the primary contaminant.

Remediation

A few innovative remediation projects eventually appeared among the 115 sites. As one can determine by comparing the number of phase II completions to the number of completed remedial projects, however, most voluntary and brownfield projects that might take advantage of such technologies have not yet reached this stage. Presently, two conventional SVE projects, as well as one combined bioremediation and thermal desorption project, are operating in Portland, Oregon. Several natural remedies provide hope for cost-effective, low-impact solutions on the horizon—plans for wetlands at Pittsburgh's Duquesne Slag, and plans for phytoremediation at Brownfields pilots in Danbury, CT and Hennepin County, MN.

Sediments

The sediment data makes clear that CS assessment is, in most voluntary cases, directly supported by a public funding source. This is consistent with its status as a common resource and the lack of a viable cost recovery option through the liability law, for reasons cited in Section 2. The vast majority of properties with known sediment assessment work accomplished it through a CERCLA investigation (13) or with assistance from the USACE (8). The two Danbury properties, the Stockton property, and the Pittsburgh property had municipal assistance with the cost recovery. The Harlan, OR and White City, OR properties participated in a Targeted Brownfields Assessment sponsored by EPA Region 10. The two Bellingham properties were part of an innovative partnership that seeks to address CS and other pollution issues surrounding Bellingham Bay. One site has applied for state funding. Only two properties uncovered in this report-ASARCO in Omaha and the Lake Union Steam Plant in Seattle—show evidence of voluntary, privately funded sediment assessment work.

As for the sites that did not assess, some had their reasons. The New Orleans Brownfields pilot, for instance, suspected only TPH in the groundwater at its sites, based on earlier phase I information³⁹. Pacific Bell Park in San Francisco, although built on a waterfront site with an industrial past, needed only to address lead contamination associated with fill material in the soil. Other sites, like those in St. Joseph, MI, await funding from state and federal sources. Still others, like the properties in Channelview, TX or Shreveport, LA, were not part of a wider redevelopment plan or cooperative partnership similar to St. Joseph's, and therefore had no incentive to investigate what is likely an extensive multiple source CS problem in their heavily industrialized areas.

3.5 <u>Cases</u>

Due to the variety of field-based characterization tool application found in this report, as well as the divergent needs of environmental professionals, those seeking further background for case studies should consult the dataset (Appendix A) and contact the sites of interest to them. In addition, it would be advisable to note the future research needs listed in Section 3.6. Case studies were compiled for sites that addressed area-wide concerns (most often CS), because of the potential market for field-portable sediment assessment tools and the ability of cooperative partnerships to expedite assessment while confronting multiple environmental and financial issues.

Confronting area-wide concerns

Bellingham, WA

<u>A cooperative partnership in Bellingham</u>, A cooperative partnership in Bellingham, Washington has provided an example of how area-wide sediment assessment might occur under the current regulatory framework. A 3year effort among 14 state and federal government and industry partners has recently produced a draft EIS identifying sediment cleanup alternatives for Bellingham Bay. Included in the partnership are several industries responsible for sediment pollution in the bay, including Georgia Pacific West.

The partnership seeks to streamline the necessary sediment cleanup, but also address wider issues associated with the health of the bay. These issues include source control, habitat restoration, and plans for future surface water and shoreline land use.

Under a CERCLA-mandated cleanup decision, sediment problems would eventually be addressed, although wider watershed concerns might not. The advantage of PRP liability would reimburse taxpayers, but probably over a longer time frame. The Bellingham Bay partnership provides a way to address aquatic sediment problems more quickly by supplying the most important element needed for sediment assessment—a secure source of funding. For this pilot project, a variety of agencies, including EPA and the Washington State Department of Ecology, provided grants.

It should also be noted that one shoreline property—the Olivine Property—had sediment assessment undertaken for in water construction at a Coast Guard base. The Coast Guard paid for the work on that project, and is also a member of the Bay partnership.

Significantly, Washington State remains one of the only states with sediment quality standards. Projects like the one in Bellingham Bay may illustrate how such standards lead to addressing wider watershed environmental problems. From a decision making perspective, Ecology knew that bay sediments were likely contaminated with a variety of contaminants from several sources-and that some areas probably exceeded the standards. Community support for rehabilitating the waterfront and preserving existing employment opportunities was strong; however, the process driver-environmental assessment to determine what actions were needed-was missing until Ecology stepped forward with the grant. Both the Bellingham Bay Demonstration and the Bellingham EPA Brownfields Pilot have been notable for their public and private stakeholder involvement. As a result of this cooperation, sediment assessment was conducted in less time than on average, and necessary cleanup to a defined standard will commence soon. When the sediment project and Brownfields pilot conclude, the wider bay ecosystem will fare much better than it has over the past half-century and the city will have a cleaner, revitalized waterfront.

The only limitation on this type of cooperative agreement remains the policy question of having the taxpayers assume the burden for pollution caused by a multitude of responsible parties, only some of which the liability process can identify and distinguish relative culpability among. In terms of end results, however, the Bellingham project, by addressing shared concerns and multiple interests—from wildlife to redevelopment—has produced an effective model.

Seattle, WA—Multi-User Disposal Sites (MUDS)

<http://www.wa.gov/ecology/sea/smu/muds.htm> Another innovative sediment project from Washington's Department of Ecology involves disposal sites for dredged material. The Seattle office of the USACE is working with EPA and Ecology to study aquatic, nearshore (cap/fill), and upland disposal sites. USACE has particular interest in this project since, as discussed above, it has wide authority to address CS in and around navigable waters. The most innovative part of the project, however, allows both public and private dredging projects to use and pay for the disposal sites. Though the overall financing and cost sharing requires more discussion, the concept of establishing a permanent, safe, and accessible disposal option looks promising. Though in situ treatment would provide a more guaranteed environmental outcome (rather than transporting the problem and dealing with dredging's inadequacies), it remains undesirable from a cost, permitting, and practicability standpoint for multiple stakeholders. For the present needs of the area, which involve known CS and needed—perhaps even mandated-dredging, the MUDS project appears appropriate.

Emeryville, CA-Soil and Groundwater ">http://209.150.161.6/emeryville> Emeryville has undertaken an area-wide approach to assessing soil and groundwater by sampling and monitoring throughout the city and the near-shore region of San Francisco Bay. Though comprehensive sediment assessment did not occur, near-shore groundwater monitoring well and grab samples were taken to determine if contaminated water might threaten the Bay. Because of the large number of brownfields and potential contamination sources, transcending the property line approach was made easier in this case. However, aquifers are always common property resources that transcend property boundaries, and Emeryville's willingness to take the area-wide approach illustrates once again the driving forces behind environmental cleanup.

The city's action only appears exceptional because it occurred under a process that emphasizes property lines for the sake of redevelopment. The fundamental ideals behind revitalizing and redeveloping Brownfield parcels break down, though, if the contamination issues associated with them multiply among or impact a large area. To clarify, this is not so much a problem with the program itself, but with the resources presently committed and available to redevelopment entities—specifically municipalities. Cities in general view the legacy of contamination as a property-specific problem that disappears when the *land* is remediated. They cannot usually commit to investigating common property resources like aquifers or aqueous sediment, because they lack either statutory authority or adequate funds to do so. Private redevelopment entities, clearly, have little interest in becoming tied to a problem with an unclear definition of responsible parties. Additionally, because other municipalities may have contributed to the problem, the issue falls to the states—who, for reasons of their own, as in the case of CS, have established funding priorities (see the Clean Michigan Initiative criteria, Section 2.1).

In that light, Emeryville's initiative appears particularly remarkable. Adequate funding served as the key driving force, allowing the project to assist rapid redevelopment, as an entirely clean city proves more attractive than one with only a clean section or a clean corridor.

Portland, OR

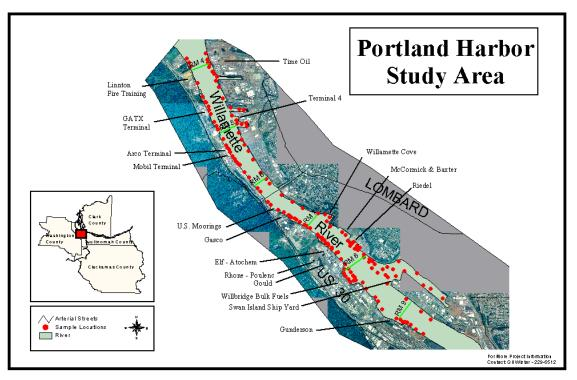
http://www.deq.state.or.us/wmc/cleanup/PortlandHarbor/plan/contents.html

In Portland, ODEQ completed area-wide sediment sampling because of CERCLA-related concerns about several sites along the Willamette River. For more information, please refer to the linked Portland Harbor Sediment Management Plan linked above.

Interim Action

Hennepin County, MN—Chemical Marketing Corporation

If emergency-response requiring contamination does not exist on a site, utilizing pre-emptive



Source: ODEQ Portland Harbor Sediment Management Plan <http://www.deq.state.or.us/wmc/cleanup/PortlandHarbor/plan/phplansec5fig-1.ppt>

phytoremediation may improve its market value. Often, a site owner cannot pay to clean up contamination and must rely on a buyer to steer the property through voluntary cleanup. However, the owner usually does not want to abandon the property and would like to receive some compensation for giving up the land. Planting trees and plants, and removing debris, can dramatically increase the attractiveness to a buyer, while helping to remediate some metals and providing a higher sale price for the owner. Admirable public involvement and education has occurred as a result of this federal pilot. Additionally, unlike some pilot locations, the community has chosen to address a more difficult State Superfund site and take a large step, rather than a tiny one, to generate momentum in their brownfield redevelopment process.

Beneficial Reuse Demonstrations

<u>WRDA Sediment Decontamination Project</u> A shortage of aquatic disposal facilities caused several agencies with responsibility for the New

York/New Jersey Harbor area to investigate beneficial reuse treatment technologies. These technologies would treat CS unsuitable for open water or CADF disposal. With support from the 1992 and 1996 Water Resources Development Acts, the USACE, EPA Region 2, and NY/NJ Port Authority will evaluate the BioGenesis Sediment Washing, IGT Thermal Cement Lock, and Westinghouse Vitrification methods in a series of four demonstrations. The BioGenesis pilot-scale projects, for one example, range in size from 500cy to 500,000cy and will conclude around 2002. The consortium hopes that the WRDA project will eliminate a sizable part of the harbor's CS problem, while the port deepens channels that will allow the area to compete for deep-draft container ship traffic. The port has set a cost ceiling of \$35 per cubic yard for treatment, a large reduction from the average \$200 per cubic yard, guaranteeing that the technologies emerging from the program will provide a good turnaround on investment.

Item	General Sampling Cost
Labor rate and Handling costs	\$35/hr plus \$10 per sample, respectively
Soil Collection	\$10 per sample (hand); \$600 per day + \$30 per
	sample (Geoprobe)
Groundwater Sampling	>\$40/sample plus well installation costs
Sediment Sampling	\$30/sample (shallow), + equip. cost (deep water)
Lab Analysis for all samples listed above	\$27 (assay) - \$1200/sample, depending on
	contaminant

Source: US EPA-ORD NRMRL

Detroit River, MI—EPA Region 5 and Michigan DEQ

<http://www.deq.state.mi.us/swq/gleas/docs/seds/tctreat/trenton.htm> Following an initial bench scale study of five remediation technologies applicable to both inorganic and organic contaminants, Michigan DEQ ended up satisfied with the same 3 methods as the WRDA New York/New Jersey project. From these three, Michigan selected the Institute of Gas Technology (IGT) Thermal Cement Lock process as the most marketable technology with the greatest potential for reuse, and has partnered with EPA Region 5 for upcoming pilot scale work with that process. IGT received a grant of \$200,000 to find a site for its 30,000-cubic yard kiln apparatus along the Black Lagoon/Trenton Channel adjacent to the Detroit River. No viable PRP exists for this location, no redevelopment is anticipated due to the severe contamination, and institutional controls such as fish advisories remain the only actions taken at this particular location. However, Region 5's R/V Mudpuppy completed extensive sediment assessment work on this stretch of the river, adding to a 20-year store of CS knowledge. Officials remain very optimistic that the beneficial reuse prospects for dredged material will allow them to recover costs that the absence of a PRP would otherwise prevent. Additionally, they hope that the turnaround value of the process will prove attractive in the voluntary setting, as the IGT process can handle a wide variety of wastes, from TOSCA material to brownfield soil.

3.6 <u>Future research needs</u>

3.6a Cost/benefit analysis needs

For landward soil characterization technologies, most of the technical information (e.g., how the

tool works, why it works) is available from the references listed in the Contacts or Verification tables accompanying this document. Some of the technologies are recognized as fundamentally sound by other scientific disciplines, such as gas chromatography, while others have experienced at least limited application in a setting where one could record cost information. The balance of the landward tools, as well as all of the sediment assessment tools, remain in the bench or pilot scale stage.

Most of the cost information remains inaccessible, however, since that type of documentation exists only between the client and the firm. An agency would not keep track of that data unless it was paying for the work through a grant or targeted assessment program. It seems clear that the case for innovative site characterization technologies would receive a large boost if more cost/benefit analysis occurred, with comparison to conventional characterization methods. The best-cited examples so far, however-the Expedited Site Characterization Demonstration properties in New Orleans, LA, Brownfields pilot-faced their own field problems, which had little to do with the accuracy of the instruments 40 . One may also find the following generalized data useful⁴¹:

This project could not collect cost information on a national scale in such a short time frame. Because of the difficulty in even identifying useful properties for cost/benefit analysis, that task became the primary focus of the research. Those familiar with the EPA will note that preparing case study reports can be left to research contractors, once the identification and investigation ends. More useful at this stage is an expandable dataset that can provide tool application information on a nationwide scale. From this, trends may appear that include:

- Geographic concentration of assessment tool use (particularly by state, once additional VCP data is collected)
- A clearer picture of the market fragmentation and contaminant breakdown among brownfields and voluntary sites
- Clear differences in innovative tool application and pricing between firms
- Overall cost savings for innovative sites versus those using conventional technology (comparing within media and contaminant categories).
- Cross-regulatory comparisons of assessment tool use between voluntary and mandated/enforcement-type programs.

None of this information—from which an analyst could identify exactly which policies were not working and the reasons why; and from which a technology "consumer" could gain valuable insight—will be available without a solid dataset of properties. In this case, waterfront properties comprise the dataset focus for their unique policy issues discussed above, and also to limit the scope slightly.

3.6b Additional research needs

- Inter-State regulation comparisons on fieldportable technology use
- Intra-State field tool application frequency comparisons between regulatory programs
- Cost of inter-state regulation differences to field-portable technology vendors
- Cost-benefit analysis on how much a municipality would save by pursuing a cooperative approach to sediment assessment
- Cost-benefit analysis on field-based sediment assessment tools
- Analysis of the groundwater leaching pathway—how do areawide or property line assessments of groundwater impact sediment assessment?

4. Conclusions

Gorte notes that, "the pressure to find cheaper and more effective technologies for assessment and cleanup of brownfields will continue to build"⁴². Without a baseline to compare to, these results at least show some promise for field-portable tools. Behind the results, however, lies the stifling atmosphere of multiple agency policies, multiple permitting processes, and inconsistent acceptance of verification and certification data. Despite the powerful driver of waterfront property's resale value, no amount of cost/benefit work for the property owner will sway regulators resistant to integrating field tools—particularly on-site analysis tools—into their programs.

Potentially, lessons learned from developing and applying field tools to soils could be used to prevent similar mistakes and obstacles with the field screening and field analysis tools in development for sediments. With a few exceptions among the most financially supported and most advanced state environmental agencies, however, this seems unlikely. Most field tools, aside from PIDs and soil gas samplers, remain in the middle or stuck at the start of their quest for acceptance. Field screening and analysis tools for sediments face an additional collective action problem among their prospective waterfront clients. Enhanced cooperation among waterfront regulators and property owners has proven its ability to expedite sediment assessment and cleanup, and therefore provides an emerging opportunity for technology transfer.

Other References and Recommended Reading

EPA Publications

Brownfields Pilot Locations and Fact Sheets, Series 500-F-97 and 500-F-98. Office of Solid Waste and Emergency Response, EPA, Washington, DC.

Tool Kit of Information Resources for Brownfields Investigation and Cleanup (EPA/542/B-97/001). Office of Solid Waste and Emergency Response, EPA, Washington, DC.

Road Map to Understanding Innovative Technology Options for Brownfields Investigation and Cleanup (EPA/542/B-97/002). Office of Solid Waste and Emergency Response, EPA, Washington, DC.

Field Analytical and Site Characterization Technologies (with out of date tables) (EPA/542/R-97/011). Office of Solid Waste and Emergency Response—TIO, EPA, Washington, DC. November, 1997.

Quality Assurance Guide for Conducting Brownfields Site Assessments (EPA/540/R-98/038). Office of Solid Waste and Emergency Response, EPA, Washington, DC. September 1998.

Treatment Technologies for Site Cleanup: Annual Status Report (9th Ed.) (EPA/542/R-99/001). Office of Solid Waste and Emergency Response—TIO, EPA, Washington, DC. April 1999.

National Conference on Management and Treatment of Contaminated Sediments: Cleanup Technologies and Management Strategies (5/13/97—Conference Slide Handout EPA/600/Q-97/001). Office of Research and Development, EPA, Washington, DC, May 1997.

National Conference on Management and Treatment of Contaminated Sediments: Cleanup Technologies and Management Strategies (EPA/625/R-98/001). Office of Research and Development, EPA, Washington, DC, August 1998.

Realizing Remediation: A Summary of Contaminated Sediment Remediation Activities in the Great Lakes Basin. Great Lakes National Program Office, March 1998.

EPA's Contaminated Sediment Management Strategy (EPA/823/R-98/001). Office of Water, EPA, Washington, DC, April 1998.

Other publications—technology

Accelerated Site Characterization Team Workplan for Subtask III. Consortium for Site Characterization Technology—ITRC Partnership (10/4/96).

Defining "The End" of Technology Testing (3/96). Downloaded 7/6/99.

Operations Plan for the Rapid Commercialization Initiative. RCI Working Group (6/96).

Broetzman, Gary G., et al. Case Studies of Selected States Voluntary Cleanup/Brownfields Programs. ITRC Work Group and Colorado Center for Environmental Management, May 1997.

Broetzman, Gary G. Activities for Approving and Encouraging Innovative Environmental Technologies. Colorado Center for Environmental Management, December 1996.

Wesnousky, John, et al. ITRC Guidance Document—Multi-state Evaluation of an Expedited Site Characterization Technology: SCAPS-LIF. ITRC Workgroup—Cone Penetrometer Task group, May 1996.

Environmental Technology Transfer Charrette White Paper. Environmental Finance Center, Region 9, 1997.

Catalog of Environmental Technology Verification Programs in North America. Pacific Rim Enterprise Center and Colorado Center for Environmental Management, January 1999.

ASTM Standard Provisional Guide for Accelerated Site Characterization (ASC). American Society for Testing and Materials, 1997.

Other publications—policy

Bartsch, Charlie and Christine Anderson. Matrix of Brownfield Programs by State. Northeast-Midwest Institute, Washington, DC, September 1998.

Bouges, Maureen. "Oregon Hail: Portland's Pioneering Ways." *Brownfields*. Volume 3, Issue 3, June 1999.

¹ Internal Document: "Expediting the Site Characterization Process at Three Brownfields Sites in New Orleans, Louisiana: Case Study". Prepared for U.S. EPA by Tetra Tech EM, Inc, Sherry Gernhofer, Work Assignment Manager, December 12, 1997, Table 6-4.

⁴ An Analysis of State Superfund Programs: 50-State Study, 1998 Update. Environmental Law Institute, Washington, DC, 1998.

- ⁷ Gorte, Julie F. *Marketing Brownfield Cleanup Technologies*. Northeast-Midwest Institute, Washington, DC, February 1999.
- ⁸ Cleaning Up the Nation's Waste Sites: Markets and Technology Trends (1996 Ed.) (EPA/542/R-96/005). Office of Solid Waste and Emergency Response-TIO, EPA, Washington, DC, April 1997, Sections 9.3-9.4.
- ⁹ Cleaning Up the Nation's Waste Sites: Markets and Technology Trends (1996 Ed.) (EPA/542/R-96/005). Office of Solid Waste and Emergency Response-TIO, EPA, Washington, DC, April 1997, Sections 9.3-9.4.
- ¹⁰ Internal Document: "Brownfields Data Collection Sources." Report for EPA-OSWER Outreach and Special Projects Staff. Kensington Systems, Inc., Los Angeles, CA. March 1999.
- ¹¹ Ibid.

¹² An Analysis of State Superfund Programs: 50-State Study, 1998 Update. Environmental Law Institute, Washington, DC, 1998, p. 20.

- ¹⁶ Personal Communication, Mr. Chad Howell, City of Kalamazoo, MI. June 1999.
- ¹⁷ The Incidence and Severity of Sediment Contamination in Surface Waters of the United States Volume 1: National Sediment Quality Survey (EPA/823/R-97/006). Office of Science and Technology, EPA, Washington, DC, April 1997.
- ¹⁸ Brannon, J.M.; McFarland, V.A. Technical Considerations for Sediment Quality Criteria. Miscellaneous Paper W-96-1. Water Quality '96: Proceedings of the Corps of Engineers 11th Seminar on Water Quality, Feb. 26th-Mar 1st, 1996, Seattle, Washington. USACE-WES, Vicksburg, MS, 1996, pgs. 346-352.
- ¹⁹ Personal Communication, Mr. Art Ostaszewski, Michigan DEQ.
- ²⁰ For two very different perspectives on dredging, consult the USACE E2-D2 page and GE's HudsonWatch page.
- ²¹ Clean Michigan Initiative. Michigan DEQ, Lansing, MI, 1997, p. 8 of online edition.
- ²² NRC Report: Contaminated Sediments in Ports and Waterways: Cleanup Strategies and Technologies.
- Bokuniewicz, Henry, et al. National Academy of Sciences, Washington, DC, 1997, p. 5.
- ²³ For more on state-federal cost recovery issues, see the Testimony of Ms. Claudia Kerbwy, ASTSWMO, March 23, 1999, before the House Commerce Subcommittee on Finance and Hazardous Materials.

See also *Cost Estimating Tools and Resources for Addressing Sites Under the Brownfields Initiative* (EPA/625/R-99/001). Office of Research and Development, EPA, Washington, DC, April 1999.

² Refer to the "Oversight" data in this paper. City Redevelopment Agencies and Economic Development Authorities traditionally serve as middlemen in the resale process, allowing them to recover costs for cleanup.

³ Superfund: Barriers to Brownfield Redevelopment (GAO/RCED-96-125). General Accounting Office, Washington, DC, June 1996, p. 2.

⁵ Ibid.

⁶ Superfund: Barriers, p. 9

¹³ Ibid.

¹⁴ Personal Communication, Dr. Thomas DeKay, EPA-TIO

¹⁵ Clean Michigan Initiative. Michigan DEQ, Lansing, MI, 1997.

²⁴ NRC Report, p. 1.

²⁵ Personal Communication, Mr. Tommy E. Myers, Ph.D., June 29, 1999.

- ²⁹ Personal Communication, Ms. Jennifer Millet, EPA-OSPS, meeting with Mr. Andrew Kreider and EPA-TIO representatives, June 1999.
- ³⁰ These and preceding statistics in paragraph from "Special Report: Funding Brownfield Remediation with the Clean Water State Revolving Fund."
- ³¹ NRC Report, p. 42.
- ³² Ibid., p. 42.
- ³³ See American Trucking Associations vs. U.S. EPA, May 14, 1999, and the Federal Response
- ³⁴ See http://www.epa.gov/superfund/whatissf/cercla.htm
- ³⁵ NRC Report, p. 73.
- ³⁶ Personal Communication, Mr. Tommy E. Myers, Ph.D., June 29, 1999.
- ³⁷ See "Brownfields Data Collection Sources."
- ³⁸ See PDEP Brownfields Inventory Grants
- ³⁹ Internal Document: "Expediting the Site Characterization Process at Three Brownfields Sites in New Orleans, Louisiana: Case Study". Prepared for U.S. EPA by Tetra Tech EM, Inc, Sherry Gernhofer, Work Assignment Manager, December 12, 1997, p. 5.
- ⁴⁰ Ibid., p. 6 and Table 6-4.
- ⁴¹ Cost Estimating Tools and Resources for Addressing Sites Under the Brownfields Initiative (EPA/625/R-99/001). Office of Research and Development, EPA, Washington, DC, April 1999, pgs. 21-22.
- ⁴² Gorte, p. 2.

²⁶ NRC Report, p. 171.

²⁷ Internal Document: "Special Report: Funding Brownfield Remediation with the Clean Water State Revolving Fund." Report from Kristin S. Kenausis, Communications Specialist, State Revolving Fund Branch, EPA Office of Water, July 1999.

²⁸ Ibid.

Appendix A. Data Matrix, Contact List, and data tables for 115 sites on the following topics: Oversight, Progress, Field Tool Application, Contaminants, Remediation, Sediment Assessment, and proximity to NPL

Table	e A-1. Matrix																					
EPA Reg.	City	Site	ı		ш	Ownership	VOCs	SVOCs	PCBs	PAHs	Cl. Solv	TPH	Unsp Metals, Inorganics	Cr Pi	b As Ni	Zn CN, FeCI	Hg	Be Pesticides or dioxin	PCP, phenols	Asbestos Coal ta		Sed sample?
	Bridgeport, CT	Jenkins Isle/Bluefish ballpark	Х			М																
1	Danbury, CT	Kohanza Brook Property	X	X	X	М						Х	Х				X			N/	Y	Y
1	Danbury, CT Middletown, CT	Mallory Hat Factory Peterson Oil Company	X X	X	X	M M						х		X	X		Х			X		Y
1	Middletown, CT	Portland Chemical	X	A		M	х		Х		Х	A										
	Norwich, CT	Falls Ave. Mill, Thames River				М																
	Norwich, CT	Marina	Х	Х		M															Ν	
	Chicopee, MA Chicopee, MA	Foundry w/ lead contamination Dac Hur/Hamden Steel	х			P																
	Lawrence, MA	Oxford Paper Company	X			M	х				X							X				
1	Lawrence, MA	Everett Mills	Х			М																
	Lawrence, MA	Atlantic Power	Х			М																
	Lawrence, MA Lowell, MA	Lawrence Textile Davison Street Lots	Х	_		M																
	Lowell, MA	Baseball Stadium	Х			M														X		
1	Lowell, MA	Tsongas Arena	Х			М						Х								X		
1	Lynn, MA	Beacon Chevrolet	Х			М				X		X	Х								Y	N
1	New Bedford, MA	Sites to be determined	х			I P				x		v										
	Buffalo, NY Buffalo, NY	LTV Steel hydroponic tomato Hanna Furnace/Union Ship Canal	X	X	Х	M	Х	X	Х	X	х	Х	Х	++			+			+		Y
2	Buffalo, NY	Squaw Isl. USACE dredge disposal area	Х	Х	X	M, U	Х	Х			~		Х				+		+			
2	Glen Cove, NY	Captains Cove Condominiums	Х	Х	Х	М	Х	Х	Х				Х								Y	Y
	Glen Cove, NY	Bona-Fide Ready Mix		_		P		X					X	LT	$+ \Box$		$+ \top$					Y
2	Glen Cove, NY Glen Cove, NY	A-1 Carting Gladeky Marine Salvage				P		X X					X	$\left - \right $	+ $-$		+ +		+	<u>├</u> ──		Y Y
2	Glen Cove, NY Glen Cove, NY	Gladsky Marine Salvage Hawkins Cove (Doxey)				P	-	X	-				X		+		++		+			Y
2	Ogdensburg, NY	Municipal Arena	Х	Х		M															N	
2	Ogdensburg, NY	Diamond International Site	Х	Х		М	Х	X												Х	N	Y
2	Ogdensburg, NY	Lighthouse Point	X	X		M						v	N/								N	
2	Ogdensburg, NY Yonkers, NY	Former tank farm Alexander Street Waterfront	Х	X		M M						Х	Х		+		+ +				N	
	Cape Charles, VA	Town Parcel	Х			M, C															Y	
3	Pittsburgh, PA	LTV South Side Steel works	X	Х		E		Х	Х			Х		XX	XX	X					N	N
3	Pittsburgh, PA	Washington's Landing/Herr Island parcels	Х	Х		Е															Ν	N
	Pittsburgh, PA	Washington's Landing/Herr Island parcels	Х	X		Е	Х	X	Х	X											Ν	N
3	Pittsburgh, PA	Duquesne Slag - 9 mile run Pittsburgh Tech Center	X	X	X	E							Х	X		X				X	Y G	Y N
4	Pittsburgh, PA Charleston, SC	Sites to be determined	л	Λ		I										A				Λ	0	IN
	East Point, GA	Cotton Mill waste lagoon	Х	Х		М	Х		Х												Y	N
4	Clearwater, FL	Stevenson Creek junkyard				М	Х	Х		X			Х					Х				Y
4	Jacksonville, FL East Moline, IL	Sites to be determined City landfill	х	X		I M	х	X	х	х							_				G	N
	Waukegan, IL	Madison Street properties	л	~		I	л		л	л											0	IN
	Kalamazoo, MI	Auto Ion Area, Mills Street	Х	Х		M								X		X						
5	Kalamazoo, MI	Consumers Power North				М						Х	Х									
	Kalamazoo, MI	Riverfront BRI Site (CP South) Shoreline Project - multiple properties	Х	Х		M																Y
5	Muskegon, MI St. Joseph, MI	Auto Specialties Site (parcel 1S)	Х	х	X	M				Х		Х	х									N
	St. Joseph, MI	Whirlpool Property	X	A	~	P				A		A	А	XX	X						Y	N
5	Benton Harbor, MI	Former Superior Steel				M*	Х	Х				Х	Х									N
5	Benton Harbor, MI	Malleable Site				M*		-			Х			Х		X	X		+		-	N
	Benton Harbor, MI Benton Harbor, MI	CSX Railway Site Lk MI Coll Tech Center	х	x		M* E		-									+ +		+		-	N
	Traverse City, MI	Traverse City Iron Works	X	-		M	-	1	-		1		Х					+ +	+			
5	Hennepin County, MN	Chemical Marketing Corp - StSfund				Р					Х	Х										
5	Girard, OH	Ohio Leather Company	v	v		M		1	v			v	v		$+ \Box$		$+ \top$			v		
		rEmpire Detroit Steel Mill (VCP 16.8 ac) rEmpire Detroit Steel Mill (3 parcels)	X	X		A		-	Х			Х	Х	X	+		++		+	X	-	
	Tallmadge, OH	Simcox Steel and Grinding Co.	X	^		P		1			1			++			+	+	1		-	
5	Toledo, OH	Chevron Refinery	X			P																
5	Youngstown, OH	Six mile riparian corridor				I		1												-		1
5	Youngstown, OH	34 acre industrial park 40-acre res/light commercial				I								$\left - \right $	+ $+$ $-$	-	+		+	<u>├</u>		
5	Youngstown, OH Youngstown, OH	29-acre vacant ind park		-		I		1			1			++			+	+	1		-	
	Youngstown, OH	30-acre former steel mill		1		Î		1									+					
5	Kenosha, WI	Harborpark Center - Fmr Chrysler	Х			М			Х	_			-							Х	Y	
	New Orleans, LA	Saratoga Street	X	X		M	X	X	X	X		X	X		+		+	X		├	Y	N
	New Orleans, LA New Orleans, LA	Powers Junction Hendree Court	X	X		M	X	X	X	X		X X	X	++	+		+	X		<u>├</u> ──	Y	N N
6	Shreveport, LA	Fairgrounds Parcels	X	A		M	X	^	л	л		X	л	++			++	A	-		Y	N
	Baytown, TX	~						1											1			
6		EPC - Nitrogen Benzene Transfer Station	Х			Р		1				Х										
6	Channelview, TX	Hutchison-Hayes International	X	v		P P					<u> </u>	Х	Х		+ $+$ $-$		+		+		v	NT
	Channelview, TX Channelview, TX	Zapata Offshore Property KOCH Refining Terminal	X	Х		P						X		++	+					<u> </u>	Y	N
	Corpus Christi, TX	Keeper's Locker, Inc.	X			P						X		+			+		-		1	
	Galena Park, TX	Woodhouse Terminal - Port of Houston	X			P		1			1	X										

6 Gi 6 He						Ownership	VOCs	SVOCs	PCBs	PAHs	Cl. Solv		Metals, Inorganics	Cr Pb As	s Ni Z	En FeC	N		esticides r dioxin	твт	PCP, phenols	Asbestos	Coal tar, fly ash	F.T. Use?	Sed sample?
6 Ho	alveston, TX	Tatsumi USA/Todd Shipyard Facility	X			Р																			
	alveston, TX	SPTCo Galveston Wharves Site	X			P		Х		87		37	N/												
	ouston, TX ouston, TX	Lafarge - Clinton Drive Facility Unoccupied Sandblasting/Painting Site	X X	X		P	х			X	x	Х	X												
	ouston, TX	Foster Products Corporation	X	X		P	X				X		X											Y	
	gleside, TX	Ingleside Offshore Services Property	X			P						Х													
6 Ly	nchburg, TX	Channel Shipyard, Inc.	X			Р					Х	X													
6 Pc	ort Isabel, TX	Amerada Hess Refinery	X			Р	Х					Х	Х												
	maha, NE	City Dock Board				М			X	X		X	Х												
	maha, NE	ASARCO Freedom Park Landfill	Х	Х		P M	х	X	Х	X			X	X X		Х	X		Х						Y
	maha, NE ansas City, MO	Riverfront Port Authority Park Project	Х	Х	Х	M, A	Λ	л					л												Y
	edar Rapids, IA	Meat rendering and other facilities	A	~	А	I																			
	oralville, IA	Iowa River Power Plant and Assoc. Parce	ls			I																			
9 Ri	ichmond, CA	Terminal I - Petromark	X	Х		М	Х		Х				х						Х					Y	N
	ichmond, CA	Marina Bay Parcels - WWII shipyards	X	Х		E	Х						Х												
9 R	ichmond, CA	Point Molate Naval Fuel Station	X	X		N			Х		X	X	Х											Y	
	tockton, CA	Weber Block Pacific Bell Park	X X	Х	Х	M M								v										Y	Y N
= 5 8	an Francisco, CA alls City, OR	Atlas Mill	X	+ +		M			Х	x	х		х	X				x	х			<u> </u>		N	N
10 H	arlan, OR	Old Harlan Mill	X		Х	M	Х	Х				х	X	X	X			X	X					G	Y
10 Pc	ortland, OR	Willamette Cove			-	М	-	-	Х	Х		X					Х				-	Ŷ			
10 Pc	ortland, OR	U.S. Government Moorings				U				Х			Х						Х	Х					Y
10 Po	ortland, OR	Triangle North Portland Yard/Riedel	X		Х	Р	Х		Х	Х		Х	Х							Х			_		Y
10 Pr	ortland, OR	Port of Portland Terminal 4	X	X	X	A				X		X	Х											G	Y
10 Pr	ortland, OR	GASCO/NWNG	X	X	X X	P P	X X					Х							¥7						Y
10 Pc	ortland, OR ortland, OR	Elf Atochem Portland Shipyard	X X	Х	X	A	X		Х	х		X	х		_				Х	х					Y
10 PC	ortland, OR	North Marine Drive	X		л	M			л	л		л	л						х	л					N
10 P	ortland, OR	Time Oil Company	X	X		P															Х				Y
	ortland, OR	Mobil Oil	X	X		P						X													Ŷ
10 Pc	ortland, OR	Gunderson	Х	Х		Р	Х		Х		Х	Х	Х												Y
	ortland, OR	Moody Avenue Property	X			Р			Х	Х		X		Х					Х						N
10 W	hite City, OR	Former Whetstone Landfill	X	X		M	X			X			X						Х					G	Y
10 Br	ellingham, WA	Olivine Property Roeder Avenue Landfill	X X	X X		A	X			X		X	X	X		v	X				X			Y	Y
10 Be	ellingham, WA uPont, WA	Former Du Pont Explosives Plant	X	л		A P	X	х	Х			Х	X X	X X X		X	А				X			Y	N
	eattle, WA	Lake Union Steam Plant	X		Х	P	А	~	X			X	А	X								х		Y	Y
10 Ta	acoma, WA	Thea Foss Wtwy - multiple properties				I																			
	etchican, AK	Pulp Mill	X		Х	Р	Х					X	Х											Y	Y
Тс	otals	116 Sites	76	25	18		34	22	25	22	11	39	46	8 10 5	2	3 3	6	2	13	4	3	5	3	22/5/10	31/23
17	ey																								
 		on complete for soils ion complete for groundwater tion complete for aqueous sediment	For sor Not all table to best av VOCs - SVOCs PCBs -	ne sites sites pro disting ailable i Volatile s - Semi Polychl	, these ovided uish be informa orgar -volatil lorinate	of concern contaminant or knew all o etween knowr ation on the n hic compound e organic cor ed biphenyls romatic hydro	f their cor n and sus nedia they Is npounds	taminant	s. See th ollutants,	ne Conta	minants	Y - den technol G - den tool N - den technol (Blank)	ield-portable notes known i logies at this notes known notes known logies at this) - indicates in lanation of w	application site application non-applica sites ncomplete i	of field of Geo ation of informa	probe a field poi	s only rtable t e "Too	field por tools and ol data" ta	d able for						
	- U.S. Army Corps of Er	naineers				ated Solvents							e or probable												
	Inconclusive (usually st					n hydrocarbo						Totals:													
E	- Local Economic Devel	lopment Authority	Unsp. I	Metals -	Conta	mination due	to unspe	cified me	tals																
M	* - Muncipality in proces	s of acquiring	Cr- Chi				-					Sed sa	mple? (Was	aqueous se	edimen	t sample	d at o	r around	this						
N	- Navy or Navy Base Re	ealignment and Closure Commission	Pb - Le									site?)				-				L		L			
C	- County		As - Ar										notes known							I		<u> </u>			
\vdash			Ni - Nic										notes a know									<u> </u>			
			Zn - Zir			_							- indicates i									1			
					FeCN	 Ferrous Cya 	anide						explanation o												
			Hg - M										ssible or pro	bable field	portable	e tool us	e was	not indi	cated						
			Be - Be									here.													
						ide DDT, DD	E, DDD, c	lieldrin, o	tners			Totals:	Y/N												-
				ribuytly		anal														L		L			
	PCP - Pentachlorophenol						I		<u> </u>																
1 1			1	1 1				1			1	i		1 1 1	1 1	1	- 1	т т —		1					

Table A-2. Contacts				
City	Site	Contact	Affiliation	Phone
Bridgeport, CT				202 576 7001
Danbury, CT	Jenkins Isle/Bluefish ballpark Kohanza Brook	Mr. Steve Tyliszczak Mr. Jack Kozuchowski	City of Bridgeport City Health Dept	203-576-7221 203-797-4625
Dalibuly, Cl	Mallory Hat Factory	Mr. Jack Kozuchowski	City Health Dept	203-797-4625
Middletown, CT	Peterson Oil Company	Mr. Jim Sipperlee	City Planning Dept	860-344-3425
mudietown, or	i cleisen en company	Mr. Jim Olsen	Marin Env. Services	860-345-4578
	Portland Chemical	Mr. Jim Sipperlee	City Planning Dept	860-344-3425
		Mr. Steve Holtman	Woodward & Curran	203-271-0379
Norwich, CT	Riverfront Mill, Thames River	Ms. Kelly Stackowicz	City Econ Develop	860-823-3822
	Marina	Ms. Kelly Stackowicz	City Econ Develop	860-823-3822
Chicopee, MA	Foundry w/ lead contamination	Mr. Carl Dietz	City of Chicopee	413-594-4711
-	Dac Hur/Hamden Steel	Mr. Carl Dietz	City of Chicopee	413-594-4711
Lawrence, MA	Oxford Paper Company	Ms. Kim Pisa	EPA Region 1 liaison	888-372-7341
	Everett Mills	Ms. Kim Pisa	EPA Region 1 liaison	888-372-7341
	Atlantic Power	Ms. Kim Pisa	EPA Region 1 liaison	888-372-7341
	Lawrence Textile	DEP Northeast Region	State of Massachusetts	978-661-7677
Lowell, MA	Davison Street Lots	Mrs. Carol Tucker	City Planning Dept	978-970-4274
	Baseball Stadium	Mrs. Carol Tucker	City Planning Dept	978-970-4274
	Tsongas Arena	Mrs. Carol Tucker	City Planning Dept	978-970-4274
Lynn, MA	Beacon Chevrolet	Mr. James Chow	EPA Region 1	617-918-1394
New Bedford, MA	Sites to be determined	Ms. Molly Fontaine	City of New Bedford	508-979-1485
Buffalo, NY	LTV Steel hydroponic tomato	Mr. Dennis Sutton	City Ofc of the Env	716-851-4852
	Hanna Furnace/Union Ship Canal	Mr. Dennis Sutton	City Ofc of the Env	716-851-4852
				716-879-4104
		Mr. Steve Golyski	USACE-Buffalo	x4228
		Ma las Oisesbuis	Oite Dublic Marke	740 054 5000
	Squaw Isl. USACE dredge disposal area	Mr. Joe Glambria	City Public Works	716-851-5636
Glen Cove, NY	Containe Coule Condeminiume	Mr. Dobort Poprubi	Foon Dovelon Agonov	516 676 1605 v100
	Captains Cove Condominiums	Mr. Robert Benrubi	Econ Develop Agency	516-676-1625 x100
	Bona-Fide Ready Mix	Mr. Robert Benrubi	Econ Develop Agency	516-676-1625 x100
	Bolla-Flue Ready Mix		Econ Develop Agency	510-070-1025 x100
	A-1 Carting	Mr. Robert Benrubi	Econ Develop Agency	516-676-1625 x100
	A-1 Carting	MI. NODELL DELLUDI	LCOIL Develop Agency	510-070-1025 x100
	Gladsky Marine Salvage	Mr. Robert Benrubi	Econ Develop Agency	516-676-1625 x100
		Mil. Hobert Defindor	Econ Develop / geney	010 070 1020 X100
	Hawkins Cove (Doxey)	Mr. Robert Benrubi	Econ Develop Agency	516-676-1625 x100
Ogdensburg, NY	Municipal Arena	Mr. Martin Murphy	City Planning Dept	315-393-7150
- 3 3,			- · · · · · · · · · · · · · · · · · · ·	
		Mr. John Blaum	Camp,Dresser&McKee	518-482-3000
			•	
	Diamond International Site	Mr. John Blaum	Camp,Dresser&McKee	518-482-3000
		Mr. John Bloum	Camp,Dresser&McKee	518-482-3000
	Lighthouse Point	Mr. John Blaum	Camp, Diesser awerkee	
	Lighthouse Point		Camp, Dresser a workee	
	Former tank farm	Mr. John Blaum	Camp,Dresser&McKee	518-482-3000
	Former tank farm Alexander Street Waterfront			
Yonkers, NY Cape Charles/Northamp	Former tank farm Alexander Street Waterfront	Mr. John Blaum	Camp,Dresser&McKee	518-482-3000
	Former tank farm Alexander Street Waterfront ton	Mr. John Blaum Ms. Chelsea Albucher	Camp,Dresser&McKee EPA Region 2	518-482-3000 212-637-4360
Cape Charles/Northamp County, VA	Former tank farm Alexander Street Waterfront ton Town Parcel	Mr. John Blaum Ms. Chelsea Albucher Mrs. Josie Matsinger	Camp,Dresser&McKee EPA Region 2 EPA Region 3	518-482-3000 212-637-4360 215-814-3132
Cape Charles/Northamp County, VA	Former tank farm Alexander Street Waterfront ton	Mr. John Blaum Ms. Chelsea Albucher	Camp,Dresser&McKee EPA Region 2	518-482-3000 212-637-4360
Cape Charles/Northamp	Former tank farm Alexander Street Waterfront ton Town Parcel	Mr. John Blaum Ms. Chelsea Albucher Mrs. Josie Matsinger	Camp,Dresser&McKee EPA Region 2 EPA Region 3 Carneige-Mellon/TBC	518-482-3000 212-637-4360 215-814-3132
Cape Charles/Northamp County, VA	Former tank farm Alexander Street Waterfront ton Town Parcel	Mr. John Blaum Ms. Chelsea Albucher Mrs. Josie Matsinger Dr. Deborah Lange	Camp,Dresser&McKee EPA Region 2 EPA Region 3 Carneige-Mellon/TBC Civil and Environmental	518-482-3000 212-637-4360 215-814-3132 412-268-7121
Cape Charles/Northamp County, VA	Former tank farm Alexander Street Waterfront ton Town Parcel LTV South Side Steel works	Mr. John Blaum Ms. Chelsea Albucher Mrs. Josie Matsinger	Camp,Dresser&McKee EPA Region 2 EPA Region 3 Carneige-Mellon/TBC	518-482-3000 212-637-4360 215-814-3132
Cape Charles/Northamp County, VA	Former tank farm Alexander Street Waterfront ton Town Parcel LTV South Side Steel works Washington's Landing/Herr Island	Mr. John Blaum Ms. Chelsea Albucher Mrs. Josie Matsinger Dr. Deborah Lange Mr. Jim Nairn	Camp,Dresser&McKee EPA Region 2 EPA Region 3 Carneige-Mellon/TBC Civil and Environmental Consultants	518-482-3000 212-637-4360 215-814-3132 412-268-7121 800-365-2324
Cape Charles/Northamp County, VA	Former tank farm Alexander Street Waterfront ton Town Parcel LTV South Side Steel works	Mr. John Blaum Ms. Chelsea Albucher Mrs. Josie Matsinger Dr. Deborah Lange Mr. Jim Nairn Dr. Deborah Lange	Camp,Dresser&McKee EPA Region 2 EPA Region 3 Carneige-Mellon/TBC Civil and Environmental Consultants Carneige-Mellon/TBC	518-482-3000 212-637-4360 215-814-3132 412-268-7121 800-365-2324 412-268-7121
Cape Charles/Northamp County, VA	Former tank farm Alexander Street Waterfront ton Town Parcel LTV South Side Steel works Washington's Landing/Herr Island parcels 1, 2a, 2b, 3, 4, 5, 6, 7, 8	Mr. John Blaum Ms. Chelsea Albucher Mrs. Josie Matsinger Dr. Deborah Lange Mr. Jim Nairn	Camp,Dresser&McKee EPA Region 2 EPA Region 3 Carneige-Mellon/TBC Civil and Environmental Consultants	518-482-3000 212-637-4360 215-814-3132 412-268-7121 800-365-2324
Cape Charles/Northamp County, VA	Former tank farm Alexander Street Waterfront ton Town Parcel LTV South Side Steel works Washington's Landing/Herr Island parcels 1, 2a, 2b, 3, 4, 5, 6, 7, 8 Washington's Landing/Herr Island	Mr. John Blaum Ms. Chelsea Albucher Mrs. Josie Matsinger Dr. Deborah Lange Mr. Jim Nairn Dr. Deborah Lange ICF-Kaiser	Camp,Dresser&McKee EPA Region 2 EPA Region 3 Carneige-Mellon/TBC Civil and Environmental Consultants Carneige-Mellon/TBC Pittsburgh, PA	518-482-3000 212-637-4360 215-814-3132 412-268-7121 800-365-2324 412-268-7121 412-497-2000
Cape Charles/Northamp County, VA	Former tank farm Alexander Street Waterfront ton Town Parcel LTV South Side Steel works Washington's Landing/Herr Island parcels 1, 2a, 2b, 3, 4, 5, 6, 7, 8	Mr. John Blaum Ms. Chelsea Albucher Mrs. Josie Matsinger Dr. Deborah Lange Mr. Jim Nairn Dr. Deborah Lange ICF-Kaiser Dr. Deborah Lange	Camp,Dresser&McKee EPA Region 2 EPA Region 3 Carneige-Mellon/TBC Civil and Environmental Consultants Carneige-Mellon/TBC Pittsburgh, PA Carneige-Mellon/TBC	518-482-3000 212-637-4360 215-814-3132 412-268-7121 800-365-2324 412-268-7121 412-497-2000 412-268-7121
Cape Charles/Northamp County, VA	Former tank farm Alexander Street Waterfront ton Town Parcel LTV South Side Steel works Washington's Landing/Herr Island parcels 1, 2a, 2b, 3, 4, 5, 6, 7, 8 Washington's Landing/Herr Island parcels 10, 11south, 12	Mr. John Blaum Ms. Chelsea Albucher Mrs. Josie Matsinger Dr. Deborah Lange Mr. Jim Nairn Dr. Deborah Lange ICF-Kaiser Dr. Deborah Lange GAI Consultants	Camp,Dresser&McKee EPA Region 2 EPA Region 3 Carneige-Mellon/TBC Civil and Environmental Consultants Carneige-Mellon/TBC Pittsburgh, PA Carneige-Mellon/TBC Monroeville, PA	518-482-3000 212-637-4360 215-814-3132 412-268-7121 800-365-2324 412-268-7121 412-497-2000 412-268-7121 412-856-6400
Cape Charles/Northamp County, VA	Former tank farm Alexander Street Waterfront ton Town Parcel LTV South Side Steel works Washington's Landing/Herr Island parcels 1, 2a, 2b, 3, 4, 5, 6, 7, 8 Washington's Landing/Herr Island parcels 10, 11south, 12 Duquesne Slag - 9 mile run	Mr. John Blaum Ms. Chelsea Albucher Mrs. Josie Matsinger Dr. Deborah Lange Mr. Jim Nairn Dr. Deborah Lange ICF-Kaiser Dr. Deborah Lange GAI Consultants Dr. Deborah Lange	Camp,Dresser&McKee EPA Region 2 EPA Region 3 Carneige-Mellon/TBC Civil and Environmental Consultants Carneige-Mellon/TBC Pittsburgh, PA Carneige-Mellon/TBC Monroeville, PA Carneige-Mellon/TBC	518-482-3000 212-637-4360 215-814-3132 412-268-7121 800-365-2324 412-268-7121 412-497-2000 412-268-7121 412-856-6400 412-268-7121
Cape Charles/Northamp County, VA Pittsburgh, PA	Former tank farm Alexander Street Waterfront ton Town Parcel LTV South Side Steel works Washington's Landing/Herr Island parcels 1, 2a, 2b, 3, 4, 5, 6, 7, 8 Washington's Landing/Herr Island parcels 10, 11south, 12 Duquesne Slag - 9 mile run Pittsburgh Tech Center	Mr. John Blaum Ms. Chelsea Albucher Mrs. Josie Matsinger Dr. Deborah Lange Mr. Jim Nairn Dr. Deborah Lange ICF-Kaiser Dr. Deborah Lange GAI Consultants Dr. Deborah Lange Dr. Deborah Lange Dr. Deborah Lange	Camp,Dresser&McKee EPA Region 2 EPA Region 3 Carneige-Mellon/TBC Civil and Environmental Consultants Carneige-Mellon/TBC Pittsburgh, PA Carneige-Mellon/TBC Monroeville, PA Carneige-Mellon/TBC Carneige-Mellon/TBC	518-482-3000 212-637-4360 215-814-3132 412-268-7121 800-365-2324 412-268-7121 412-497-2000 412-268-7121 412-856-6400 412-268-7121
Cape Charles/Northamp County, VA	Former tank farm Alexander Street Waterfront ton Town Parcel LTV South Side Steel works Washington's Landing/Herr Island parcels 1, 2a, 2b, 3, 4, 5, 6, 7, 8 Washington's Landing/Herr Island parcels 10, 11south, 12 Duquesne Slag - 9 mile run	Mr. John Blaum Ms. Chelsea Albucher Mrs. Josie Matsinger Dr. Deborah Lange Mr. Jim Nairn Dr. Deborah Lange ICF-Kaiser Dr. Deborah Lange GAI Consultants Dr. Deborah Lange	Camp,Dresser&McKee EPA Region 2 EPA Region 3 Carneige-Mellon/TBC Civil and Environmental Consultants Carneige-Mellon/TBC Pittsburgh, PA Carneige-Mellon/TBC Monroeville, PA Carneige-Mellon/TBC	518-482-3000 212-637-4360 215-814-3132 412-268-7121 800-365-2324 412-268-7121 412-497-2000 412-268-7121 412-856-6400 412-268-7121

Clearwater, FL	Stevenson Creek junkyard	Mr. Miles Ballogg	City of Clearwater	727-562-4023
Jacksonville, FL	Sites to be determined	Mrs. Beverly Williams	EPA Region 4	404-562-8493
East Moline, IL	City landfill	Mrs. Jane Neumann	EPA Region 5	312-353-2000
Waukegan, IL	Madison Street properties	Mrs. Jan Pels	EPA Region 5	312-886-3009
Kalamazoo, MI			Ŭ	
	Auto Ion Area, Mills Street	Mr. Chad Howell	Econ Dev and Planning	616-337-8044
	Consumers Power North	Mr. Chad Howell	Econ Dev and Planning	616-337-8044
Muskegon, MI	Riverfront BRI Site (CP South)	Mr. Chad Howell	Econ Dev and Planning	616-337-8044
0	Shoreline Project - multiple properties	Mr. Scott Miller	Superior Environmental	616-677-5255
St. Joseph, MI	All DEQ-WMD or voluntary CMI	Contacts for all sites	Contacts for all sites	Contacts for all
•	Auto Specialties Site	Ms. Lorrie Thomas	DEQ-Plainville Office	616-692-2688
	Whirlpool Property	Mrs. Keary Cragan	EPA Region 5	313-353-5669
	Former Superior Steel	Mr. Evan LeDuc	Cornerstone Alliance	616-925-6100 x212
		Mr. Dale Corsi -		
	Malleable Site	Malleable only	Snell Environmental Gp	517-374-6800
	CSX Railway Site			
Traverse City, MI	Traverse City Iron Works	Mr. Randy Smith	Traverse Group, Inc	734-747-9300
Hennepin County, MN	Chemical Marketing Corp - StSfund	Mrs. Catherine Geisler- Kisch	Hennepin County	612-348-4949
		Mr. Dan Dickel	City of Chanhassen	612-472-7536
Girard, OH	Ohio Leather Company	Ms. Trish Nuskievicz	Trumbull Cty Planning	330-545-3879
Southern Ohio Port Authority, OH	Empire Detroit Steel Mill	Mr. Ross Powers	EPA Region 5	734-692-7681
Tallmadge, OH	Simcox Steel and Grinding Co.	Ms. Gerri Cauley	Ohio VAP	614-644-2924
Toledo, OH	Chevron Refinery	Ms. Gerri Cauley	Ohio VAP	614-644-2924
Youngstown, OH	Six mile riparian corridor		Economic Development	
	34 acre industrial park	Brownfields Coordinator	Economic Development	330-744-1708
	40-acre res/light commercial	Brownfields Coordinator	Economic Development	330-744-1708
	29-acre vacant ind park	Brownfields Coordinator	Economic Development	330-744-1708
	30-acre former steel mill	Brownfields Coordinator	Economic Development	330-744-1708
Kenosha, WI	Harborpark Center - Fmr Chrysler	Mr. Mick Warner	RMT, Inc. (sediments)	608-662-5243
New Orleans, LA	Saratoga Street	Mrs. Monica Smith	EPA Region 6	214-665-6780
,	Powers Junction	Mrs. Monica Smith	EPA Region 6	214-665-6780
	Hendree Court	Mrs. Monica Smith	EPA Region 6	214-665-6780
Shreveport, LA	Fairgrounds parcels	Dr. Roy Dowling	ALTEC Environmental	888-772-5832
Baytown, TX	EPC - Nitrogen Benzene Transfer Station	Mr. Peter Wehner	TNRCC	512-239-4133
	(VCP ID 593)	Mr. Brian Magruder	Exxon Pipeline Co.	713-656-2190
Channelview, TX	Hutchison-Hayes International	Mr. Peter Wehner	TNRCC	512-239-4133
	(VCP ID 387)	Ms. Lisa Edwards	Hutchison-Hayes	619-544-5242
			Harding Lawson	
		Mr. Steve Neely	Associates	713-974-9611
	Zapata Offshore Property	Ms. Pat Fontenot	TNRCC	512-239-2132
	(VCP ID 489)	Mr. Keith Van Hook	EMCON	713-861-6877
	KOCH Refining Terminal	Mr. Richard Scharlach	TNRCC	512-239-1787
	(VCP ID 574)	Mr. Mark Aebi	Koch Refining Co.	316-828-6304
			Finch Energy & Env.	
		Mr. Allen Walzel	Services	512-592-9810
Corpus Christi, TX	Keeper's Locker, Inc.	Mr. Raymond Hillis	TNRCC	512-239-1096
oorpus onnau, TA	(VCP ID 556)	Mr. Jack Smitherman	Everest Environmental	512-883-2831
Galena Park, TX		MI. Odok Officielian		012-000-2001
Galella Falk, IA	Woodbouse Terminal Port of Houston	Mr. Byron J. Ellipoton	TNRCC	512-220-2252
	Woodhouse Terminal - Port of Houston	Mr. Byron J. Ellington	TNRCC Port of Houston	512-239-2253
	(VCP ID 162)	Ms. Laura Fiffick	Port of Houston	713-670-2438
Oshusatan TV	Tataumi LIOA /Tadd Obiescend Faailii	Mr. Paul Stephen	ERM-Southwest	281-579-8999
Galveston, TX	Tatsumi USA/Todd Shipyard Facility	Mr. Byron J. Ellington	TNRCC	512-239-2253
	(VCP ID 330)	Mr. Mark Urback	Lanier and Associates	504-895-0368
	SPTCo Galveston Wharves Site	Mr. Otu Ekpo-Otu	TNRCC	512-239-2445
	(VCP ID 977)	Mr. Peter J. Gagnon	ERM-Southwest	281-579-8999
Houston, TX	Lafarge - Clinton Drive Facility	Mr. Byron J. Ellington	TNRCC	512-239-2253

	(VCP ID 315)	Mr. William Voshell	Lafarge	810-948-1201
		Mr. Steve Haverl	Brown and Caldwell	303-750-3983
	Unoccupied Sandblasting/Painting Site	Ms. Pat Fontenot	TNRCC	512-239-2132
	g		Fairfield Financial	
	(VCP ID 401)	Mr. J. Rick Renshaw	Group, Inc.	713-871-2080
	Foster Products Corporation (ID 989)	Mr. Peter Wehner	TNRCC	512-239-4133
Ingleside, TX	Ingleside Offshore Services Property	Mr. Raymond Hillis	TNRCC	512-239-1096
	(VCP ID 488)	Mr. Jack Smitherman	Everest Environmental	512-883-2831
Lynchburg, TX	Channel Shipyard, Inc.	Ms. Diane Coker	TNRCC	512-239-4670
	(VCP ID 317)	Mr. Troy Mefferd	Geo-Basics	318-433-8300
Port Isabel, TX	Amerada Hess Refinery	Ms. Phyllis Primrose	TNRCC	512-239-0730
	(VCP ID 483)	Mr. Stephen Freeman	Amerada Hess	713-609-5955
Omaha, NE	City Dock Board	Mrs. Susan Klein	EPA Region 7	913-551-7786
	ASARCO	Mrs. Susan Klein	EPA Region 7	913-551-7786
	Freedom Park Landfill	Mrs. Susan Klein	EPA Region 7	913-551-7786
Kansas City, MO	Riverfront Port Authority Park Project	Mrs. Debi Morey	EPA Region 7	913-551-7593
Cedar Rapids, IA	Meat rendering and other facilities	Mr. Jim Halverson	City Development	319-286-5045
Coralville, IA	Iowa River Power Plant/Assoc. Parcels	Brownfields Coordinator	City of Coralville	319-351-9069
Richmond, CA	Terminal I - Petromark	Mr. Wally Woo	EPA Region 9	415-744-1207
		Mr. Kent Kitchingman	EPA Region 9	510-620-6704
	Marina Bay - WWII shipyards	Mr. Kent Kitchingman	EPA Region 9	510-620-6704
	Point Molate Naval Fuel Station	Mr. Ken Spielman	US Navy	650-244-2539
Stockton, CA	Weber Block	Mr. Tom Mix	EPA Region 9	415-744-2378
-		Mr. Jim Bradford	Black and Veatch	925-246-8000
San Francisco, CA	Pacific Bell Park	Public Relations	CalEPA DTSC	916-322-0476
Falls City, OR	Atlas Mill	Mr. Gil Wilstar	Oregon DEQ-Portland	503-229-5512
Harlan, OR	Old Harlan Mill	Mr. Gil Wilstar	Oregon DEQ-Portland	503-229-5512
Portland, OR		Contacts for all sites	Contacts for all sites	Contacts for all
	Willamette Cove	Mr. Chip Humphrey	EPA Region 10	503-326-2678
	U.S. Government Moorings	Mr. Mike Rosen	ODEQ Portland Sed.	503-229-6712
	Triangle North Portland Yard/Riedel	Mr. Doug MacCourt	Private Sector	503-226-1191
	Port of Portland Terminal 4			
	GASCO/NWNG			
	Elf Atochem			
	Portland Shipyard			
	North Marine Drive			
	North Marine Drive Time Oil Company			
	North Marine Drive Time Oil Company Mobil Oil			
	North Marine Drive Time Oil Company Mobil Oil Gunderson			
	North Marine Drive Time Oil Company Mobil Oil	Mr. Ken Novack	Schnitzer Corporation	503-224-9900
White City, OR	North Marine Drive Time Oil Company Mobil Oil Gunderson Moody Avenue Property			
	North Marine Drive Time Oil Company Mobil Oil Gunderson Moody Avenue Property Former Whetstone Landfill	Ms. Claudia Johansen	Oregon DEQ-Medford	541-776-6010 x228
White City, OR Bellingham, WA	North Marine Drive Time Oil Company Mobil Oil Gunderson Moody Avenue Property Former Whetstone Landfill Roeder Avenue Landfill	Ms. Claudia Johansen Mr. Mike Stoner	Oregon DEQ-Medford Port of Bellingham	541-776-6010 x228 360-676-2500
Bellingham, WA	North Marine Drive Time Oil Company Mobil Oil Gunderson Moody Avenue Property Former Whetstone Landfill Roeder Avenue Landfill Olivine Property	Ms. Claudia Johansen Mr. Mike Stoner Mr. Mike Stoner	Oregon DEQ-Medford Port of Bellingham Port of Bellingham	541-776-6010 x228 360-676-2500 360-676-2500
Bellingham, WA DuPont, WA	North Marine Drive Time Oil Company Mobil Oil Gunderson Moody Avenue Property Former Whetstone Landfill Roeder Avenue Landfill Olivine Property Former Du Pont Explosives Plant	Ms. Claudia Johansen Mr. Mike Stoner Mr. Mike Stoner Mr. Doug Hillman	Oregon DEQ-Medford Port of Bellingham Port of Bellingham Hart Crowser	541-776-6010 x228 360-676-2500 360-676-2500 800-858-9530
Bellingham, WA DuPont, WA Seattle, WA	North Marine Drive Time Oil Company Mobil Oil Gunderson Moody Avenue Property Former Whetstone Landfill Roeder Avenue Landfill Olivine Property Former Du Pont Explosives Plant Lake Union Steam Plant	Ms. Claudia Johansen Mr. Mike Stoner Mr. Mike Stoner Mr. Doug Hillman Mr. Chuck Whittlesey	Oregon DEQ-Medford Port of Bellingham Port of Bellingham Hart Crowser Hart Crowser	541-776-6010 x228 360-676-2500 360-676-2500 800-858-9530 800-858-9530
Bellingham, WA DuPont, WA Seattle, WA Tacoma, WA	North Marine Drive Time Oil Company Mobil Oil Gunderson Moody Avenue Property Former Whetstone Landfill Roeder Avenue Landfill Olivine Property Former Du Pont Explosives Plant Lake Union Steam Plant Thea Foss - multiple properties	Ms. Claudia Johansen Mr. Mike Stoner Mr. Mike Stoner Mr. Doug Hillman Mr. Chuck Whittlesey Mr. Charlie Solverson	Oregon DEQ-Medford Port of Bellingham Port of Bellingham Hart Crowser Hart Crowser City of Tacoma	541-776-6010 x228 360-676-2500 360-676-2500 800-858-9530 800-858-9530 253-591-5017
Bellingham, WA DuPont, WA Seattle, WA	North Marine Drive Time Oil Company Mobil Oil Gunderson Moody Avenue Property Former Whetstone Landfill Roeder Avenue Landfill Olivine Property Former Du Pont Explosives Plant Lake Union Steam Plant	Ms. Claudia Johansen Mr. Mike Stoner Mr. Mike Stoner Mr. Doug Hillman Mr. Chuck Whittlesey	Oregon DEQ-Medford Port of Bellingham Port of Bellingham Hart Crowser Hart Crowser	541-776-6010 x228 360-676-2500 360-676-2500 800-858-9530 800-858-9530
Bellingham, WA DuPont, WA Seattle, WA Tacoma, WA	North Marine Drive Time Oil Company Mobil Oil Gunderson Moody Avenue Property Former Whetstone Landfill Roeder Avenue Landfill Olivine Property Former Du Pont Explosives Plant Lake Union Steam Plant Thea Foss - multiple properties	Ms. Claudia Johansen Mr. Mike Stoner Mr. Mike Stoner Mr. Doug Hillman Mr. Chuck Whittlesey Mr. Charlie Solverson	Oregon DEQ-Medford Port of Bellingham Port of Bellingham Hart Crowser Hart Crowser City of Tacoma	541-776-6010 x228 360-676-2500 360-676-2500 800-858-9530 800-858-9530 253-591-5017
Bellingham, WA DuPont, WA Seattle, WA Tacoma, WA Ketchikan, AK Other Contacts	North Marine Drive Time Oil Company Mobil Oil Gunderson Moody Avenue Property Former Whetstone Landfill Roeder Avenue Landfill Olivine Property Former Du Pont Explosives Plant Lake Union Steam Plant Thea Foss - multiple properties Pulp Mill	Ms. Claudia Johansen Mr. Mike Stoner Mr. Mike Stoner Mr. Doug Hillman Mr. Chuck Whittlesey Mr. Charlie Solverson Ms. Marcia Combes Name	Oregon DEQ-Medford Port of Bellingham Port of Bellingham Hart Crowser Hart Crowser City of Tacoma EPA Region 10 AK Affiliation	541-776-6010 x228 360-676-2500 360-676-2500 800-858-9530 800-858-9530 253-591-5017 206-553-1352 Phone
Bellingham, WA DuPont, WA Seattle, WA Tacoma, WA Ketchikan, AK Other Contacts AMS Samplers	North Marine Drive Time Oil Company Mobil Oil Gunderson Moody Avenue Property Former Whetstone Landfill Roeder Avenue Landfill Olivine Property Former Du Pont Explosives Plant Lake Union Steam Plant Thea Foss - multiple properties Pulp Mill Purpose New sediment sampler, ETV program	Ms. Claudia Johansen Mr. Mike Stoner Mr. Mike Stoner Mr. Doug Hillman Mr. Chuck Whittlesey Mr. Charlie Solverson Ms. Marcia Combes Name Mr. Brian Anderson	Oregon DEQ-Medford Port of Bellingham Port of Bellingham Hart Crowser Hart Crowser City of Tacoma EPA Region 10 AK Affiliation Art's Manf. And Supply	541-776-6010 x228 360-676-2500 360-676-2500 800-858-9530 253-591-5017 206-553-1352 Phone 608-643-4913
Bellingham, WA DuPont, WA Seattle, WA Tacoma, WA Ketchikan, AK Other Contacts AMS Samplers SITE Program	North Marine Drive Time Oil Company Mobil Oil Gunderson Moody Avenue Property Former Whetstone Landfill Roeder Avenue Landfill Olivine Property Former Du Pont Explosives Plant Lake Union Steam Plant Thea Foss - multiple properties Pulp Mill Purpose New sediment sampler, ETV program Verification of sed tech for Superfund	Ms. Claudia Johansen Mr. Mike Stoner Mr. Mike Stoner Mr. Doug Hillman Mr. Chuck Whittlesey Mr. Charlie Solverson Ms. Marcia Combes Name Mr. Brian Anderson Dr. Stephen Billets	Oregon DEQ-Medford Port of Bellingham Port of Bellingham Hart Crowser Hart Crowser City of Tacoma EPA Region 10 AK Affiliation Art's Manf. And Supply US-EPA NERL	541-776-6010 x228 360-676-2500 360-676-2500 800-858-9530 253-591-5017 206-553-1352 Phone 608-643-4913 702-798-2232
Bellingham, WA DuPont, WA Seattle, WA Tacoma, WA Ketchikan, AK Other Contacts AMS Samplers SITE Program SITE Program	North Marine Drive Time Oil Company Mobil Oil Gunderson Moody Avenue Property Former Whetstone Landfill Roeder Avenue Landfill Olivine Property Former Du Pont Explosives Plant Lake Union Steam Plant Thea Foss - multiple properties Pulp Mill Purpose New sediment sampler, ETV program Verification of sed tech for Superfund Verification of sed tech for Superfund	Ms. Claudia Johansen Mr. Mike Stoner Mr. Mike Stoner Mr. Doug Hillman Mr. Chuck Whittlesey Mr. Charlie Solverson Ms. Marcia Combes Name Mr. Brian Anderson Dr. Stephen Billets Dr. Brian Schumacher	Oregon DEQ-Medford Port of Bellingham Port of Bellingham Hart Crowser Hart Crowser City of Tacoma EPA Region 10 AK Affiliation Art's Manf. And Supply US-EPA NERL US-EPA NERL	541-776-6010 x228 360-676-2500 360-676-2500 800-858-9530 253-591-5017 206-553-1352 Phone 608-643-4913 702-798-2232 702-798-2242
Bellingham, WA DuPont, WA Seattle, WA Tacoma, WA Ketchikan, AK Other Contacts AMS Samplers SITE Program SITE Program SW 846 Revisions	North Marine Drive Time Oil Company Mobil Oil Gunderson Moody Avenue Property Former Whetstone Landfill Roeder Avenue Landfill Olivine Property Former Du Pont Explosives Plant Lake Union Steam Plant Thea Foss - multiple properties Pulp Mill Purpose New sediment sampler, ETV program Verification of sed tech for Superfund Verification of sed tech for Superfund Impact of federal guidance, changes	Ms. Claudia Johansen Mr. Mike Stoner Mr. Mike Stoner Mr. Doug Hillman Mr. Chuck Whittlesey Mr. Charlie Solverson Ms. Marcia Combes Name Mr. Brian Anderson Dr. Stephen Billets Dr. Brian Schumacher Mr. Ollie Fordham	Oregon DEQ-Medford Port of Bellingham Port of Bellingham Hart Crowser Hart Crowser City of Tacoma EPA Region 10 AK Affiliation Art's Manf. And Supply US-EPA NERL US-EPA NERL US-EPA OSW	541-776-6010 x228 360-676-2500 360-676-2500 800-858-9530 253-591-5017 206-553-1352 Phone 608-643-4913 702-798-2232 702-798-2242 703-308-0493
Bellingham, WA DuPont, WA Seattle, WA Tacoma, WA Ketchikan, AK Other Contacts AMS Samplers SITE Program SITE Program SITE Program SW 846 Revisions ORD Brownfields Work	North Marine Drive Time Oil Company Mobil Oil Gunderson Moody Avenue Property Former Whetstone Landfill Roeder Avenue Landfill Olivine Property Former Du Pont Explosives Plant Lake Union Steam Plant Thea Foss - multiple properties Pulp Mill Purpose New sediment sampler, ETV program Verification of sed tech for Superfund Verification of sed tech for Superfund Impact of federal guidance, changes Site specific bfield and cost reports	Ms. Claudia Johansen Mr. Mike Stoner Mr. Mike Stoner Mr. Doug Hillman Mr. Chuck Whittlesey Mr. Charlie Solverson Ms. Marcia Combes Name Mr. Brian Anderson Dr. Stephen Billets Dr. Brian Schumacher Mr. Ollie Fordham Mrs. Joan Colson	Oregon DEQ-Medford Port of Bellingham Port of Bellingham Hart Crowser Hart Crowser City of Tacoma EPA Region 10 AK Affiliation Art's Manf. And Supply US-EPA NERL US-EPA NERL US-EPA OSW US-EPA ORD	541-776-6010 x228 360-676-2500 360-676-2500 800-858-9530 800-858-9530 253-591-5017 206-553-1352 Phone 608-643-4913 702-798-2232 702-798-2232 702-798-2242 703-308-0493 513-569-7501
Bellingham, WA DuPont, WA Seattle, WA Tacoma, WA Ketchikan, AK Other Contacts AMS Samplers SITE Program SITE Program SITE Program SW 846 Revisions ORD Brownfields Work Amer Assoc of Port Auth	North Marine Drive Time Oil Company Mobil Oil Gunderson Moody Avenue Property Former Whetstone Landfill Olivine Property Former Du Pont Explosives Plant Lake Union Steam Plant Thea Foss - multiple properties Pulp Mill Verification of sed tech for Superfund Verification of sed tech for Superfund Impact of federal guidance, changes Site specific bfield and cost reports Brownfield work conducted by P.Auth	Ms. Claudia Johansen Mr. Mike Stoner Mr. Mike Stoner Mr. Doug Hillman Mr. Chuck Whittlesey Mr. Charlie Solverson Ms. Marcia Combes Name Mr. Brian Anderson Dr. Stephen Billets Dr. Brian Schumacher Mr. Ollie Fordham Mrs. Joan Colson Mr. Tom Chase	Oregon DEQ-Medford Port of Bellingham Port of Bellingham Hart Crowser Hart Crowser City of Tacoma EPA Region 10 AK Affiliation Art's Manf. And Supply US-EPA NERL US-EPA NERL US-EPA OSW US-EPA ORD AAPA	541-776-6010 x228 360-676-2500 360-676-2500 800-858-9530 253-591-5017 206-553-1352 Phone 608-643-4913 702-798-2232 702-798-2232 702-798-2242 703-308-0493 513-569-7501 703-706-4715
Bellingham, WA DuPont, WA Seattle, WA Tacoma, WA Ketchikan, AK Other Contacts AMS Samplers SITE Program SITE Program SITE Program SW 846 Revisions ORD Brownfields Work Amer Assoc of Port Auth Brownfields Initiative	North Marine Drive Time Oil Company Mobil Oil Gunderson Moody Avenue Property Former Whetstone Landfill Roeder Avenue Landfill Olivine Property Former Du Pont Explosives Plant Lake Union Steam Plant Thea Foss - multiple properties Pulp Mill Purpose New sediment sampler, ETV program Verification of sed tech for Superfund Verification of sed tech for Superfund Impact of federal guidance, changes Site specific bfield and cost reports Brownfield work conducted by P.Auth General overview of bfields and ?s	Ms. Claudia Johansen Mr. Mike Stoner Mr. Mike Stoner Mr. Doug Hillman Mr. Chuck Whittlesey Mr. Charlie Solverson Ms. Marcia Combes Name Mr. Brian Anderson Dr. Stephen Billets Dr. Brian Schumacher Mr. Ollie Fordham Mrs. Joan Colson Mr. Tom Chase Mr. Andrew Kreider	Oregon DEQ-Medford Port of Bellingham Port of Bellingham Hart Crowser Hart Crowser City of Tacoma EPA Region 10 AK Affiliation Art's Manf. And Supply US-EPA NERL US-EPA NERL US-EPA OSW US-EPA ORD AAPA US-EPA OSPS	541-776-6010 x228 360-676-2500 360-676-2500 800-858-9530 253-591-5017 206-553-1352 Phone 608-643-4913 702-798-2232 702-798-2232 702-798-2242 703-308-0493 513-569-7501 703-706-4715 202-260-9192
Bellingham, WA DuPont, WA Seattle, WA Tacoma, WA Ketchikan, AK Other Contacts AMS Samplers SITE Program SITE Program SW 846 Revisions ORD Brownfields Work Amer Assoc of Port Auth Brownfields Initiative Brownfields Initiative	North Marine Drive Time Oil Company Mobil Oil Gunderson Moody Avenue Property Former Whetstone Landfill Roeder Avenue Landfill Olivine Property Former Du Pont Explosives Plant Lake Union Steam Plant Thea Foss - multiple properties Pulp Mill Purpose New sediment sampler, ETV program Verification of sed tech for Superfund Verification of sed tech for Superfund Impact of federal guidance, changes Site specific bfield and cost reports Brownfield work conducted by P.Auth General overview of bfields and ?s Revolving Loan Fund	Ms. Claudia Johansen Mr. Mike Stoner Mr. Mike Stoner Mr. Doug Hillman Mr. Chuck Whittlesey Mr. Charlie Solverson Ms. Marcia Combes Name Mr. Brian Anderson Dr. Stephen Billets Dr. Brian Schumacher Mr. Ollie Fordham Mrs. Joan Colson Mr. Tom Chase Mr. Andrew Kreider Ms. Jennifer Millet	Oregon DEQ-Medford Port of Bellingham Port of Bellingham Hart Crowser Hart Crowser City of Tacoma EPA Region 10 AK Affiliation Art's Manf. And Supply US-EPA NERL US-EPA NERL US-EPA OSW US-EPA OSD AAPA US-EPA OSPS US-EPA OSPS	541-776-6010 x228 360-676-2500 360-676-2500 800-858-9530 253-591-5017 206-553-1352 Phone 608-643-4913 702-798-2232 702-798-2232 702-798-2242 703-308-0493 513-569-7501 703-706-4715 202-260-9192 202-260-6454
Bellingham, WA DuPont, WA Seattle, WA Tacoma, WA Ketchikan, AK Other Contacts AMS Samplers SITE Program SITE Program SW 846 Revisions ORD Brownfields Work Amer Assoc of Port Auth Brownfields Initiative Brownfields Initiative Market Obstacles to tech	North Marine Drive Time Oil Company Mobil Oil Gunderson Moody Avenue Property Former Whetstone Landfill Roeder Avenue Landfill Olivine Property Former Du Pont Explosives Plant Lake Union Steam Plant Thea Foss - multiple properties Pulp Mill Purpose New sediment sampler, ETV program Verification of sed tech for Superfund Verification of sed tech for Superfund Impact of federal guidance, changes Site specific bfield and cost reports Brownfield work conducted by P.Auth General overview of bfields and ?s Revolving Loan Fund Identify tech transfer and vendor probs	Ms. Claudia Johansen Mr. Mike Stoner Mr. Mike Stoner Mr. Doug Hillman Mr. Chuck Whittlesey Mr. Charlie Solverson Ms. Marcia Combes Name Mr. Brian Anderson Dr. Brian Anderson Dr. Stephen Billets Dr. Brian Schumacher Mr. Olie Fordham Mrs. Joan Colson Mr. Tom Chase Mr. Andrew Kreider Ms. Jennifer Millet Mrs. Julie Gorte	Oregon DEQ-Medford Port of Bellingham Port of Bellingham Hart Crowser Hart Crowser City of Tacoma EPA Region 10 AK Affiliation Art's Manf. And Supply US-EPA NERL US-EPA NERL US-EPA OSW US-EPA OSW US-EPA OSPS US-EPA OSPS NE/MW Institute	541-776-6010 x228 360-676-2500 360-676-2500 800-858-9530 253-591-5017 206-553-1352 Phone 608-643-4913 702-798-2232 702-798-2232 702-798-2232 703-308-0493 513-569-7501 703-706-4715 202-260-9192 202-260-6454 202-544-5200
Bellingham, WA DuPont, WA Seattle, WA Tacoma, WA Ketchikan, AK Other Contacts AMS Samplers SITE Program SITE Program SW 846 Revisions ORD Brownfields Work Amer Assoc of Port Auth Brownfields Initiative Brownfields Initiative	North Marine Drive Time Oil Company Mobil Oil Gunderson Moody Avenue Property Former Whetstone Landfill Roeder Avenue Landfill Olivine Property Former Du Pont Explosives Plant Lake Union Steam Plant Thea Foss - multiple properties Pulp Mill Purpose New sediment sampler, ETV program Verification of sed tech for Superfund Verification of sed tech for Superfund Impact of federal guidance, changes Site specific bfield and cost reports Brownfield work conducted by P.Auth General overview of bfields and ?s Revolving Loan Fund	Ms. Claudia Johansen Mr. Mike Stoner Mr. Mike Stoner Mr. Doug Hillman Mr. Chuck Whittlesey Mr. Charlie Solverson Ms. Marcia Combes Name Mr. Brian Anderson Dr. Stephen Billets Dr. Brian Schumacher Mr. Ollie Fordham Mrs. Joan Colson Mr. Tom Chase Mr. Andrew Kreider Ms. Jennifer Millet	Oregon DEQ-Medford Port of Bellingham Port of Bellingham Hart Crowser Hart Crowser City of Tacoma EPA Region 10 AK Affiliation Art's Manf. And Supply US-EPA NERL US-EPA NERL US-EPA OSW US-EPA OSD AAPA US-EPA OSPS US-EPA OSPS	541-776-6010 x228 360-676-2500 360-676-2500 800-858-9530 253-591-5017 206-553-1352 Phone 608-643-4913 702-798-2232 702-798-2232 702-798-2242 703-308-0493 513-569-7501 703-706-4715 202-260-9192 202-260-6454
Bellingham, WA DuPont, WA Seattle, WA Tacoma, WA Ketchikan, AK Other Contacts AMS Samplers SITE Program SITE Program SW 846 Revisions ORD Brownfields Work Amer Assoc of Port Auth Brownfields Initiative Brownfields Initiative Market Obstacles to tech	North Marine Drive Time Oil Company Mobil Oil Gunderson Moody Avenue Property Former Whetstone Landfill Roeder Avenue Landfill Olivine Property Former Du Pont Explosives Plant Lake Union Steam Plant Thea Foss - multiple properties Pulp Mill Purpose New sediment sampler, ETV program Verification of sed tech for Superfund Verification of sed tech for Superfund Impact of federal guidance, changes Site specific bfield and cost reports Brownfield work conducted by P.Auth General overview of bfields and ?s Revolving Loan Fund Identify tech transfer and vendor probs	Ms. Claudia Johansen Mr. Mike Stoner Mr. Mike Stoner Mr. Doug Hillman Mr. Chuck Whittlesey Mr. Charlie Solverson Ms. Marcia Combes Name Mr. Brian Anderson Dr. Brian Anderson Dr. Stephen Billets Dr. Brian Schumacher Mr. Olie Fordham Mrs. Joan Colson Mr. Tom Chase Mr. Andrew Kreider Ms. Jennifer Millet Mrs. Julie Gorte	Oregon DEQ-Medford Port of Bellingham Port of Bellingham Hart Crowser Hart Crowser City of Tacoma EPA Region 10 AK Affiliation Art's Manf. And Supply US-EPA NERL US-EPA NERL US-EPA OSW US-EPA OSW US-EPA OSPS US-EPA OSPS NE/MW Institute	541-776-6010 x228 360-676-2500 360-676-2500 800-858-9530 253-591-5017 206-553-1352 Phone 608-643-4913 702-798-2232 702-798-2232 702-798-2242 703-308-0493 513-569-7501 703-706-4715 202-260-9192 202-260-6454 202-544-5200
Bellingham, WA DuPont, WA Seattle, WA Tacoma, WA Ketchikan, AK Other Contacts AMS Samplers SITE Program SITE Program SW 846 Revisions ORD Brownfields Work Amer Assoc of Port Auth Brownfields Initiative Brownfields Initiative Brownfields Initiative Market Obstacles to tech Redevelopment obstacles	North Marine Drive Time Oil Company Mobil Oil Gunderson Moody Avenue Property Former Whetstone Landfill Roeder Avenue Landfill Olivine Property Former Du Pont Explosives Plant Lake Union Steam Plant Thea Foss - multiple properties Pulp Mill Purpose New sediment sampler, ETV program Verification of sed tech for Superfund Impact of federal guidance, changes Site specific bfield and cost reports Brownfield work conducted by P.Auth General overview of bfields and ?s Revolving Loan Fund Identify tech transfer and vendor probs Identify redevelopment obstacles	Ms. Claudia Johansen Mr. Mike Stoner Mr. Mike Stoner Mr. Doug Hillman Mr. Chuck Whittlesey Mr. Charlie Solverson Ms. Marcia Combes Name Mr. Brian Anderson Dr. Stephen Billets Dr. Brian Schumacher Mr. Ollie Fordham Mrs. Joan Colson Mr. Tom Chase Mr. Andrew Kreider Ms. Jennifer Millet Mrs. Julie Gorte Mrs. Ann Goode	Oregon DEQ-Medford Port of Bellingham Port of Bellingham Hart Crowser Hart Crowser City of Tacoma EPA Region 10 AK Affiliation Art's Manf. And Supply US-EPA NERL US-EPA NERL US-EPA NERL US-EPA OSW US-EPA OSD AAPA US-EPA OSPS US-EPA OSPS NE/MW Institute NE/MW Institute	541-776-6010 x228 360-676-2500 360-676-2500 800-858-9530 253-591-5017 206-553-1352 Phone 608-643-4913 702-798-2232 702-798-2242 703-308-0493 513-569-7501 703-706-4715 202-260-9192 202-260-6454 202-544-5200

Commencement Bay, WA	Sediment issues facing Puget Sound	Ms. Mary Henley	City of Tacoma	253-502-2113
Bruker Applytical V roy Ove	S4 Explorer XRF	Mr. Bill Daub	Bruker-AXS NJ Office	201-930-0359
Bruker Analytical X-ray Sys. ORD Brownfields Work	Ongoing Research	Mr. Edwin Barth	US-EPA ORD	513-569-7669
ORD Brownileids work	Ongoing Research	Mr. Edwin Barth	US-EPA URD	
		Ma Owene Oraclall		231-775-
Data Collection	CMI Project Manager Contacts	Ms. Susan Sandell	Michigan DEQ	3960x6312
	Brownfield work conducted by P.Auth	Mrs. Lorrie Lauder	SPPA	651-224-5686x236
Saint Paul Port Auth. Work	Waterfront redevelopment	Mr. Steve Hardie	SPPA	651-224-5686x240
	Measuring and Monitoring Tech			700 000 7400
21M-squared Meas & Mon	Development	Mr. Dan Powell	US-EPA TIO	703-603-7196
Other Known Projects	Purpose	Name	Affiliation	Phone
Port of NY/NJ	Beneficial Reuse of Aquatic Sediments	Mr. Eric Stern	EPA Region 2	212-637-3806
Detroit River, MI	Beneficial Reuse of Aquatic Sediments	Mr. Marc Tuchman	EPA Region 5	312-353-1369
Detroit River, MI	Beneficial Reuse of Aquatic Sediments	Mr. Art Ostaszewski	Michigan DEQ	517-335-4491
Newark, NJ	Federal Brownfields	Mr. James Hacklar	EPA Region 2	732-321-6730
Newark, NJ	Federal Brownfields	Mr. Bill Libruzzi	Project Manager	973-802-1946
Trenton, NJ	Federal Brownfields	Ms. Nuria Morese	EPA Region 2	217-637-4302
Port of Chicago, IL	Harbours Golf Course	No contact	No contact	No contact
VCP and State Haz. Site Databases Online	Program/URL	State - Agency	Site info, # of proj	Contaminant info
	FY 99 Clean Michigan Initiative			
Redevelopment Projects	<http: cmi="" erd="" fy99="" fy99propa.html="" www.deq.state.mi.us=""></http:>	Michigan-DEQ ERD	Yes, 85	No
Imminent Danger Projects	FY 99 Clean Michigan Initiative <http: cmi="" erd="" fy99="" fy99propb.html="" www.deq.state.mi.us=""></http:>	Michigan-DEQ ERD	Yes, 5	No
SAP/SAF Projects	Precursor to Clean MI Initiative <htp: erd="" ftp.deq.state.mi.us="" pub="" rptnews.pdf="" siterec=""> Environmental Response Division</htp:>	Michigan-DEQ ERD	Minimal, ~100	No
Haz. Site Database	<pre>crtp://tp.deq.state.mi.us/pub/erd/sites/sitedb.exe> All programs - VCP-type is "Tier II"</pre>	Michigan-DEQ ERD	Yes, 2857	Yes
Site Database	All programs - vor-type is Tiel in http://www.magnet.state.ma.us/dep/bwsc/sites/report.htm Land Recycling	Massachusetts DEP	Minimal, ~5000	No
Brownfields Directory	http://www.dep.state.pa.us/dep/deputate/airwaste/wm/Landrecy/Inventory/Sites.htm	Pennsylvania DEP	Yes, 21	No
VCP Database	VCP <http: reports="" sirb.awm.dnrec.state.de.us="" vcp.txt=""></http:>	Delaware DNREC	Minimal, 63	No
Brownfield Successes	VCP <http: brown_success.htm="" sirb.awm.dnrec.state.de.us=""> Superfund Division</http:>	Delaware DNREC	Minimal, 10	No
Brownfields Inventory	<pre><http: bf-inv.htm="" sfhome="" wastenot.ehnr.state.nc.us=""></http:></pre>	North Carolina DEHNR	Minimal, 9	No
Haz. Site Inventory	Hazardous Waste Mgmt Branch <http: dnr="" environ="" gaenviro="" www.ganet.org=""></http:>	Georgia DNR EPD	Yes, 426	Yes
	Department of Waste Management <http: ar<="" brownfields="" dwm="" processes="" programs="" td="" www.dep.state.fl.us=""><td></td><td>Minimal O</td><td>N-</td></http:>		Minimal O	N-
Brownfield Areas	eas.pdf>	Florida DEP	Minimal, 9	No
	Brownfields <http: brownfields="" dwm="" flrecip<="" grants="" programs="" td="" www.dep.state.fl.us=""><td></td><td></td><td></td></http:>			
State Grant Recipients	.pdf>	Florida DEP	Minimal, 11	No
SEIDS	Site Environmental Info Data System	Illinois EPA SRP	Minimal, ~400	No
	Brownfields		initiati, 100	
	<http: brownfields="" case_st.ht<="" case_studies="" oer="" td="" www.state.in.us.idem=""><td></td><td>· · · ·</td><td></td></http:>		· · · ·	
Case Study List	tml>	Indiana DEM OER	Yes, 31	Yes
VRP Site List	Voluntary Remediation Program Voluntary Investigation and Cleanup	Indiana DEM OER	Minimal, 230	No
VIC Site List	<http: blue.pca.state.mn.us="" pca="" vicsearch.html=""></http:>	Minnesota PCA	Minimal, >125	No
NFA List	<pre>rttp://www.epa.state.oh.us/derr/vap/gov_rept/vapgov.pdf></pre>	Ohio EPA VAP	Minimal, ~40	No
	Remediation and Redevelopment Div	Wisconsin DNR	Minimal, >100	No
Haz. Site Inventory - "a" list	<http: archive="" aw="" org="" pubs="" rr="" sw504.zip="" www.dnr.state.wi.us=""></http:>			1
Haz. Site Inventory - "a" list VCP Database	Texas VCP <http: pcd="" vcp="" vcpdb.zip="" waste="" www.tnrcc.state.tx.us=""></http:>	TNRCC	Yes, 893	Yes
	Texas VCP		Yes, 893 Yes, >200	Yes
VCP Database One Stop Shop GIS	Texas VCP <http: pcd="" vcp="" vcpdb.zip="" waste="" www.tnrcc.state.tx.us=""> Brownfields <http: 209.150.161.6="" emeryville=""> Site Assessment Program</http:></http:>	TNRCC City of Emeryville, CA	Yes, >200	Yes
VCP Database	Texas VCP <http: pcd="" vcp="" vcpdb.zip="" waste="" www.tnrcc.state.tx.us=""> Brownfields <http: 209.150.161.6="" emeryville=""></http:></http:>	TNRCC		

Persons not contacted for this paper	Purpose	Name	Affiliation	Phone
Redevelopment Projects	Chicago Office	Mr. Scott Anderson	Black and Veatch	312-683-7834
Redevelopment Projects	Kansas City Office	Mr. Mark Snyder	Black and Veatch, R7	913-458-6526
Firm	Main Office	No contact	Roy F. Weston	1-800-7Weston
Firm	Northeast Region	No contact	Maxy	800-695-7771
Firm	Main Office	No contact	URS Greiner	415-774-2700
Firm	MA Office/Env. Consulting for KEERA	William Duvel, Ph.D.	ENSR-KEERA	978-635-9500
Firm	Main Office	No contact	Ogden Environmental	703-488-3700
AAPA Session Participant	Port/Harbor Brownfields	Ms. Helene Takemoto	USACE-Honolulu	808-438-6931
AAPA Session Participant	ARCADIS Geraghty & Miller	Mr. Steve Brusee	ARCADIS	510-233-3200

Table A-3. Funding				
City	Site	Ownership	Site Assessment Funding	Comments
Publicly owned properties (65)				
Bridgeport, CT	Jenkins Isle/Bluefish ballpark	City	City -pilot -EDA/PPP	\$8-\$9 million PPP funded 7 Bridgeport sites
Danbury, CT	Kohanza Brook/Barnum Court	City	City -pilot	
Danbury, CT	Mallory Hat Factory	City	City -pilot	
Middletown, CT	Portland Chemical	City	City -pilot	
Middletown, CT	Peterson Oil Company	City	City	
Norwich, CT	Marina	City	City	
Lawrence, MA	Oxford Paper Company	City	State	
Lawrence, MA	Atlantic Power	City	City -pilot	
Lowell, MA	Baseball Stadium	City	City -pilot	
Lowell, MA	Tsongas Arena	City	City -pilot	
Lynn, MA	Beacon Chevrolet	City	City -pilot	
Buffalo, NY	Hanna Furnace/Union Ship Canal	City	City -State bond, City -pilot	
Buffalo, NY	Squaw Isl. USACE dredge disposal area	City	City -USACE	Wetlands creation project
Glen Cove, NY	Captains Cove Condominiums	City	State Sfund, City -State bond, City	-pilot
Ogdensburg, NY	Municipal Arena	City	State DOT, VCP, City -pilot	
Ogdensburg, NY	Diamond International Site	City	City -pilot	
Ogdensburg, NY	Lighthouse Point	City	City -pilot	
Ogdensburg, NY	Former tank farm	City	City -pilot	
Cape Charles/Northampton County, VA	Town Parcel	City/County	City/County -pilot	
Pittsburgh, PA	LTV South Side Steel works	EDA	VCP -EDA	
Pittsburgh, PA	Washington's Landing/Herr Island parcels 1, 2a, 2b, 3, 4, 5, 6, 7, 8	EDA	VCP -EDA	
Pittsburgh, PA	Washington's Landing/Herr Island parcels 10, 11south, 12	EDA	VCP -EDA	
Pittsburgh, PA	Duquesne Slag - 9 mile run	EDA	VCP -EDA/pilot	EDA (Urban Redev Auth) received pilot
Pittsburgh, PA	Pittsburgh Tech Center	EDA	VCP -EDA	(
East Point, GA	Cotton Mill waste lagoon	City	State (now City -pilot, State)	
East Moline, IL	City landfill	City	City -pilot	
Kalamazoo, MI	Auto Ion Area, Mills Street	City (2 non-NPL parcels)	City -pilot, State-EPA	
Kalamazoo, MI	Riverfront BRI Site (CP South)	City	State-EPA	
St. Joseph, MI	Auto Specialties Site (parcel 1S)	City	City -State bond, EDA -pilot	EDA (Cornerstone Alliance) received pilot
Benton Harbor, MI	Lk MI Coll Tech Center	EDA	EDA -State-EPA, City -CDBG	
Traverse City, MI	Traverse City Iron Works	City	City -State bond, EDA	Grant from state bond paid for char + rem
Southern Ohio Port Authority, OH	Empire Detroit Steel Mill (VCP 16.8 ac)	Port Authority	VCP, Port Authority	
Southern Ohio Port Authority, OH	Empire Detroit Steel Mill (3 parcels)	Port Authority	Port Authority -pilot, VCP	
Kenosha, WI	Harborpark Center - Fmr Chrysler	City	City -pilot	
Kansas City, MO	Riverfront Park Port Authority Project	City, Port Authority	City, Port Auth -State, -USACE	Wideranging plans include park, aquarium, commercial development
New Orleans, LA	Saratoga Street	City	City -pilot, ESC demo project	
New Orleans, LA	Powers Junction	City	City -pilot, ESC demo project	
New Orleans, LA	Hendree Court	City	City -pilot, ESC demo project	

City	Site	Ownership	Site Assessment Funding	Comments
Shreveport, LA	Fairgrounds parcels	City	City -pilot	
Richmond, CA	Terminal I - Petromark	City	City -pilot, seeking TBA	
Richmond, CA	Marina Bay Parcels - WWII shipyards	EDA	City -EDA	
Richmond, CA	Point Molate Naval Fuel Station	U.S. Navy	Navy BRAC	Former base undergoing redevelopment
Stockton, CA	Weber Block	City	City -pilot	
San Francisco, CA	Pacific Bell Park	City	City - State, VCP	
Falls City, OR	Atlas Mill	City	EPA TBA - State	State conducted work using EPA grant
Harlan, OR	Old Harlan Mill	County	EPA TBA - State	State conducted work using EPA grant
Portland, OR	North Marine Drive	City	City -Federal DOT/FHWA	Unique case of FHWA funds used on Bf's
Portland, OR	Port of Portland Terminal 4	Port Authority	Port Auth, State	EPA-DEQ areawide sediment sampling
Portland, OR	Portland Shipyard	Port Authority	Port Auth, State	EPA-DEQ areawide sediment sampling
White City, OR	Former Whetstone Landfill	City of Medford	EPA TBA - State	State conducted work using EPA grant
Bellingham, WA	Olivine Property	Port Authority	Port Auth - pilot, VCP, state	EPA and State conducted areawide sed
Bellingham, WA	Roeder Avenue Landfill	Port Authority	Port Auth - pilot, VCP -owner	assessment after initial adjacent NPL work
Norwich, CT	Falls Ave. Mill, Thames River	City	City -pilot	
Yonkers, NY	Alexander Street Waterfront (22 ac)	City	City -pilot	
Clearwater, FL	Stevenson Creek junkyard	City	City -pilot, USACE	
Kalamazoo, MI	Consumers Power North	City	State	State gives Brownfield redevelopment authority money to reimburse developers for environmental expenses
Benton Harbor, MI	Former Superior Steel	City seeking to acquire	State, EDA, CDBG	All St. Joe/Benton Harbor sites part of wider Edgewater, Graham Avenue redevelopment plans
Benton Harbor, MI	Malleable Site	City seeking to acquire	State, EDA, CDBG	
Benton Harbor, MI	CSX Railway Site	City seeking to acquire	State, EDA, CDBG	
Girard, OH	Ohio Leather Company	City	City - pilot	
Omaha, NE	City Dock Board	City, USACE	City -pilot, USACE	
Omaha, NE	Freedom Park Landfill	City	City	
Cedar Rapids, IA	Meat rendering and other facilities	City	City -pilot	
Portland, OR	Willamette Cove Park	City (Transit Auth)	City	Area to be preserved as open space
Portland, OR	U.S. Government Moorings	USACE	VCP - USACE, State	
Privately owned properties (38)			,	
Chicopee, MA	Dac Hur/Hamden Steel	Private	VCP	
Lawrence, MA	Lawrence Textile	Private	VCP	
Lawrence, MA	Everett Mills	Private	City - pilot	
Buffalo, NY	LTV Steel hydroponic tomato	Private	VCP -pilot	
St. Joseph, MI	Whirlpool Property	Private	VCP - owner	
Tallmadge, OH	Simcox Steel and Grinding Co.	Private	VCP	
Toledo, OH	Chevron Refinery	Private	VCP - operator	
Baytown, TX	EPC - Nitrogen Benzene Transfer Station	Private	VCP - operator	Rejected from VCP
Channelview, TX	Hutchison-Hayes International	Private	VCP - purchaser	
Channelview, TX	Zapata Offshore Property	Private	VCP - operator	Withdrew from VCP
Channelview, TX	KOCH Refining Terminal	Private	VCP - operator	

City	Site	Ownership	Site Assessment Funding	Comments
Corpus Christi, TX	Keeper's Locker, Inc.	Private	VCP - seller	
Galena Park, TX	Woodhouse Terminal - Port of Houston	Private	VCP - operator	
Galveston, TX	Tatsumi USA/Todd Shipyard Facility	Private	VCP - purchaser	Withdrew from VCP
Galveston, TX	SPTCo Galveston Wharves Site	Private	VCP - operator	
Houston, TX	Lafarge - Clinton Drive Facility	Private	VCP - operator	
Houston, TX	Unoccupied Sandblasting/Painting Site	Private	VCP - operator	
Houston, TX	Foster Products Corporation	Private	VCP - operator	
Ingleside, TX	Ingleside Offshore Services Property	Private	VCP - operator	
Lynchburg, TX	Channel Shipyard, Inc.	Private	VCP - operator	
Port Isabel, TX	Amerada Hess Refinery	Private	VCP - operator	
Omaha, NE	ASARCO	Private	VCP - operator	Smelter closed after ASARCO lost CWA lawsuit.
Portland, OR	Triangle North Portland Yard/Riedel	Private	VCP - purchaser, State	State formed cooperative agreements with
Portland, OR	GASCO/NWNG	Private	VCP - operator, State	several industries along Willamette River in
Portland, OR	Elf Atochem	Private	VCP - operator, State	an attempt to avoid NPL status for the
Portland, OR	Time Oil Company	Private	VCP - operator, State	Portland Harbor area. State and EPA have
Portland, OR	Mobil Oil	Private	VCP - operator, State	performed areawide sediment assessment
Portland, OR	Gunderson	Private	VCP - operator, State	
Portland, OR	Moody Avenue Property	Private	VCP - purchaser	
DuPont, WA	Former Du Pont Explosives Plant	Private	VCP - seller	
Seattle, WA	Lake Union Steam Plant	Private	VCP - purchaser	
Ketchican, AK	Pulp Mill	Private	VCP - owner, City -pilot	
Chicopee, MA	Foundry w/ lead contamination	Private	VCP - purchaser	
Glen Cove, NY	Bona-Fide Ready Mix	Private	VCP, State	
Glen Cove, NY	A-1 Carting	Private	VCP, State	
Glen Cove, NY	Gladsky Marine Salvage	Private	VCP, State	
Glen Cove, NY	Hawkins Cove (Doxey)	Private	VCP, State	
Hennepin County, MN	Chemical Marketing Corporation	Private	State Sfund - pilot	
Indeterminate Ownership (13)				These cities are still in the process of selecting sites to address with their available funds
Lowell, MA	Davison Street Lots	Indeterminate	City - VCP	
New Bedford, MA	Sites to be determined	Indeterminate	City -pilot, addtl state, fed projects	
Charleston, SC	Sites to be determined	Indeterminate	EDA -pilot	
Jacksonville, FL	Sites to be determined	Indeterminate	City -pilot	
Waukegan, IL	Madison Street properties	Indeterminate	City -pilot	
Muskegon, MI	Shoreline Project - multiple properties	Indeterminate	State bond	
Youngstown, OH	Six mile riparian corridor	Indeterminate	City -pilot	
Youngstown, OH	34 acre industrial park	Indeterminate	City -pilot	
Youngstown, OH	40-acre res/light commercial	Indeterminate	City -pilot	
Youngstown, OH	29-acre vacant ind park	Indeterminate	City -pilot	
Youngstown, OH	30-acre former steel mill	Indeterminate	City -pilot	
Coralville, IA	Iowa River Power Plant/Assoc. Parcels	Indeterminate	City -pilot	
Tacoma, WA	Thea Foss Wtwy - multiple properties	Indeterminate	EDA -pilot	

City	Site	Ownership	Site Assessment Funding	Comments
Key pilot - EPA National Brownfields Assessment pi TBA - EPA Targeted Brownfields Assessment ESC - EPA funded Expedited Site Characteriza CDBG - Federal Community Development Block USACE - U.S. Army Corps of Engineers DOT - Department of Transportation (State/Fed FWHA - Federal Highway Administration BRAC - Base Realignment and Closure Commi VCP - State Voluntary Cleanup Program (for fur resulting from program enrollment) State - Agency grant funds paid for assessment State bond (NY, MI only) - State environmental State Sfund - Previous characterization work for EDA -Local Economic Development or Urban R PPP -Public/Private Partnership EPA - EPA Regional Superfund Program Grant Items following dashes - represent primary fund i.e. "City -pilot" denotes that while the city actual primary funding source.	ion (Grant eral noted) ssion Iding, represents tax credits and rein bond funds used state superfund purposes edevelopment Authority to the State ing sources			

Table A-4. Progress						
City	Site	Pilot Start or VCP entry	Progress		dia Samp Gwater	
Publicly owned properties (65)						
Bridgeport, CT	Jenkins Isle/Bluefish ballpark	Jun-94	phase II complete	х		
Danbury, CT	Kohanza Brook/Barnum Court	Jul-97	phase II complete	х	х	Х
Danbury, CT	Mallory Hat Factory	Jul-97	phase II complete	Х	х	х
Middletown, CT	Portland Chemical		phase II complete	х		
Middletown, CT	Peterson Oil Company	Jul-98	phase II complete	Х	х	
Norwich, CT	Marina		phase II complete	Х	х	
Lawrence, MA	Oxford Paper Company	Mar-96	phase II complete	Х		
Lawrence, MA	Atlantic Power	Mar-96	phase II complete	Х		
Lowell, MA	Baseball Stadium	Jan-96	phase II complete	Х		
Lowell, MA	Tsongas Arena	Jan-96	phase II complete	Х		
Lynn, MA	Beacon Chevrolet	Apr-97	phase II complete	Х		
Buffalo, NY	Hanna Furnace/Union Ship Canal	Sep-95	phase II complete	Х	х	х
Buffalo, NY	Squaw Isl. USACE dredge disposal area		phase II complete	Х	х	х
Glen Cove, NY	Captains Cove Condominiums	Jun-97	phase II complete	Х	х	х
Ogdensburg, NY	Municipal Arena	May-98	phase II complete	Х	х	
Ogdensburg, NY	Diamond International Site	May-98	phase II complete	Х	х	
Ogdensburg, NY	Lighthouse Point	May-98	phase II complete	Х	Х	
Ogdensburg, NY	Former tank farm	May-98	phase II complete	х	Х	
Cape Charles/Northampton						
County, VA	Town Parcel	Sep-95	phase II complete	х		
Pittsburgh, PA	LTV South Side Steel works	Feb-95	phase II complete	Х	Х	
Pittsburgh, PA	Washington's Landing/Herr Island					
	parcels 1, 2a, 2b, 3, 4, 5, 6, 7, 8	Feb-95	phase II complete	х	х	
Pittsburgh, PA	Washington's Landing/Herr Island					
	parcels 10, 11south, 12	Feb-95	phase II complete	х	Х	
Pittsburgh, PA	Duquesne Slag - 9 mile run	Feb-95	phase II complete	х		х
Pittsburgh, PA	Pittsburgh Tech Center	Feb-95	phase II complete	х	х	
East Point, GA	Cotton Mill waste lagoon	Jul-98	phase II complete	х	х	
East Moline, IL	City landfill	Jul-98	phase II complete	Х	х	
Kalamazoo, MI	Auto Ion Area, Mills Street	Oct-96	phase II complete	Х	х	
Kalamazoo, MI	Riverfront BRI Site (CP South)	Oct-96	phase II complete	Х	Х	
St. Joseph, MI	Auto Specialties Site (parcel 1S)	Jul-98	phase II complete	Х	х	х
Benton Harbor, MI	Lk MI Coll Tech Center		phase II complete	х	х	

City	Site	Pilot Start or VCP entry	Progress	Me Soils	dia Sampl Gwater	_
Traverse City, MI	Traverse City Iron Works	1996	phase II complete	х		-
Southern Ohio Port Authority, OH	Empire Detroit Steel Mill (VCP 16.8 ac)	Feb-96	phase II complete	х	Х	
Southern Ohio Port Authority, OH	Empire Detroit Steel Mill (3 pilot parcels)	Jul-98	phase II complete	х	Х	
Kenosha, WI	Harborpark Center - Fmr Chrysler	Jul-98	phase II complete	х		
Kansas City, MO	Riverfront Park Port Authority Project		phase II complete	х	Х	Х
New Orleans, LA	Saratoga Street	Sep-95	phase II complete	х	Х	
New Orleans, LA	Powers Junction	Sep-95	phase II complete	х	Х	
New Orleans, LA	Hendree Court	Sep-95	phase II complete	х	Х	
Shreveport, LA	Fairgrounds parcels	Sep-96	phase II complete	х		
Richmond, CA	Terminal I - Petromark	Sep-96	phase II complete	х	Х	
Richmond, CA	Marina Bay Parcels - WWII shipyards		phase II complete	х	Х	
Richmond, CA	Point Molate Naval Fuel Station		phase II complete	х	Х	
Stockton, CA	Weber Block	Mar-96	phase II complete	х	Х	х
San Francisco, CA	Pacific Bell Park	1997	phase II complete	х		
Falls City, OR	Atlas Mill	1997	phase II complete	х		
Harlan, OR	Old Harlan Mill	Apr-98	phase II complete	х		х
Portland, OR	North Marine Drive		phase II complete	х		
Portland, OR	Port of Portland Terminal 4	Jul-98	phase II complete	х	х	х
Portland, OR	Portland Shipyard	1989	phase II complete	х		х
White City, OR	Former Whetstone Landfill	Nov-96	phase II complete	х	Х	х
Bellingham, WA	Olivine Property	Sep-96	phase II complete	х	х	
Bellingham, WA	Roeder Avenue Landfill	Sep-96	phase II complete	х	Х	
Norwich, CT	Falls Ave. Mill, Thames River	May-98	phase II incomplete			
Yonkers, NY	Alexander Street Waterfront (22 ac)	May-98	phase II incomplete			
Clearwater, FL	Stevenson Creek junkyard	Sep-96	phase II incomplete			
Kalamazoo, MI	Consumers Power North	Oct-96	phase II incomplete			
Benton Harbor, MI	Former Superior Steel		phase II incomplete			
Benton Harbor, MI	Malleable Site		phase II incomplete			
Benton Harbor, MI	CSX Railway Site		phase II incomplete			
Girard, OH	Ohio Leather Company	Mar-99	phase II incomplete			
Omaha, NE	City Dock Board	Jul-98	phase II incomplete			
Omaha, NE	Freedom Park Landfill	Jul-98	phase II incomplete			
Cedar Rapids, IA	Meat rendering and other facilities	Jul-98	phase II incomplete			
Portland, OR	Willamette Cove Park		phase II incomplete			
Portland, OR	U.S. Government Moorings	Jun-98	phase II incomplete			

City	Site	Pilot Start or VCP entry	Progress		dia Sampl Gwater	
Privately owned properties (38)						
Chicopee, MA	Dac Hur/Hamden Steel		phase II complete	x		
Lawrence, MA	Lawrence Textile	Mar-96	phase II complete	х		
Lawrence, MA	Everett Mills	Mar-96	phase II complete	х		
Buffalo, NY	LTV Steel hydroponic tomato	Sep-95	phase II complete	Х		
St. Joseph, MI	Whirlpool Property		phase II complete	Х		
Tallmadge, OH	Simcox Steel and Grinding Co.		phase II complete	Х		
Toledo, OH	Chevron Refinery		phase II complete	Х		
Baytown, TX	EPC - Nitrogen Benzene Transfer Station	01-Aug-97	phase II complete	Х		
Channelview, TX	Hutchison-Hayes International	31-Oct-96	phase II complete	х		
Channelview, TX	Zapata Offshore Property	18-Mar-97	phase II complete	х	х	
Channelview, TX	KOCH Refining Terminal	24-Jul-97	phase II complete	х		
Corpus Christi, TX	Keeper's Locker, Inc.	27-Jun-97	phase II complete	х		
Galena Park, TX	Woodhouse Terminal - Port of Houston	10-Jan-96	phase II complete	х		
Galveston, TX	Tatsumi USA/Todd Shipyard Facility	30-Aug-96	phase II complete	х		
Galveston, TX	SPTCo Galveston Wharves Site	11-May-99	phase II complete	х		
Houston, TX	Lafarge - Clinton Drive Facility	13-Aug-96	phase II complete	х		
Houston, TX	Unoccupied Sandblasting/Painting Site	14-Nov-96	phase II complete	х	х	
Houston, TX	Foster Products Corporation	09-Jun-99	phase II complete	х	х	
Ingleside, TX	Ingleside Offshore Services Property	10-Mar-97	phase II complete	х		
Lynchburg, TX	Channel Shipyard, Inc.	13-Aug-96	phase II complete	х		
Port Isabel, TX	Amerada Hess Refinery	06-Mar-97	phase II complete	х		
Omaha, NE	ASARCO	1997	phase II complete	х	х	
Portland, OR	Triangle North Portland Yard/Riedel	May-97	phase II complete	х		х
Portland, OR	GASCO/NWNG	Dec-93	phase II complete	х	х	х
Portland, OR	Elf Atochem	Aug-98	phase II complete	х	х	х
Portland, OR			phase II complete			
			(multiple			
	Time Oil Company	1991	investigations)	х	х	
Portland, OR	Mobil Oil	Jan-92	phase II complete	х	х	
Portland, OR			phase II complete			
			(multiple			
	Gunderson	Apr-94	investigations)	х	х	
Portland, OR	Moody Avenue Property	Aug-89	phase II complete	х		

City	Site	Pilot Start or VCP entry	Progress	Me Soils	dia Sampl Gwater	
DuPont, WA	Former Du Pont Explosives Plant		phase II complete	Х	Х	
Seattle, WA	Lake Union Steam Plant		phase II complete	х		
Ketchican, AK	Pulp Mill	Sep-97	phase II complete	Х		
Chicopee, MA	Foundry w/ lead contamination		phase II incomplete			
Glen Cove, NY	Bona-Fide Ready Mix		phase II incomplete			
Glen Cove, NY	A-1 Carting		phase II incomplete			
Glen Cove, NY	Gladsky Marine Salvage		phase II incomplete			
Glen Cove, NY	Hawkins Cove (Doxey)		phase II incomplete			
Hennepin County, MN	Chemical Marketing Corporation	May-98	phase II incomplete			
Indeterminate Ownership (13)						
Lowell, MA	Davison Street Lots	Jan-96	phase II incomplete			
New Bedford, MA	Sites to be determined	Apr-97	phase II incomplete			
Charleston, SC	Sites to be determined	May-98	phase II incomplete			
Jacksonville, FL	Sites to be determined	Apr-97	phase II incomplete			
Waukegan, IL	Madison Street properties	Jul-98	phase II incomplete			
Muskegon, MI	Shoreline Project - multiple properties		phase II incomplete			
Youngstown, OH	Six mile riparian corridor	Jul-98	phase II incomplete			
Youngstown, OH	34 acre industrial park	Jul-98	phase II incomplete			
Youngstown, OH	40-acre res/light commercial	Jul-98	phase II incomplete			
Youngstown, OH	29-acre vacant ind park	Jul-98	phase II incomplete			
Youngstown, OH	30-acre former steel mill	Jul-98	phase II incomplete			
Coralville, IA	Iowa River Power Plant/Assoc. Parcels	Jul-98	phase II incomplete			
Tacoma, WA	Thea Foss Wtwy - multiple properties	May-97	phase II incomplete			
Key Federal pilots whose funding has r	un out are listed in italics. Pilot funding ty	pically lasts for 2 y	ears but may be			
	participants appear in standard type. To					
demonstration pilot grants, refer to		identity which site	S IECEIVEU IEUEIAI			
demonstration pilot grants, feler to	r unung .					
Media sampled data represents on	ly best available information.					
	1					<u> </u>

Table A-5. Tool data		
City	Site	Known Field-Portable Tools
Assessed public properties (52)	Lanking Jala (Divefield helling dr	Nana
Bridgeport, CT	Jenkins Isle/Bluefish ballpark	None
Danbury, CT	Kohanza Brook/Barnum Court	PID
Danbury, CT	Mallory Hat Factory	
Middletown, CT	Portland Chemical	
Middletown, CT	Peterson Oil Company	
Norwich, CT	Marina	None
Lawrence, MA	Oxford Paper Company	
Lawrence, MA	Atlantic Power	
Lowell, MA	Baseball Stadium	
Lowell, MA	Tsongas Arena	
Lynn, MA	Beacon Chevrolet	PID+FID
Buffalo, NY	Hanna Furnace/Union Ship Canal	None
Buffalo, NY	Squaw Isl. USACE dredge disposal area	
Glen Cove, NY	Captains Cove Condominiums	Soil gas samplers
Ogdensburg, NY	Municipal Arena	None
Ogdensburg, NY	Diamond International Site	None
Ogdensburg, NY	Lighthouse Point	None
Ogdensburg, NY	Former tank farm	None
Cape Charles/Northampton County,	Town Parcel	PID
VA		
Pittsburgh, PA	LTV South Side Steel works	None
Pittsburgh, PA	Washington's Landing/Herr Island parcels 1, 2a,	
	2b, 3, 4, 5, 6, 7, 8	None
Pittsburgh, PA	Washington's Landing/Herr Island parcels 10,	
r nobalgii, i x	11south, 12	None
Pittsburgh, PA	Duquesne Slag - 9 mile run	Soil gas samplers
Pittsburgh, PA	Pittsburgh Tech Center	None
East Point, GA	Cotton Mill waste lagoon	PID
East Moline, IL	City landfill	
		None
Kalamazoo, MI	Auto Ion Area, Mills Street Riverfront BRI Site (CP South)	
Kalamazoo, MI		
St. Joseph, MI	Auto Specialties Site (parcel 1S)	
Benton Harbor, MI	Lk MI Coll Tech Center	
Traverse City, MI	Traverse City Iron Works	
Southern Ohio Port Authority, OH	Empire Detroit Steel Mill (VCP 16.8 ac)	
Southern Ohio Port Authority, OH	Empire Detroit Steel Mill (3 parcels)	0.11
Kenosha, WI	Harborpark Center - Fmr Chrysler	Soil gas samplers (CH4)
Kansas City, MO	Riverfront Park Port Authority Project	
New Orleans, LA	Saratoga Street	On site lab (GC w/ FID and ECD, XRF, Kit),
		Foxboro OVA-1000 PID
New Orleans, LA	Powers Junction	On site lab (GC w/ FID and ECD, XRF, Kit),
		Foxboro OVA-1000 PID
New Orleans, LA	Hendree Court	On site lab (GC w/ FID and ECD, XRF, Kit),
		Foxboro OVA-1000 PID
Shreveport, LA	Fairgrounds Parcels	PID
Richmond, CA	Terminal I - Petromark	Draeger tubes, PID, Gore Sorber soil gas
		sampler
Richmond, CA	Marina Bay Parcels - WWII shipyards	
Richmond, CA	Point Molate Naval Fuel Station	SCAPS-ROST, XRF, 3-D electromagnetic
		tool, Waterloo Profiler, Geoviz CPT fiberoptic
		GW monitoring, LIBS for metals
Stockton, CA	Weber Block	PID
San Francisco, CA	Pacific Bell Park	None
Falls City, OR	Atlas Mill	None
Harlan, OR	Old Harlan Mill	None
Portland, OR	North Marine Drive	
,		Nono
Portland, OR	Port of Portland Terminal 4	None
Portland, OR	Portland Shipyard	Nege
White City, OR Bellingham, WA	Former Whetstone Landfill Olivine Property	None PID
	LUIVIDA Property	

City	Site	Known Field-Portable Tools
Bellingham, WA	Roeder Avenue Landfill	PID
Private assessed properties (32)		
Chicopee, MA	Dac Hur/Hamden Steel	
Lawrence, MA	Lawrence Textile	
Lawrence, MA	Everett Mills	
Buffalo, NY	LTV Steel hydroponic tomato	
St. Joseph, MI	Whirlpool Property	HNU, others known but not reported
Tallmadge, OH	Simcox Steel and Grinding Co.	TINO, others known but not reported
Toledo, OH	Chevron Refinery	
Baytown, TX	EPC - Nitrogen Benzene Transfer Station	
Channelview, TX	Hutchison-Hayes International	
Channelview, TX	Zapata Offshore Property	OVA (soil vapor)
Channelview, TX	KOCH Refining Terminal	PID
Corpus Christi, TX	Keeper's Locker, Inc.	FID
Galena Park, TX	Woodhouse Terminal - Port of Houston	
Galveston, TX		
	Tatsumi USA/Todd Shipyard Facility	
Galveston, TX	SPTCo Galveston Wharves Site	
Houston, TX	Lafarge - Clinton Drive Facility	
Houston, TX	Unoccupied Sandblasting/Painting Site	
Houston, TX	Foster Products Corporation	GasTech GT400 Soil gas monitor (CH4), PID
Ingleside, TX	Ingleside Offshore Services Property	
Lynchburg, TX	Channel Shipyard, Inc.	
Port Isabel, TX	Amerada Hess Refinery	
Omaha, NE	ASARCO	
Portland, OR	Triangle North Portland Yard/Riedel	
Portland, OR	GASČO/NWNG	
Portland, OR	Elf Atochem	
Portland, OR	Time Oil Company	
Portland, OR	Mobil Oil	
Portland, OR	Gunderson	
Portland, OR	Moody Avenue Property	
		On site lab (GC w/ FID and ECD, XRF, Kit),
DuPont, WA	Former Du Pont Explosives Plant	PID and other field screening tools
Seattle, WA	Lake Union Steam Plant	
Ketchican, AK	Pulp Mill	PID
<u>Key</u>		
Field Screening tools		
PID: Photoionization detector*		
FID: Flame Ionization Detector (par	t of PID)	
Draeger tubes		
Soil gas monitors		
HNU: Type of soil gas monitor		
OVA: Type of soil gas monitor		
CPT: Fiberoptic groundwater moni	tor	
*- while still field screening devices,		
On-site Analysis tools		
GC: Gas Chromatography unit		
FID: Flame Ionization Detector (par	t of GC)	
ECD: Electron Capture Detector (par		
XRF: X-ray fluorescence spectrome		
Kit: Immunoassay Kit for a specific		
	on and Analysis Penetrometer System-Rapid Opti	cal Screening Tool
LIBS: Laser-induced spectroscopy		

Table A-6. Contaminants		
City	Site	Contaminants (Suspected in Italics)
Publicly owned properties (65)	Janking Jole/Plugfich hollpork	
Bridgeport, CT	Jenkins Isle/Bluefish ballpark	Motolo, Ha, TDH plumo from off site
Danbury, CT	Kohanza Brook/Barnum Court	Metals, Hg, TPH plume from off-site
Danbury, CT	Mallory Hat Factory	Soil: Hg, asbestos, Pb, As. GW: TPH
Middletown, CT	Portland Chemical	CI Solvents, VOCs, PCBs
Middletown, CT	Peterson Oil Company	BTEX, other hydrocarbons
Norwich, CT	Marina	
Lawrence, MA	Oxford Paper Company	Cl Solvents, dioxin, furans
Lawrence, MA	Atlantic Power	
Lowell, MA	Baseball Stadium	Coal tar ash
Lowell, MA	Tsongas Arena	Coal tar ash, TPH
Lynn, MA	Beacon Chevrolet	Soil, GW: PAH, TPH, metals
Buffalo, NY	Hanna Furnace/Union Ship Canal	Soil: SVOCs, inorganics, PCBs, VOCs. GW: Inorganics, VOCs. Sed: not tested.
Buffalo, NY	Squaw Isl. USACE dredge disposal area	VOCs, SVOCs, metals
Glen Cove, NY	Captains Cove Condominiums	Soil: PCBs, VOCs, inorganics. Sed: SVOCs,
		metals, phthalates
Ogdensburg, NY	Municipal Arena	
Ogdensburg, NY	Diamond International Site	Solvents, VOCs, SVOCs, asbestos
Ogdensburg, NY	Lighthouse Point	
Ogdensburg, NY	Former tank farm	TPH, metals
Cape Charles/Northampton County,		
VA		
Pittsburgh, PA	LTV South Side Steel works	Soil: As, Cr, Ni, Pb, Zn, SVOCs, PCBs, TPH. GW: contaminated
Pittsburgh, PA	Washington's Landing/Herr Island parcels	No contamination
D'III II III DA	1, 2a, 2b, 3, 4, 5, 6, 7, 8	
Pittsburgh, PA	Washington's Landing/Herr Island parcels	Soil: VOC, SVOC, PCBs, PAHs
	10, 11south, 12	
Pittsburgh, PA	Duquesne Slag - 9 mile run	Cr, metals, sewage discharge
Pittsburgh, PA	Pittsburgh Tech Center	Soil: FeCN plume at 25ft depth, tar
East Point, GA	Cotton Mill waste lagoon	VOCs, PCBs
East Moline, IL	City landfill	Soil: VOC, SVOC, PCBs, PAHs
Kalamazoo, MI	Auto Ion Area, Mills Street	CN, Cr
Kalamazoo, MI	Riverfront BRI Site (CP South)	TPH, metals
St. Joseph, MI	Auto Specialties Site (parcel 1S)	TPH, dissolved/undissolved metals, PAHs
Benton Harbor, MI	Lk MI Coll Tech Center	
Traverse City, MI	Traverse City Iron Works	Metals
Southern Ohio Port Authority, OH	Empire Detroit Steel Mill (VCP 16.8 ac)	Asbestos, Pb, metals, PCBs, petroleum
Southern Ohio Port Authority, OH	Empire Detroit Steel Mill (3 parcels)	
Kenosha, WI	Harborpark Center - Fmr Chrysler	Asbestos, PCBs
Kansas City, MO	Riverfront Park Port Authority Project	
New Orleans, LA	Saratoga Street	VOCs: BTEX, 1,2,4-trimethylbenzene; 2,3,5-
	Ŭ	trimethylbenzene; MTBE; TPH. SVOCs: PAH
		and diesel. PCBs, pesticides, dioxins, furans,
		and metals
New Orleans, LA	Powers Junction	VOCs: BTEX, 1,2,4-trimethylbenzene; 2,3,5-
		trimethylbenzene; MTBE; TPH. SVOCs: PAH
		and diesel. PCBs, pesticides, dioxins, furans,
		and metals
New Orleans, LA	Hendree Court	VOCs: BTEX, 1,2,4-trimethylbenzene; 2,3,5-
INEW OIICAIIS, LA		-
		trimethylbenzene; MTBE; TPH. SVOCs: PAH
		and diesel. PCBs, pesticides, dioxins, furans,
Obvious and L.A.		and metals
Shreveport, LA	Fairgrounds parcels	TPH, VOCs
Richmond, CA	Terminal I - Petromark	VOCs, PCB, metals
Richmond, CA	Marina Bay Parcels - WWII shipyards	VOCs, metals, acids

City	Site	Contaminants (Suspected in Italics)
Richmond, CA	Point Molate Naval Fuel Station	TPH, metals, PCBs, solvents
Stockton, CA	Weber Block	
San Francisco, CA	Pacific Bell Park	Pb
Falls City, OR	Atlas Mill	As, Be, PAH, PCB, solvents, pesticides
Harlan, OR	Old Harlan Mill	Ba, Be, Cr, Mn, Ni, VOCs, SVOCs, TPH,
		pesticides, PCBs
Portland, OR	North Marine Drive	Pesticides
Portland, OR	Port of Portland Terminal 4	TPH, metals, PAHs
Portland, OR	Portland Shipyard	TPH, PCBs, TBT, metals, PAHs
White City, OR	Former Whetstone Landfill	Dioxin, benzo(b)fluoranthene, other PAH, metal,
White City, On	Former whetstone Landin	VOC
Bellingham, WA	Olivine Property	Soil: PAHs, VOCs, phthalates, TPH. GW: Cr.
Beilingham, WA	Olivine Froperty	
Bellingham, WA	Roeder Avenue Landfill	Sed in Bay: Hg, 4-methylphenol, phenol
Beilingham, WA	Roeder Avenue Landilli	Soil: VOCs, Pb, Zn, Cu. GW: Cr. Sed in Bay:
Namiah OT		Hg, 4-methylphenol, phenol
Norwich, CT	Falls Ave. Mill, Thames River	
Yonkers, NY	Alexander Street Waterfront (22 ac)	
Clearwater, FL	Stevenson Creek junkyard	Soil (suspected): VOCs, SVOCs, metals. Sed:
		PAHs, pesticides
Kalamazoo, MI	Consumers Power North	TPH, metals
Benton Harbor, MI	Former Superior Steel	Soil (suspected): Metals, acids, VOCs, SVOCs. GW: free TPH
Benton Harbor, MI	Malleable Site	Prev baseline survey uncovered TCE plume,
		FeCN, Hg, Cr
Benton Harbor, MI	CSX Railway Site	
Girard, OH	Ohio Leather Company	
Omaha, NE	City Dock Board	TPH, PCBs, metals, PAHs
Omaha, NE	Freedom Park Landfill	VOCs, SVOCs, metals
Cedar Rapids, IA	Meat rendering and other facilities	
Portland, OR	Willamette Cove Park	Prev baseline survey disc metals, tributyltin,
ronand, orr	Windmette Oove Fank	PAHs, PCBs
Portland, OR	U.S. Government Moorings	Prev baseline survey disc PAHs, pesticides,
r ontand, on	0.0. doveniment moonings	metals, tributyltin
Privately owned properties (38)		
Chicopee, MA	Dac Hur/Hamden Steel	TPH plume into river
Lawrence, MA	Lawrence Textile	
Lawrence, MA	Everett Mills	
Buffalo, NY	LTV Steel hydroponic tomato	ТРН
St. Joseph, MI	Whirlpool Property	Pb, Cr, As
Tallmadge, OH	Simcox Steel and Grinding Co.	FD, CI, AS
Toledo, OH	Chevron Refinery	
Baytown, TX	EPC - Nitrogen Benzene Transfer Station	ТРН
Channelview, TX Channelview, TX	Hutchison-Hayes International	TPH, metals
	Zapata Offshore Property	
Channelview, TX	KOCH Refining Terminal	BTEX, TPH
Corpus Christi, TX	Keeper's Locker, Inc.	BTEX, TPH
Galena Park, TX	Woodhouse Terminal - Port of Houston	TPH
Galveston, TX	Tatsumi USA/Todd Shipyard Facility	01/00-
Galveston, TX	SPTCo Galveston Wharves Site	SVOCs
Houston, TX	Lafarge - Clinton Drive Facility	TPH, PAHs, metals
Houston, TX	Unoccupied Sandblasting/Painting Site	VOCs, metals, TCE plume
Houston, TX	Foster Products Corporation	Migrated TCE plume from Sandblasting site,
		metals, VOCs
Ingleside, TX	Ingleside Offshore Services Property	BTEX, TPH
Lynchburg, TX	Channel Shipyard, Inc.	TPH, chlorinated solvents
Port Isabel, TX	Amerada Hess Refinery	TPH, benzene, metals

City	Site	Contaminants (Suspected in Italics)
Omaha, NE	ASARCO	Soil (susp): Metals, PAHs, PCBs. Sed (known):
		Pb (to 14000ppm), As, Hg, Ag, Zn, PCB,
		dieldrin
Portland, OR	Triangle North Portland Yard/Riedel	PAHs, PCBs, TBT, TPH, VOCs, metals
Portland, OR	GASČO/NWNG	TPH and oil gasification byproducts
Portland, OR	Elf Atochem	DDT, DDD, DDE, chlorobenzene
Portland, OR	Time Oil Company	PCP
Portland, OR	Mobil Oil	ТРН
Portland, OR	Gunderson	Metals, PCBs, TCA, toluene, TPH
Portland, OR	Moody Avenue Property	DDT, DDE, DDD, PAH, Pb, PCBs, TPH
DuPont, WA	Former Du Pont Explosives Plant	Pb, TPH, PCBs, VOCs, SVOCs, metals
Seattle, WA	Lake Union Steam Plant	Asbestos, TPH, PCBs, Pb
Ketchican, AK	Pulp Mill	TPH, metals, VOCs
Chicopee, MA	Foundry w/ lead contamination	Pb (known), Metals, PCBs
Glen Cove, NY	Bona-Fide Ready Mix	
Glen Cove, NY	A-1 Carting	
Glen Cove, NY	Gladsky Marine Salvage	
Glen Cove, NY	Hawkins Cove (Doxey)	
Hennepin County, MN	Chemical Marketing Corporation	TPH, solvents
Indeterminate Ownership (13)		
Lowell. MA	Davison Street Lots	
New Bedford, MA	Sites to be determined	
Charleston, SC	Sites to be determined	
Jacksonville. FL	Sites to be determined	
Waukegan, IL	Madison Street properties	
Muskegon, MI	Shoreline Project - multiple properties	Soils: varies by property. Previous sediment
		survey in Muskegon Lake: Metals, PAHs, PCBs
Youngstown, OH	Six mile riparian corridor	
Youngstown, OH	34 acre industrial park	
Youngstown, OH	40-acre res/light commercial	
Youngstown, OH	29-acre vacant ind park	
Youngstown, OH	30-acre former steel mill	Metals, acids, VOCs, SVOCs
Coralville, IA	Iowa River Power Plant/Assoc. Parcels	
Tacoma, WA	Thea Foss Wtwy - multiple properties	
Кеу		
Contaminant data usually reflect so	il media unless otherwise noted	
-	n all media - use professional judgement.	
See matrix key for contaminant abb	1 , 0	
dee maint key for contaminant abt		
S: soil		
GW: groundwater		
Sed: aqueous sediment		

Table A-7. Remediation		
City	Site	Remediation Stage, Method
Publicly owned properties (65)		
Bridgeport, CT	Jenkins Isle/Bluefish ballpark	complete, cap
Danbury, CT	Kohanza Brook/Barnum Court	planned, phytoremediation demo
Danbury, CT	Mallory Hat Factory	
Middletown, CT	Portland Chemical	
Middletown, CT	Peterson Oil Company	planned phase III
Norwich, CT	Marina	complete, dig/haul
Lawrence, MA	Oxford Paper Company	· · · ·
Lawrence, MA	Atlantic Power	
Lowell, MA	Baseball Stadium	complete, cap
Lowell, MA	Tsongas Arena	complete, cap
Lynn, MA	Beacon Chevrolet	planned phase III
Buffalo, NY	Hanna Furnace/Union Ship Canal	planned
Buffalo, NY	Squaw Isl. USACE dredge disposal area	removal, natural recovery with wetlands
Glen Cove, NY	Captains Cove Condominiums	in progress, \$4.9M state superfund, using innovative technologies
Ogdensburg, NY	Municipal Arena	
Ogdensburg, NY	Diamond International Site	in progress, soil removal
Ogdensburg, NY	Lighthouse Point	
Ogdensburg, NY	Former tank farm	
Cape Charles/Northampton	Town Parcel	planning stages
County, VA		
Pittsburgh, PA	LTV South Side Steel works	complete, cap and GW treat
Pittsburgh, PA	Washington's Landing/Herr Island parcels 1, 2a, 2b, 3, 4, 5, 6, 7, 8	none needed
Pittsburgh, PA	Washington's Landing/Herr Island parcels 10, 11south, 12	complete, cap, on site CDF
Pittsburgh, PA	Duquesne Slag - 9 mile run	planned, includes wetlands for stream
Pittsburgh, PA	Pittsburgh Tech Center	none needed
East Point, GA	Cotton Mill waste lagoon	
East Moline, IL	City landfill	
Kalamazoo, MI	Auto Ion Area, Mills Street	
Kalamazoo, MI	Riverfront BRI Site (CP South)	in progress
St. Joseph, MI	Auto Specialties Site (parcel 1S)	complete, dig/haul
Benton Harbor, MI	Lk MI Coll Tech Center	complete, dig/haul, bldg as cap
Traverse City, MI	Traverse City Iron Works	
	Empire Detroit Steel Mill (VCP 16.8 ac)	complete, dig/haul, NFA
	Empire Detroit Steel Mill (3 parcels)	
Kenosha, WI		complete, cap/dig
Kansas City, MO	Riverfront Park Port Authority Project	
New Orleans, LA	Saratoga Street	
New Orleans, LA	Powers Junction	
New Orleans, LA	Hendree Court	eres de la la la constale
Shreveport, LA	Fairgrounds parcels	complete, bldg cap/dig
Richmond, CA	Terminal I - Petromark	completed costions, dis/hour
Richmond, CA	Marina Bay Parcels - WWI shipyards	completed sections, dig/haul
Richmond, CA	Point Molate Naval Fuel Station	planning stages
Stockton, CA	Weber Block	planning stages
San Francisco, CA	Pacific Bell Park	complete, cdf, cap complete, NFA
Falls City, OR	Atlas Mill Old Harlan Mill	
Harlan, OR Bortland, OR		planning stages for UST, soils
Portland, OR	North Marine Drive	complete, cap with road
Portland, OR	Port of Portland Terminal 4	in progress - completed sediment dredging; interim bioslurping ongoing
Portland, OR	Portland Shipyard	planning stages for soil and sed
White City, OR	Former Whetstone Landfill	planning stages
Bellingham, WA	Olivine Property	planning stages

City	Site	Remediation Stage, Method
Bellingham, WA	Roeder Avenue Landfill	planning stages
Norwich, CT	Falls Ave. Mill, Thames River	
Yonkers, NY	Alexander Street Waterfront (22 ac)	
Clearwater, FL	Stevenson Creek junkyard	
Kalamazoo, MI	Consumers Power North	
Benton Harbor, MI	Former Superior Steel	
Benton Harbor, MI	Malleable Site	
Benton Harbor, MI	CSX Railway Site	
Girard, OH	Ohio Leather Company	
Omaha, NE	City Dock Board	
Omaha, NE	Freedom Park Landfill	
Cedar Rapids, IA	Meat rendering and other facilities	
Portland, OR	Willamette Cove Park	
Portland, OR	U.S. Government Moorings	
Privately owned properties (38)	, and the second s	
Chicopee, MA	Dac Hur/Hamden Steel	complete, GW pump/treat, Soil dig/haul
Lawrence, MA	Lawrence Textile	
Lawrence, MA	Everett Mills	
Buffalo, NY	LTV Steel hydroponic tomato	complete, dig/haul
St. Joseph, MI	Whirlpool Property	planned
Tallmadge, OH	Simcox Steel and Grinding Co.	complete, NFA
Toledo, OH	Chevron Refinery	complete, NFA
Baytown, TX	EPC - Nitrogen Benzene Transfer Statio	
Channelview, TX	Hutchison-Hayes International	complete, NFA
Channelview, TX	Zapata Offshore Property	Withdrew from VCP
Channelview, TX	KOCH Refining Terminal	
Corpus Christi, TX	Keeper's Locker, Inc.	
Galena Park, TX	Woodhouse Terminal - Port of Houston	complete, NFA
Galveston, TX	Tatsumi USA/Todd Shipyard Facility	Withdrew from VCP
Galveston, TX	SPTCo Galveston Wharves Site	
Houston, TX	Lafarge - Clinton Drive Facility	complete, NFA
Houston, TX	Unoccupied Sandblasting/Painting Site	
Houston, TX	Foster Products Corporation	
Ingleside, TX	Ingleside Offshore Services Property	
Lynchburg, TX	Channel Shipyard, Inc.	
Port Isabel, TX	Amerada Hess Refinery	in progress
Omaha, NE	ASARCO	proposed cap, no gw remediation
Portland, OR	Triangle North Portland Yard/Riedel	planning stages for soils
Portland, OR Portland, OR	GASCO/NWNG Elf Atochem	planning stages for all media
Portland, OR		complete for soil: removal, slurry, incinerate
-	Time Oil Company	
Portland, OR	Mobil Oil	in progress, SVE, sparging
Portland, OR	Gunderson	in progress, SVE
Portland, OR	Moody Avenue Property	complete, dig/haul, cap
DuPont, WA	Former Du Pont Explosives Plant	complete
Seattle, WA	Lake Union Steam Plant	complete
Ketchican, AK	Pulp Mill	
Chicopee, MA	Foundry w/ lead contamination	planned
Glen Cove, NY	Bona-Fide Ready Mix	
Glen Cove, NY	A-1 Carting	
Glen Cove, NY	Gladsky Marine Salvage	
Glen Cove, NY	Hawkins Cove (Doxey)	
Hennepin County, MN	Chemical Marketing Corporation	planned interim action, phytoremediation demo

City	Site	Remediation Stage, Method			
<u>Кеу</u>					
Remediation listed is for soils unless otherwise noted. SVE - Soil Vapor Extraction					
CDF - Confined Disposal Facility					
NFA - post-remediation, No Further Action required agreement between owner, state					

Table A-8. Remedia	ation	
City	Site	Sediment sampling
Danbury, CT	Kohanza Brook Property	Complete, grab sampling
Danbury, CT	Mallory Hat Factory	Complete, grab sampling
Buffalo, NY	Hanna Furnace/Union Ship Canal	Ongoing, USACE channel work
Glen Cove, NY	Captains Cove Condominiums	Ongoing under separate USACE dredging program incorportated into redevelopment
Glen Cove, NY	Bona-Fide Ready Mix	Baseline areawide sed assess in channel, ongoing USACE work
Glen Cove, NY	A-1 Carting	Baseline areawide sed assess in channel, ongoing USACE work
Glen Cove, NY	Gladsky Marine Salvage	Baseline areawide sed assess in channel, ongoing USACE work
Glen Cove, NY	Hawkins Cove (Doxey)	Baseline areawide sed assess in channel, ongoing USACE work
Ogdensburg, NY	Diamond International Site	Planned, applied for funding
Pittsburgh, PA	Duquesne Slag - 9 mile run	Completed, grab and core
Clearwater, FL	Stevenson Creek junkyard	Planned, USACE channel work
Kalamazoo, MI	Riverfront BRI Site (CP South)	Completed under Superfund investigation of Kalamazoo River, USACE work also ongoing
Omaha, NE	ASARCO	Nearshore baseline grab sampling completed by owner
Kansas City, MO	Riverfront Port Authority Park Project	USACE areawide assessment
Stockton, CA	Weber Block	Completed, grab and core sampling
Harlan, OR	Old Harlan Mill	Completed, grab and core sampling
Portland, OR	Willamette Cove	ODEQ investigation - areawide multimethod sediment assessment
Portland, OR	U.S. Government Moorings	ODEQ investigation - areawide multimethod sediment assessment
Portland, OR	Triangle North Portland Yard/Riedel	ODEQ investigation - areawide multimethod sediment assessment
Portland, OR	Port of Portland Terminal 4	ODEQ investigation - areawide multimethod sediment assessment
Portland, OR	GASCO/NWNG	ODEQ investigation - areawide multimethod sediment assessment
Portland, OR	Elf Atochem	ODEQ investigation - areawide multimethod sediment assessment
Portland, OR	Portland Shipyard	ODEQ investigation - areawide multimethod sediment assessment
Portland, OR	Time Oil Company	ODEQ investigation - areawide multimethod sediment assessment
Portland, OR	Mobil Oil	ODEQ investigation - areawide multimethod sediment assessment
Portland, OR	Gunderson	ODEQ investigation - areawide multimethod sediment assessment
Portland, OR	Linnton Oil Fire Training Grounds	ODEQ investigation - areawide multimethod sediment assessment
White City, OR	Former Whetstone Landfill	Completed, grab sampling
Bellingham, WA	Olivine Property Roeder Avenue Landfill	Bellingham Bay Pilot - areawide sediment assessment
Bellingham, WA Seattle, WA	Lake Union Steam Plant	Bellingham Bay Pilot - areawide sediment assessment
Tacoma, WA	Thea Foss Wtwy - multiple properties	Completed Completed under Superfund investigation of channel and bay
racoma, wA	Known sediment non-samplers	
	Known sediment non-samplers	
Lvnn, MA		
Lynn, MA Pittsburah. PA	Beacon Chevrolet	
Lynn, MA Pittsburgh, PA Pittsburgh, PA	Beacon Chevrolet LTV South Side Steel works Washington's Landing/Herr Island parcels	
Pittsburgh, PA	Beacon Chevrolet LTV South Side Steel works Washington's Landing/Herr Island parcels 1, 2a, 2b, 3, 4, 5, 6, 7, 8 Washington's Landing/Herr Island parcels	
Pittsburgh, PA Pittsburgh, PA Pittsburgh, PA	Beacon Chevrolet LTV South Side Steel works Washington's Landing/Herr Island parcels 1, 2a, 2b, 3, 4, 5, 6, 7, 8 Washington's Landing/Herr Island parcels 10, 11south, 12	
Pittsburgh, PA Pittsburgh, PA Pittsburgh, PA Pittsburgh, PA	Beacon Chevrolet LTV South Side Steel works Washington's Landing/Herr Island parcels 1, 2a, 2b, 3, 4, 5, 6, 7, 8 Washington's Landing/Herr Island parcels 10, 11south, 12 Pittsburgh Tech Center	
Pittsburgh, PA Pittsburgh, PA Pittsburgh, PA Pittsburgh, PA East Point, GA	Beacon Chevrolet LTV South Side Steel works Washington's Landing/Herr Island parcels 1, 2a, 2b, 3, 4, 5, 6, 7, 8 Washington's Landing/Herr Island parcels 10, 11south, 12 Pittsburgh Tech Center Cotton Mill waste lagoon	
Pittsburgh, PA Pittsburgh, PA Pittsburgh, PA Pittsburgh, PA East Point, GA East Moline, IL	Beacon Chevrolet LTV South Side Steel works Washington's Landing/Herr Island parcels 1, 2a, 2b, 3, 4, 5, 6, 7, 8 Washington's Landing/Herr Island parcels 10, 11south, 12 Pittsburgh Tech Center Cotton Mill waste lagoon City landfill	*_ Come may assess in St. Joseph if their dradging project linked to
Pittsburgh, PA Pittsburgh, PA Pittsburgh, PA Pittsburgh, PA East Point, GA East Moline, IL St. Joseph, MI*	Beacon Chevrolet LTV South Side Steel works Washington's Landing/Herr Island parcels 1, 2a, 2b, 3, 4, 5, 6, 7, 8 Washington's Landing/Herr Island parcels 10, 11south, 12 Pittsburgh Tech Center Cotton Mill waste lagoon City landfill Auto Specialties Site	* - Corps may assess in St. Joseph if their dredging project linked to
Pittsburgh, PA Pittsburgh, PA Pittsburgh, PA East Point, GA East Moline, IL St. Joseph, MI* St. Joseph, MI*	Beacon Chevrolet LTV South Side Steel works Washington's Landing/Herr Island parcels 1, 2a, 2b, 3, 4, 5, 6, 7, 8 Washington's Landing/Herr Island parcels 10, 11south, 12 Pittsburgh Tech Center Cotton Mill waste Iagoon City landfill Auto Specialties Site Whirlpool Property	* - Corps may assess in St. Joseph if their dredging project linked to ongoing shoreline redevelopment is approved
Pittsburgh, PA Pittsburgh, PA Pittsburgh, PA East Point, GA East Moline, IL St. Joseph, MI* St. Joseph, MI*	Beacon Chevrolet LTV South Side Steel works Washington's Landing/Herr Island parcels 1, 2a, 2b, 3, 4, 5, 6, 7, 8 Washington's Landing/Herr Island parcels 10, 11south, 12 Pittsburgh Tech Center Cotton Mill waste lagoon City landfill Auto Specialties Site Whirlpool Property Former Superior Steel	
Pittsburgh, PA Pittsburgh, PA Pittsburgh, PA East Point, GA East Moline, IL St. Joseph, MI* St. Joseph, MI* St. Joseph, MI* St. Joseph, MI*	Beacon Chevrolet LTV South Side Steel works Washington's Landing/Herr Island parcels 1, 2a, 2b, 3, 4, 5, 6, 7, 8 Washington's Landing/Herr Island parcels 10, 11south, 12 Pittsburgh Tech Center Cotton Mill waste lagoon City landfill Auto Specialties Site Whirlpool Property Former Superior Steel Malleable Site	
Pittsburgh, PA Pittsburgh, PA Pittsburgh, PA East Point, GA East Moline, IL St. Joseph, MI* St. Joseph, MI* St. Joseph, MI* St. Joseph, MI* St. Joseph, MI*	Beacon Chevrolet LTV South Side Steel works Washington's Landing/Herr Island parcels 1, 2a, 2b, 3, 4, 5, 6, 7, 8 Washington's Landing/Herr Island parcels 10, 11south, 12 Pittsburgh Tech Center Cotton Mill waste Iagoon City landfill Auto Specialties Site Whirlpool Property Former Superior Steel Malleable Site CSX Railway Site	
Pittsburgh, PA Pittsburgh, PA Pittsburgh, PA East Point, GA East Moline, IL St. Joseph, MI* St. Joseph, MI* St. Joseph, MI* St. Joseph, MI*	Beacon Chevrolet LTV South Side Steel works Washington's Landing/Herr Island parcels 1, 2a, 2b, 3, 4, 5, 6, 7, 8 Washington's Landing/Herr Island parcels 10, 11south, 12 Pittsburgh Tech Center Cotton Mill waste lagoon City landfill Auto Specialties Site Whirlpool Property Former Superior Steel Malleable Site	
Pittsburgh, PA Pittsburgh, PA Pittsburgh, PA East Point, GA East Moline, IL St. Joseph, MI* St. Joseph, MI* St. Joseph, MI* St. Joseph, MI* St. Joseph, MI* New Orleans, LA	Beacon Chevrolet LTV South Side Steel works Washington's Landing/Herr Island parcels 1, 2a, 2b, 3, 4, 5, 6, 7, 8 Washington's Landing/Herr Island parcels 10, 11south, 12 Pittsburgh Tech Center Cotton Mill waste lagoon City landfill Auto Specialties Site Whirlpool Property Former Superior Steel Malleable Site CSX Railway Site Saratoga Street	
Pittsburgh, PA Pittsburgh, PA Pittsburgh, PA East Point, GA East Moline, IL St. Joseph, MI* St. Joseph, MI* St. Joseph, MI* St. Joseph, MI* St. Joseph, MI* New Orleans, LA New Orleans, LA	Beacon Chevrolet LTV South Side Steel works Washington's Landing/Herr Island parcels 1, 2a, 2b, 3, 4, 5, 6, 7, 8 Washington's Landing/Herr Island parcels 10, 11south, 12 Pittsburgh Tech Center Cotton Mill waste lagoon City landfill Auto Specialties Site Whirlpool Property Former Superior Steel Malleable Site CSX Railway Site Saratoga Street Powers Junction	
Pittsburgh, PA Pittsburgh, PA Pittsburgh, PA Pittsburgh, PA East Point, GA East Moline, IL St. Joseph, MI* St. Joseph, MI* St. Joseph, MI* St. Joseph, MI* St. Joseph, MI* New Orleans, LA New Orleans, LA	Beacon Chevrolet LTV South Side Steel works Washington's Landing/Herr Island parcels 1, 2a, 2b, 3, 4, 5, 6, 7, 8 Washington's Landing/Herr Island parcels 10, 11south, 12 Pittsburgh Tech Center Cotton Mill waste lagoon City landfill Auto Specialties Site Whirlpool Property Former Superior Steel Malleable Site CSX Railway Site Saratoga Street Powers Junction Hendree Court	
Pittsburgh, PA Pittsburgh, PA Pittsburgh, PA Pittsburgh, PA East Point, GA East Moline, IL St. Joseph, MI* St. Joseph, MI* St. Joseph, MI* St. Joseph, MI* New Orleans, LA New Orleans, LA New Orleans, LA	Beacon Chevrolet LTV South Side Steel works Washington's Landing/Herr Island parcels 1, 2a, 2b, 3, 4, 5, 6, 7, 8 Washington's Landing/Herr Island parcels 10, 11south, 12 Pittsburgh Tech Center Cotton Mill waste lagoon City landfill Auto Specialties Site Whirlpool Property Former Superior Steel Malleable Site CSX Railway Site Saratoga Street Powers Junction Hendree Court Fairgrounds Parcels	
Pittsburgh, PA Pittsburgh, PA Pittsburgh, PA Pittsburgh, PA East Point, GA East Moline, IL St. Joseph, MI* St. Joseph, MI* St. Joseph, MI* St. Joseph, MI* New Orleans, LA New Orleans, LA Shreveport, LA Channelview, TX	Beacon Chevrolet LTV South Side Steel works Washington's Landing/Herr Island parcels 1, 2a, 2b, 3, 4, 5, 6, 7, 8 Washington's Landing/Herr Island parcels 10, 11south, 12 Pittsburgh Tech Center Cotton Mill waste lagoon City landfill Auto Specialties Site Whirlpool Property Former Superior Steel Malleable Site CSX Railway Site Saratoga Street Powers Junction Hendree Court Fairgrounds Parcels Zapata Offshore Property	
Pittsburgh, PA Pittsburgh, PA Pittsburgh, PA East Point, GA East Moline, IL St. Joseph, MI* St. Joseph, MI* St. Joseph, MI* St. Joseph, MI* St. Joseph, MI* New Orleans, LA New Orleans, LA Shreveport, LA Channelview, TX Richmond, CA	Beacon Chevrolet LTV South Side Steel works Washington's Landing/Herr Island parcels 1, 2a, 2b, 3, 4, 5, 6, 7, 8 Washington's Landing/Herr Island parcels 10, 11south, 12 Pittsburgh Tech Center Cotton Mill waste lagoon City landfill Auto Specialties Site Whirlpool Property Former Superior Steel Malleable Site CSX Railway Site Saratoga Street Powers Junction Hendree Court Fairgrounds Parcels Zapata Offshore Property Terminal I - Petromark	
Pittsburgh, PA Pittsburgh, PA Pittsburgh, PA East Point, GA East Moline, IL St. Joseph, MI* St. Joseph, MI* St. Joseph, MI* St. Joseph, MI* St. Joseph, MI* New Orleans, LA New Orleans, LA New Orleans, LA Shreveport, LA Channelview, TX Richmond, CA San Francisco, CA	Beacon Chevrolet LTV South Side Steel works Washington's Landing/Herr Island parcels 1, 2a, 2b, 3, 4, 5, 6, 7, 8 Washington's Landing/Herr Island parcels 10, 11south, 12 Pittsburgh Tech Center Cotton Mill waste Iagoon City landfill Auto Specialties Site Whirlpool Property Former Superior Steel Malleable Site CSX Railway Site Saratoga Street Powers Junction Hendree Court Fairgrounds Parcels Zapata Offshore Property Terminal I - Petromark Pacific Bell Park Atlas Mill North Marine Drive	
Pittsburgh, PA Pittsburgh, PA Pittsburgh, PA East Point, GA East Moline, IL St. Joseph, MI* St. Joseph, MI* St. Joseph, MI* St. Joseph, MI* St. Joseph, MI* St. Joseph, MI* New Orleans, LA New Orleans, LA New Orleans, LA Shreveport, LA Channelview, TX Richmond, CA San Francisco, CA Falls City, OR	Beacon Chevrolet LTV South Side Steel works Washington's Landing/Herr Island parcels 1, 2a, 2b, 3, 4, 5, 6, 7, 8 Washington's Landing/Herr Island parcels 10, 11south, 12 Pittsburgh Tech Center Cotton Mill waste lagoon City landfill Auto Specialties Site Whirlpool Property Former Superior Steel Malleable Site CSX Railway Site Saratoga Street Powers Junction Hendree Court Fairgrounds Parcels Zapata Offshore Property Terminal I - Petromark Pacific Bell Park Atlas Mill	

		Adj/Proximate NPL Site (5mi rad) that		
City	Brownfield or VCP or Other Site	may also impact sediments	NPL Site Contaminants	Status
New Bedford, MA	Sites to be determined	New Bedford Harbor (sediment)	PCBs, Cd, Pb, Cu, Cr	Р
Glen Cove, NY	Captains Cove Condominiums	LiTungsten	low-level rad, U, Ra, Th, PCBs, VOCs, inorganics	Р
		Mattiace Petrochemical	VOCs, TCE, ethylbenzene, xylene, PCBs	F
Charleston, SC	Sites to be determined	Koppers Co wood treatment	PAHs, pentachlorophenol, dioxin, As, Pb	Р
Jacksonville, FL	Sites to be determined	Jacksonville Naval Air Station	Soil/GW: TCE, DCE, TetraCE, PCB, Cd, Cr, Pb, Cu, Hg. Sed: Pb, Cr, Cd	Р
Waukegan, IL	Madison Street properties	Outboard Marine/Waukegan Harbor	Soil/GW: PCB, PAH, NH3, As, phenol. Sed: PCB	Sed: F, Soil: P
Kalamazoo, MI	Auto Ion Area, Mills Street	Auto Ion Chemicals (State owned parcel)	Soil: Cr, As, Cd, Pb, Ni, CN, PAH. Sed: Cr, Ni, CN, Cl. GW: VOCs, As, Cr, Pb, Ni	F
	Consumers Power North	Allied Paper/Portage Creek upstream pollution of Kalamazoo Riv.	Sed: PCB	Р
	Riverfront BRI Site (CP South)			
St. Joseph, MI	Auto Specialties Site			
• *	Whirlpool Property			
	Former Superior Steel	Aircraft Components (Paw Paw Riv)	Radioactive material	Р
	Malleable Site	· · · · · · · · · · · · · · · · · · ·		
	CSX Railway Site			
Cedar Rapids, IA	Meat rendering and other facilities	Electro-Coatings, Inc.	GW: Hexavalent Cr, Cd, Ni, VOCs	F
Richmond, CA	Terminal I - Petromark	United Heckathorn Co.	Sed: PCB (DDT, dieldrin)	F
,	Marina Bay Parcels - WWII shipyards			
	Point Molate Naval Fuel Station	Liquid Gold Oil Corp	Soil: Pb, hydrocarbons	F
San Francisco, CA	Pacific Bell Park	Hunters Point Naval Shipyard	GW/SW and Sed: Fuels, PCBs, metals, VOCs. Soil: all of previous and asbestos	Р
Portland, OR	Willamette Cove Park	McCormick and Baxter Creosoting	Soil and Sed: metals, PAHs, PCP	Р
	U.S. Government Moorings	Gould, Inc	GW: Pb, VOC/SVOC. Sed: VOC, Pb, As. Soil: As, Pb, Cd	Р
	Triangle North Portland Yard/Riedel			
	Port of Portland Terminal 4			
	GASCO/NWNG			
	Elf Atochem			
	Portland Shipyard			
	North Marine Drive			
	Time Oil Company			
	Mobil Oil			
	Gunderson			
	Linnton Oil Fire Training Grounds			

City	Brownfield or VCP or Other Site	Adj/Proximate NPL Site (5mi rad) that may also impact sediments	NPL Site Contaminants	Status
Tacoma, WA	Thea Foss - multiple properties	Commencement Bay Near Shore - includes Thea Foss Waterway itself	PAHs, pthalate, mercury, PCB	Р
		Tacoma Tar Pits	Tar-constituent contaminants	F
Bellingham, WA	Roeder Avenue Landfill		Soil: PCP, PAHs, carrier oil, dioxin. Traces of these found in sed, but no cleanup reqd.	Р
Stockton, CA	Weber Block	Whatcom Waterway non-NPL site	Hg, 4-methylphenol, phenol	Р

Appendix B. Certified, Verified, and Evaluated Site Characterization Tools

Important Definitions

verify - to establish or prove the truth of the performance of a technology under specific, predetermined criteria or protocols and adequate data quality assurance procedures.

evaluate - to carefully examine and judge the efficacy of a technology; to submit technologies for testing under conditions of observation and analysis

certify - to guarantee a technology as meeting a standard or performance criteria into the future

Source: EPA ETV Program

Site Characterization Technologies	Media	Vendor	Vendor Phone
immunoassay			
BiMelyze Field Screening Assay	S	Bio Nebraska	402-470-2100
		Strategic Diagnostics,	
EnSys PCB RISc Soil test kit	S	Newark, DE	302-456-6770
		Strategic Diagnostics,	
EnSys PETRO RISc Soil Test for HC	S	Newark, DE	302-456-6770
		Strategic Diagnostics,	
EnvrioGard Petrol. Fuel in soil	S	Newark, DE	302-456-6770
	_	Strategic Diagnostics,	
EnviroGard PCB	S	Newark, DE	302-456-6770
	a	Strategic Diagnostics,	
EnvrioGard TNT test	S	Newark, DE	302-456-6770
	0.111	Strategic Diagnostics,	202 456 (770
Ohmicron PAH RaPID ASSAY	S, W	Newark, DE	302-456-6770
Ohmicron PCB RaPID ASSAY for PCB	S, W	Strategic Diagnostics, Newark, DE	302-456-6770
Uninicion PCB RaPID ASSAT TOT PCB	5, w		502-450-0770
Ohmicron PCB RaPID ASSAY for PCP	S, W	Strategic Diagnostics, Newark, DE	302-456-6770
Ommeron Feb Karnb ASSAT for Fer	5, W	Strategic Diagnostics,	302-430-0770
Ohmicron Total BTEX RaPID ASSAY	S, W	Newark, DE	302-456-6770
Children Total DTEX Rai ID 765771	5, 11	Strategic Diagnostics,	502 450 0770
Ohmicron TNT RaPID ASSAY	S, W	Newark, DE	302-456-6770
	-,	Strategic Diagnostics,	
SDI PCB DTECH	S	Newark, DE	302-456-6770
		Strategic Diagnostics,	
SDI DTECH BTEX	S, W	Newark, DE	302-456-6770
		Strategic Diagnostics,	
SDI DTECH TNT	S, W	Newark, DE	302-456-6770
		Strategic Diagnostics,	
SDI DTECH RDX (cyclotrimethylenerinitramine)	S, W	Newark, DE	302-456-6770

CalEPA Pollution Tech. Certification Program

cone penetrometer with laser induced flourometry

Navy Cone Penetrometer (SCAPS-LIF) for TPH, PAH S

Navy NraD/SPAWAR, San Diego, CA

619-553-1172

EPA Environmental Technology Verification (ETV)			
Note, verification differs from certification - read reports	1		
Site Characterization Technologies	Media	Vendor	Vendor Phone
cone penetrometer with laser induced flourometry			
Rapid Optical Screening Tool for TPH, PAH	S	Fugro Geosciences, Houston, TX	713-778-5580
Navy Cone Penetrometer (SCAPS-LIF) for TPH, PAH	S	Navy NraD/SPAWAR, San Diego, CA	619-553-1172
field analytical tools for PCBs			
L2000 PCB/Chloride Analyzer	S, DF, Wp	Dexsil Corporation, Hamden, CT	203-288-3509
EST 4100 Vapor Detector	S, Wp	Electric Sensor Technology	805-480-1494
Envirologix - PCB in Soil Tube Assay	S	Envirologix, Portland, ME Hach Company, Loveland,	207-797-0300
PCB Immunoassay Kit	S	CO	800-227-4224
SDI PCB DTECH	S	Strategic Diagnostics, Newark, DE Strategic Diagnostics,	302-456-6770
EnviroGard PCB	S	Newark, DE	302-456-6770
	5	Strategic Diagnostics,	302 130 0770
SDI RaPID ASSAY for PCB Analysis	S, W	Newark, DE	302-456-6770
portable GC/MS			
EM-640	W, S, SG	Bruker-Daltonik Products, Germany Bruker-Daltonics, Billerca,	49 (421) 22 05- 200
SpectraTrak 672	W, S, SG		978-667-9580
soil/soil gas sampling techniques		Art's Manuf. and Supply, Sauk	-
AMS Dual Tube Liner Sampler	S	City, WI Clements and Assoc., Newton	800-635-7330
JMC Environmentalist's Soil Probe	S	IA	515-792-8285 800-
Large Bore Soil Sampler (Geoprobe)	S	Geoprobe Systems, Salina, KS Beacon Env. Services, Forest	
Emflux Soil Gas Investigation System	S	Hill, MD SimulProbe Technologies,	410-838-8780
Core Barrel Sampler	S	Novato, CA	call NERL
Gore-Sorber Screening Survey Passive SGS System	S	W.L. Gore and Associates	888-914-4673
well-head monitoring for VOCs			
EST 4100 Vapor Detector	W	Electric Sensor Technology Inficon Inc., East Syracuse,	805-480-1494
HAPSITE	W	NY	315-434-1100

		Calif. Analytical Inst./Innova,	
Type 1312 Multi-gas Monitor	W	Orange, CA	714-974-5560
Voyager	W	Perkin-Elmer, Norwalk, CT	800-762-4000
Scentograph Plus II	W	Sentex Systems, Fairfield, NJ	800-736-8394

Noise: evaluation differs from certification - read reportsVendorVendor PhoneSile Characterization TechnologiesMediaVendorVendor Phonesediment sampling devicesArt's Manuf. and Supply, Sauk (Ty, W1 and Supply, Sauk)Sol-35-7330 (Aquatic Rsrch Instruments, Aquatic Rsrch Instruments, Instruments, Russian Peat BorerASCity, W1 and Sol-32-0482field portable x-ray fluorescenceSHNU Systems, Newton, MA617-964-6690 (S0-9406-9000)X-MET 920-PXSMetroex, Ewing, NJ609-406-9000 Niton Corporation, Bedford, Niton Corporation, Call NERL800-875-1578 (C-Thru Technologies, (C-Thru Technologies, Niton Corporation, Bedford, Niton Corporation, Bedford, Niton Corporation, Bedford, Niton Corporation, Bedford, Niton Corporation, Bedford, Niton Corporation, Bedford, Niton Corporation, Call NERL800-875-1578 (C-Thru Technologies, (C-Thru Technologie	Superfund Innovative Technology Evaluation (SITE)			
Site Characterization TechnologiesMediaVendorVendor Phonesediment sampling devicesArt's Manuf, and Supply, SaukSplit Core Sampler for Submerged SedimentsASCity, W1 Aquatic Rsrch Instruments, Aquatic Rsrch Instruments, B00-320-9482Russian Peat BorerASLemhi, ID800-635-7330 Aquatic Rsrch Instruments, B00-320-9482 <i>field portable x-ray fluorescence</i> SHNU Systems, Newton, MA617-964-6690SEFA-P. Analyzer (now the XP1000)SHNU Systems, Newton, MA609-406-9000 Niton Corporation, Bedford, Niton Corporation, Bedford, Niton Corporation, Bedford, S800-875-1578 C-Thru Technologies, C-Thru Technologies, S800-875-1578 C-Thru Technologies, C-Thru Technologies, S800-465-5323MAP Spectrum AnalyzerSKenewick, WA800-465-5323TN 9000STN Spectrace, Sunnyvale, CA408-744-1414TN 9000STN Spectrace, Sunnyvale, CA408-744-1414TN Pb AnalyzerSBio Nebraska402-470-2100 call NERLsoil and soil gas samplerSClements and Assoc., Newton, TX515-792-8285JPC-1995 SITE tests (some tools have been updated) cone penetrometer with laser induced flourometrySFugro Geosciences, Houston, Navy NraD/SPAWAR, SanNavy Cone Penetrometer (SCAPS-LIF) for TPH, PAHSTX Navy NraD/SPAWAR, San619-553-1172pretable GC/MSSRuker-Daltonik Products, Navy NraD/SPAWAR, San49 (421) 22 05- 200Precursor of EM-640*S, WS, WS, EPA, OSWER-OERR703-603-8831 <th></th> <th></th> <th></th> <th></th>				
sediment sampling devices Split Core Sampler for Submerged Sediments Art's Manuf. and Supply, Sauk Split Core Sampler for Submerged Sediments As City, WI Aquatic Rsrch Instruments, Aquatic Rsrch Instruments, Aquatic Rsrch Instruments, As City, WI Aquatic Rsrch Instruments, As City, WI Aquatic Rsrch Instruments, Aguatic Rsrch Instruments, As City, WI Aquatic Rsrch Instruments, As Ou-352-7330 Aquatic Rsrch Instruments, As Ou-320-9482 Field portable x-ray fluorescence SEFA-P Analyzer (now the XP1000) S HNU Systems, Newton, MA Cit-964-6690 X-MET 920-PP S Metroex, Ewing, NJ 609-406-9000 Niton Corporation, Bedford, MA S00-875-1578 C-Thru Technologies, KAET 920-MP S MA S City, WI Aguatic Rstenewick, WA 800-875-1578 C-Thru Technologies, KABO-875-1578 C-Thru Technologies, C-Thru Technologies, MA S S City, WI S MA S City, WI S MA S00-875-1578 C-Thru Technologies, MA S S City, WI S S S S S S S S S S S S S S S S S S S	·· · · · ·	Modia	Vandar	Vandar Phona
Art's Manuf. and Supply, Sauk City, W1Art's Manuf. and Supply, Sauk City, W1800-635-7330 Aquatic Rsrch Instruments, Aquatic Rsrch Instruments, Mausic Rsrch Instruments, Sciences, Ewing, NJ Mausic Robot Radoc 9000 Nition Corporation, Bedford, Nition Corporation, Bedford, Radoc-9000 Nition Corporation, Bedford, Radoc-9000 Nition Corporation, Bedford, Radoc-9000 Nition Corporation, Bedford, Radoc-9000 Nition Corporation, Bedford, Radoc-9000 Nition Corporation, Bedford, Radoc-9000 Nition Corporation, Bedford, Radoc-9000 Sciences, KWA Rsrch Nabyzer800-875-1578 Gov-875-1578 C-Thru Technologies, Kennewick, WA Radoc-9000 Sciences, Sciences, Mausic, WA Rsrch 1141800-466-5323 Rob-906-85233 TN Spectrace, Sunnyvale, CA 408-744-1414Immunoassay BiMelyze Field Screening Assay Science penetrometer with laser induced flourometrySBio Nebraska Radiometer402-470-2100 Clements and Assoc., Newton, TXSuppressive Science Scie		weula	venuor	venuor Phone
Split Core Sampler for Submerged SedimentsASCity, WI800-635-7330 Aquatic Rsrch Instruments, Lemhi, ID800-635-7330 Aquatic Rsrch Instruments, Russian Peat Borer800-320-9482Russian Peat BorerASLemhi, ID800-320-9482 <i>field portable x-ray fluorescence</i> SHNU Systems, Newton, MA617-964-6690 609-406-9000X-MET 920-PSMetroex, Ewing, NJ609-406-9000 Niton Corporation, Bedford, Niton Corporation, Bedford, S609-406-9000 Niton Corporation, Bedford, NITO Poot800-875-1578 C-Thru Technologies, S800-486-5323 R04-8523MAP Spectrum Analyzer (300 Series)STN Spectrace, Sunnyvale, CA408-744-1414 TN Spectrace, Sunnyvale, CA408-744-1414TN 900STN Spectrace, Sunnyvale, CA408-744-1414TN 9b AnalyzerSBio Nebraska402-470-2100 call NERLsoil and soil gas samplerSRadiometercall NERLsoil and soil gas samplerSFugro Geosciences, Houston, Navy NraD/SPAWAR, San Diego, CA515-792-8285pre-1995 SITE tests (some tools have been updated) cone penetrometer with laser induced flourometrySFugro Geosciences, Houston, Navy NraD/SPAWAR, San Diego, CA619-553-1172portable GC/MSSBruker-Daltonik Products, 49 (421) 22 05- 200200precursor of EM-640* FASP Method for PCBS, W, SGBruker-Daltonik Products, 49 (421) 22 05- 200s, Wu US, EPA, OSWER-OERR703-603-8831spectrometers Long Path Fourier Transform Infared Spectrometer*SMDA Scientific	seaimeni sampling aevices			
Aquatic Rsrch Instruments, Lemhi, IDAquatic Rsrch Instruments, Lemhi, ID800-320-9482field portable x-ray fluorescenceSHNU Systems, Newton, MA617-964-6690SEFA-P Analyzer (now the XP1000)SHNU Systems, Newton, MA617-964-6690X-MET 920-PSMetroex, Ewing, NJ609-406-9000X-MET 920-MPSMetroex, Ewing, NJ609-406-9000XL Spectrum Analyzer (300 Series)SMA800-875-1578C-Thru Technologies, MAP Spectrum AnalyzerSKennewick, WA800-466-5323TN 900STN Spectrace, Sunnyvale, CA408-744-1414InmunoassaySTN Spectrace, Sunnyvale, CA408-744-1414immunoassaySBio Nebraska402-470-2100Soil and soil gas samplerSClements and Assoc., Newton, IA515-792-8285JMC Environmentalist's Soil ProbeSFugro Geosciences, Houston, Navy NraD/SPAWAR, San713-778-5580Navy Cone Penetrometer with laser induced flourometrySBruker-Daltonik Products, 20049 (421) 22 05- 205portable GC/MSS, W, SGGermany 20020090-533-831Precursor of EM-640* FASP Method for PCBS, WU.S. EPA, OSWER-OERR703-603-8831SpectrometersS, WU.S. EPA, OSWER-OERR703-603-8831Long Path Fourier Transform Infared Spectrometer*SMDA Scientificcall NERL	Split Core Sempler for Submerged Sediments	15		
Russian Peat BorerASLemhi, ID800-320-9482field portable x-ray fluorescenceSHNU Systems, Newton, MA617-964-6690SEFA-P Analyzer (now the XP1000)SHNU Systems, Newton, MA609-406-9000X-MET 920-PSMetroex, Ewing, NJ609-406-9000X-MET 920-MPSMetroex, Ewing, NJ609-406-9000XL Spectrum Analyzer (300 Series)SKennewick, WA800-875-1578MAP Spectrum AnalyzerSKennewick, WA800-466-5323TN 9000STN Spectrace, Sunnyvale, CA408-744-1414TN 9000STN Spectrace, Sunnyvale, CA408-744-1414TN 9b AnalyzerSBio Nebraska402-470-2100call and soil gas samplerSBio Nebraska402-470-2100JNC Environmentalist's Soil ProbeSClements and Assoc., Newton, IA515-792-8285pre-1995 SITE tests (some tools have been updated) core penetrometer with laser induced flourometryFurgo Geosciences, Houston, Navy NraD/SPAWAR, San713-778-5580Navy Cone Penetrometer (SCAPS-LIF) for TPH, PAHSFurger-Daltonik Products, Precursor of EM-640*90 (421) 22 05- 200pretable GC/MSFuster-Dalton for CPB S, WS, WFuster-Daltonik Products, 20090 (421) 22 05- 200pretable GC/MSS, WS, WGermany U.S. EPA, OSWER-OERR703-603-8831FASP Method for PCB FASP Method for PCBS, WS, WS, W30-603-8831FASP Method for PCB FASP Method for PCPSS, WS, W3	spin Core sampler for Submerged Sediments	AS	•	800-055-7550
SEFA-P Analyzer (now the XP1000)SHNU Systems, Newton, MA617-964-6690X-MET 920-PSMetroex, Ewing, NJ609-406-9000X-MET 920-MPSMetroex, Ewing, NJ609-406-9000XL Spectrum Analyzer (300 Series)SMA800-875-1578MAP Spectrum Analyzer (300 Series)SKennewick, WA800-466-5323MAP Spectrum AnalyzerSKennewick, WA800-466-5323TN 9000STN Spectrace, Sunnyvale, CA408-744-1414TN Pb AnalyzerSBio Nebraska402-470-2100call NERLSBio Nebraska402-470-2100soil and soil gas samplerSRadiometercall NERLJMC Environmentalist's Soil ProbeSClements and Assoc., Newton, IA515-792-8285pre-1995 SITE tests (some tools have been updated) cone penetrometer with laser induced flourometrySFugro Geosciences, Houston, Navy NraD/SPAWAR, San Diego, CA713-778-5580Navy Cone Penetrometer (SCAPS-LIF) for TPH, PAHSFugro Geosciences, Houston, Navy NraD/SPAWAR, San Diego, CA619-553-1172portable GC/MSSW, SGGermany200FASP Method for PCBS, WU.S. EPA, OSWER-OERR703-603-8831FASP Method for PCPS, WU.S. EPA, OSWER-OERR703-603-8831spectrometersL, WS, WU.S. EPA, OSWER-OERR703-603-8831Long Path Fourier Transform Infared Spectrometer*SMDA Scientificcall NERL	Russian Peat Borer	AS		800-320-9482
SEFA-P Analyzer (now the XP1000)SHNU Systems, Newton, MA617-964-6690X-MET 920-PSMetroex, Ewing, NJ609-406-9000X-MET 920-MPSMetroex, Ewing, NJ609-406-9000XL Spectrum Analyzer (300 Series)SMA800-875-1578MAP Spectrum Analyzer (300 Series)SKennewick, WA800-466-5323MAP Spectrum AnalyzerSKennewick, WA800-466-5323TN 9000STN Spectrace, Sunnyvale, CA408-744-1414TN Pb AnalyzerSBio Nebraska402-470-2100call NERLSBio Nebraska402-470-2100soil and soil gas samplerSRadiometercall NERLJMC Environmentalist's Soil ProbeSClements and Assoc., Newton, IA515-792-8285pre-1995 SITE tests (some tools have been updated) cone penetrometer with laser induced flourometrySFugro Geosciences, Houston, Navy NraD/SPAWAR, San Diego, CA713-778-5580Navy Cone Penetrometer (SCAPS-LIF) for TPH, PAHSFugro Geosciences, Houston, Navy NraD/SPAWAR, San Diego, CA619-553-1172portable GC/MSSW, SGGermany200FASP Method for PCBS, WU.S. EPA, OSWER-OERR703-603-8831FASP Method for PCPS, WU.S. EPA, OSWER-OERR703-603-8831spectrometersL, WS, WU.S. EPA, OSWER-OERR703-603-8831Long Path Fourier Transform Infared Spectrometer*SMDA Scientificcall NERL	field portable x-ray fluorescence			
X-MET 920-PSMetroex, Ewing, NJ609-406-9000X-MET 920-MPSMetroex, Ewing, NJ609-406-9000XL Spectrum Analyzer (300 Series)SMA800-875-1578MAP Spectrum Analyzer (300 Series)SKennewick, WA800-466-5323MAP Spectrum AnalyzerSKennewick, WA800-466-5323TN 9000STN Spectrace, Sunnyvale, CA408-744-1414ImmunoassaySTN Spectrace, Sunnyvale, CA408-744-1414ImmunoassaySBio Nebraska402-470-2100rest Kit for Anodic Stripping Voltammetry for MercurySRadiometercall NERLsoil and soil gas samplerJClements and Assoc., Newton, IA515-792-8285pre-1995 SITE tests (some tools have been updated) cone penetrometer with laser induced flourometrySFugro Geosciences, Houston, Navy NraD/SPAWAR, San Diego, CA713-778-5580 Avay NraD/SPAWAR, San O 19-553-1172portable GC/MSS, W, SGBruker-Daltonik Products, Germany49 (421) 22 05- 200Precursor of EM-640*S, W, SGBruker-Daltonik Products, 49 (421) 22 05- 20049 (421) 22 05- 200FASP Method for PCBS, WU.S. EPA, OSWER-OERR703-603-8831FASP Method for PCPS, WU.S. EPA, OSWER-OERR703-603-8831spectrometersS, WU.S. EPA, OSWER-OERR703-603-8831spectrometersS, WU.S. EPA, OSWER-OERR703-603-8831		S	HNU Systems, Newton, MA	617-964-6690
X-MET 920-MP S Metroex, Ewing, NJ 609-406-9000 Niton Corporation, Bedford, MA 800-875-1578 C-Thru Technologies, MAP Spectrum Analyzer (300 Series) S Kennewick, WA 800-466-5323 TN 9000 S TN Spectrace, Sunnyvale, CA 408-744-1414 TN Pb Analyzer S TN Spectrace, Sunnyvale, CA 408-744-1414 S TN Spectrace, Sunnyvale, CA 408-744-1414 <i>immunoassay</i> BiMelyze Field Screening Assay S Bio Nebraska 402-470-2100 Test Kit for Anodic Stripping Voltammetry for Mercury S Radiometer call NERL <i>soil and soil gas sampler</i> JMC Environmentalist's Soil Probe S Lements and Assoc., Newton, JMC Environmentalist's Soil Probe S ITE tests (some tools have been updated) cone penetrometer with laser induced flourometry Rapid Optical Screening Tool for TPH, PAH S Diego, CA 619-553-1172 <i>portable GC/MS</i> Precursor of EM-640* S, W, SG Germany 200 FASP Method for PCB S, W U.S. EPA, OSWER-OERR 703-603-8831 FASP Method for PCP S, W U.S. EPA, OSWER-OERR 703-603-8831 S, W U.S. EPA, OSWER-OERR 703-603-8831 S, W U.S. EPA, OSWER-OERR 703-603-8831 S, W U.S. EPA, OSWER-OERR 703-603-8831	· · · · · · · · · · · · · · · · · · ·		-	
XL Spectrum Analyzer (300 Series)SNiton Corporation, Bedford, MA800-875-1578MAP Spectrum AnalyzerSC-Thru Technologies, C-Thru Technologies, TN Spectrace, Sunnyvale, CA800-466-5323MAP Spectrum AnalyzerSTN Spectrace, Sunnyvale, CA408-744-1414TN 9000STN Spectrace, Sunnyvale, CA408-744-1414TN Pb AnalyzerSBio Nebraska402-470-2100BiMelyze Field Screening AssaySBio Nebraska402-470-2100Test Kit for Anodic Stripping Voltammetry for MercurySClements and Assoc., Newton, IA515-792-8285soil and soil gas samplerLClements and Assoc., Newton, IA515-792-8285ync Environmentalist's Soil ProbeSFugro Geosciences, Houston, Navy NraD/SPAWAR, San Diego, CA619-553-1172portable GC/MSSS, W, SGBruker-Daltonik Products, Germany49 (421) 22 05- 200precursor of EM-640*S, W, SGBruker-Daltonik Products, 49 (421) 22 05- 200200FASP Method for PCBS, WU.S. EPA, OSWER-OERR703-603-8831FASP Method for PCPS, WU.S. EPA, OSWER-OERR703-603-8831spectrometersS, WU.S. EPA, OSWER-OERR703-603-8831spectrometersS, WMDA Scientificcall NERL			•	
XL Spectrum Analyzer (300 Series)SMA800-875-1578 C-Thru Technologies, Kennewick, WA800-875-1578 C-Thru Technologies, Kennewick, WA800-466-5323 S233MAP Spectrum AnalyzerSKennewick, WA800-466-5323 S233TN 9000STN Spectrace, Sunnyvale, CA408-744-1414TN Pb AnalyzerSBio Nebraska402-470-2100 Call NERLimmunoassaySBio Nebraska402-470-2100 Call NERLBiMelyze Field Screening AssaySBio Nebraska402-470-2100 Call NERLsoil and soil gas samplerSClements and Assoc., Newton, IA515-792-8285JMC Environmentalist's Soil ProbeSClements and Assoc., Newton, IA515-792-8285pre-1995 SITE tests (some tools have been updated) cone penetrometer with laser induced flourometryFugro Geosciences, Houston, Navy NraD/SPAWAR, San Diego, CA619-553-1172portable GC/MSSS, W, SGBruker-Daltonik Products, Germany49 (421) 22 05- 200precursor of EM-640*S, W, SGBruker-Daltonik Products, 49 (421) 22 05- Germany200FASP Method for PCBS, WU.S. EPA, OSWER-OERR703-603-8831 FASP Method for PCPspectrometersS, WU.S. EPA, OSWER-OERR703-603-8831spectrometersS, WU.S. EPA, OSWER-OERR703-603-8831spectrometersS, WU.S. EPA, OSWER-OERR703-603-8831		5	•	007-400-2000
MAP Spectrum AnalyzerSC-Thru Technologies, Kennewick, WA800-466-5323TN 9000STN Spectrace, Sunnyvale, CA408-744-1414TN Pb AnalyzerSTN Spectrace, Sunnyvale, CA408-744-1414immunoassaySBio Nebraska402-470-2100BiMelyze Field Screening AssaySBio Nebraska402-470-2100Test Kit for Anodic Stripping Voltammetry for MercurySRadiometercall NERLsoil and soil gas samplerSClements and Assoc., Newton, IA515-792-8285JMC Environmentalist's Soil ProbeSClements and Assoc., Newton, IA515-792-8285pre-1995 SITE tests (some tools have been updated) cone penetrometer with laser induced flourometrySFugro Geosciences, Houston, Navy NraD/SPAWAR, San Diego, CA713-778-5580 Navy NraD/SPAWAR, San Diego, CANavy Cone Penetrometer (SCAPS-LIF) for TPH, PAHSBruker-Daltonik Products, Germany49 (421) 22 05- 200portable GC/MSS, WU.S. EPA, OSWER-OERR703-603-8831 703-603-8831FASP Method for PCBS, WU.S. EPA, OSWER-OERR703-603-8831 703-603-8831spectrometersS, WU.S. EPA, OSWER-OERR703-603-8831spectrometersS, WU.S. EPA, OSWER-OERR703-603-8831spectrometersS, WU.S. EPA, OSWER-OERR703-603-8831	XI Spectrum Analyzer (300 Series)	S	-	800-875-1578
MAP Spectrum AnalyzerSKennewick, WA800-466-5323TN 9000STN Spectrace, Sunnyvale, CA408-744-1414TN Pb AnalyzerSTN Spectrace, Sunnyvale, CA408-744-1414immunoassay BiMelyze Field Screening AssaySBio Nebraska402-470-2100Test Kit for Anodic Stripping Voltammetry for MercurySRadiometercall NERLsoil and soil gas samplerIAClements and Assoc., Newton, IA515-792-8285JMC Environmentalist's Soil ProbeSFugro Geosciences, Houston, Navy Cone Penetrometer with laser induced flourometryFugro Geosciences, Houston, Navy NraD/SPAWAR, San Diego, CA713-778-5580Navy Cone Penetrometer (SCAPS-LIF) for TPH, PAHSTX713-778-5580portable GC/MSSS, W, SGGermany Cermany200FASP Method for PCBS, WU.S. EPA, OSWER-OERR703-603-8831FASP Method for PCPS, WU.S. EPA, OSWER-OERR703-603-8831spectrometersLong Path Fourier Transform Infared Spectrometer*SMDA Scientificcall NERL	AL Spectrum Analyzer (500 Series)	5		000-075-1570
TN 9000STN Spectrace, Sunnyvale, CA408-744-1414TN Pb AnalyzerSTN Spectrace, Sunnyvale, CA408-744-1414immunoassaySBio Nebraska402-470-2100BiMelyze Field Screening AssaySBio Nebraska402-470-2100TR Spectrace, Sunnyvale, CA408-744-1414SimmunoassaySBio Nebraska402-470-2100RadiometerSRadiometercall NERLsoil and soil gas samplerIA515-792-8285JMC Environmentalist's Soil ProbeSFugro Geosciences, Houston, TX515-792-8285pre-1995 SITE tests (some tools have been updated) cone penetrometer with laser induced flourometrySFugro Geosciences, Houston, TX713-778-5580Navy Cone Penetrometer (SCAPS-LIF) for TPH, PAHSFugro Geosciences, Houston, TX619-553-1172portable GC/MSSS, W, SG S, WGermany200FASP Method for PCBS, WS, WU.S. EPA, OSWER-OERR703-603-8831FASP Method for PCPS, WU.S. EPA, OSWER-OERR703-603-8831spectrometersS, WU.S. EPA, OSWER-OERR703-603-8831spectrometersSMDA Scientificcall NERL	MAP Spectrum Analyzer	S		800-466-5323
TN Pb AnalyzerSTN Spectrace, Sunnyvale, CA408-744-1414immunoassay BiMelyze Field Screening AssaySBio Nebraska402-470-2100 call NERLsoil and soil gas samplerSRadiometerClements and Assoc., Newton, IA515-792-8285JMC Environmentalist's Soil ProbeSClements and Assoc., Newton, IA515-792-8285pre-1995 SITE tests (some tools have been updated) cone penetrometer with laser induced flourometryFugro Geosciences, Houston, TX713-778-5580 Anavy NraD/SPAWAR, SanNavy Cone Penetrometer (SCAPS-LIF) for TPH, PAHSFugro Geosciences, Houston, Navy NraD/SPAWAR, San619-553-1172portable GC/MSBruker-Daltonik Products, S, W, SG49 (421) 22 05- 200200FASP Method for PCBS, WU.S. EPA, OSWER-OERR703-603-8831spectrometersS, WU.S. EPA, OSWER-OERR703-603-8831spectrometersSMDA Scientificcall NERL	· ·			
immunoassay BiMelyze Field Screening Assay S Bio Nebraska 402-470-2100 Test Kit for Anodic Stripping Voltammetry for Mercury S Radiometer call NERL soil and soil gas sampler JMC Environmentalist's Soil Probe S IA 515-792-8285 pre-1995 SITE tests (some tools have been updated) cone penetrometer with laser induced flourometry Rapid Optical Screening Tool for TPH, PAH S TX 713-778-5580 Navy Cone Penetrometer (SCAPS-LIF) for TPH, PAH S Diego, CA 619-553-1172 portable GC/MS Precursor of EM-640* S, W, SG Germany 200 FASP Method for PCB S, W U.S. EPA, OSWER-OERR 703-603-8831 FASP Method for PCP S, W U.S. EPA, OSWER-OERR 703-603-8831 spectrometers Long Path Fourier Transform Infared Spectrometer* S MDA Scientific call NERL				
BiMelyze Field Screening AssaySBio Nebraska402-470-2100 call NERLTest Kit for Anodic Stripping Voltammetry for MercurySRadiometercall NERLsoil and soil gas samplerClements and Assoc., Newton, IA515-792-8285JMC Environmentalist's Soil ProbeSClements and Assoc., Newton, IA515-792-8285pre-1995 SITE tests (some tools have been updated) cone penetrometer with laser induced flourometryFugro Geosciences, Houston, TX713-778-5580Rapid Optical Screening Tool for TPH, PAHSFugro Geosciences, Houston, TX713-778-5580Navy Cone Penetrometer (SCAPS-LIF) for TPH, PAHSBruker-Daltonik Products, Germany49 (421) 22 05- 200Precursor of EM-640*S, WS, WGermany200FASP Method for PCBS, WS, WU.S. EPA, OSWER-OERR703-603-8831FASP Method for PCPS, WSMDA Scientificcall NERL	IN Po Analyzer	3	IN Spectrace, Sunnyvale, CA	408-744-1414
Test Kit for Anodic Stripping Voltammetry for MercurySRadiometercall NERLsoil and soil gas samplerSClements and Assoc., Newton, IA515-792-8285JMC Environmentalist's Soil ProbeSClements and Assoc., Newton, IA515-792-8285pre-1995 SITE tests (some tools have been updated) cone penetrometer with laser induced flourometrySFugro Geosciences, Houston, TX713-778-5580Rapid Optical Screening Tool for TPH, PAHSFugro Geosciences, Houston, TX713-778-5580Navy Cone Penetrometer (SCAPS-LIF) for TPH, PAHSBruker-Daltonik Products, Germany49 (421) 22 05- 200portable GC/MSS, W, SG S, WS, W, SG S, WBruker-Daltonik Products, 20049 (421) 22 05- 200Precursor of EM-640* FASP Method for PCB FASP Method for PCPS, WS, WU.S. EPA, OSWER-OERR 703-603-8831703-603-8831 703-603-8831spectrometers Long Path Fourier Transform Infared Spectrometer*SMDA Scientificcall NERL	immunoassay			
soil and soil gas sampler JMC Environmentalist's Soil Probe S IA 515-792-8285 pre-1995 SITE tests (some tools have been updated) cone penetrometer with laser induced flourometry Rapid Optical Screening Tool for TPH, PAH S TX 713-778-5580 Navy Cone Penetrometer (SCAPS-LIF) for TPH, PAH S Diego, CA 619-553-1172 portable GC/MS Precursor of EM-640* S, W, SG Germany 200 FASP Method for PCB S, W U.S. EPA, OSWER-OERR 703-603-8831 FASP Method for PCP S, W U.S. EPA, OSWER-OERR 703-603-8831 spectrometers Long Path Fourier Transform Infared Spectrometer* S MDA Scientific call NERL				
JMC Environmentalist's Soil ProbeSClements and Assoc., Newton, IA515-792-8285JMC Environmentalist's Soil ProbeSIA515-792-8285pre-1995 SITE tests (some tools have been updated) cone penetrometer with laser induced flourometryFugro Geosciences, Houston, TX713-778-5580Rapid Optical Screening Tool for TPH, PAHSTX713-778-5580Navy Cone Penetrometer (SCAPS-LIF) for TPH, PAHSDiego, CA619-553-1172portable GC/MSSS, W, SGBruker-Daltonik Products, Germany49 (421) 22 05- 200Precursor of EM-640*S, W, SGGermany200FASP Method for PCBS, WU.S. EPA, OSWER-OERR703-603-8831FASP Method for PCPS, WU.S. EPA, OSWER-OERR703-603-8831spectrometersSMDA Scientificcall NERL	Test Kit for Anodic Stripping Voltammetry for Mercury	S	Radiometer	call NERL
JMC Environmentalist's Soil ProbeSIA515-792-8285pre-1995 SITE tests (some tools have been updated) cone penetrometer with laser induced flourometryFugro Geosciences, Houston, TX713-778-5580Rapid Optical Screening Tool for TPH, PAHSFugro Geosciences, Houston, Navy NraD/SPAWAR, San Diego, CA619-553-1172portable GC/MSSS, W, SGBruker-Daltonik Products, Germany49 (421) 22 05- 200FASP Method for PCBS, W, SGSermany200FASP Method for PCPS, WU.S. EPA, OSWER-OERR U.S. EPA, OSWER-OERR703-603-8831spectrometersS, WSMDA Scientificcall NERL	soil and soil gas sampler			
pre-1995 SITE tests (some tools have been updated) cone penetrometer with laser induced flourometry Rapid Optical Screening Tool for TPH, PAH Navy Cone Penetrometer (SCAPS-LIF) for TPH, PAH S Precursor of EM-640* FASP Method for PCB FASP Method for PCP S, W Long Path Fourier Transform Infared Spectrometer* S MDA Scientific S MDA Scientific S MD				
cone penetrometer with laser induced flourometryFugro Geosciences, Houston, TX713-778-5580Rapid Optical Screening Tool for TPH, PAHSTX713-778-5580Navy Cone Penetrometer (SCAPS-LIF) for TPH, PAHSNavy NraD/SPAWAR, San Diego, CA619-553-1172portable GC/MSBruker-Daltonik Products, Germany49 (421) 22 05- 200Precursor of EM-640*S, W, SG S, W, SGBruker-Daltonik Products, Germany49 (421) 22 05- 200FASP Method for PCBS, WU.S. EPA, OSWER-OERR S, W703-603-8831 703-603-8831spectrometersS, WU.S. EPA, OSWER-OERR703-603-8831 703-603-8831	JMC Environmentalist's Soil Probe	S	IA	515-792-8285
Rapid Optical Screening Tool for TPH, PAHSFugro Geosciences, Houston, TX713-778-5580Navy Cone Penetrometer (SCAPS-LIF) for TPH, PAHSNavy NraD/SPAWAR, San Diego, CA619-553-1172portable GC/MSSSBruker-Daltonik Products, Germany49 (421) 22 05- 200Precursor of EM-640*S, W, SGGermany200FASP Method for PCBS, WU.S. EPA, OSWER-OERR U.S. EPA, OSWER-OERR703-603-8831SpectrometersS, WS, WU.S. EPA, OSWER-OERR703-603-8831	pre-1995 SITE tests (some tools have been updated)			
Rapid Optical Screening Tool for TPH, PAHSTX713-778-5580Navy Cone Penetrometer (SCAPS-LIF) for TPH, PAHSDiego, CA619-553-1172portable GC/MSBruker-Daltonik Products, Germany49 (421) 22 05-Precursor of EM-640*S, W, SGGermany200FASP Method for PCBS, WU.S. EPA, OSWER-OERR703-603-8831FASP Method for PCPS, WU.S. EPA, OSWER-OERR703-603-8831spectrometersS, WSMDA Scientificcall NERL	cone penetrometer with laser induced flourometry			
Navy NraD/SPAWAR, San Diego, CANavy NraD/SPAWAR, San Diego, CA619-553-1172 <i>portable GC/MS</i> Bruker-Daltonik Products, Germany49 (421) 22 05- 200Precursor of EM-640*S, W, SG S, W, SG GermanyGermany200FASP Method for PCBS, WU.S. EPA, OSWER-OERR 703-603-8831703-603-8831FASP Method for PCPS, WU.S. EPA, OSWER-OERR703-603-8831spectrometersLong Path Fourier Transform Infared Spectrometer*SMDA Scientificcall NERL			Fugro Geosciences, Houston,	
Navy Cone Penetrometer (SCAPS-LIF) for TPH, PAHSDiego, CA619-553-1172portable GC/MSBruker-Daltonik Products, Germany49 (421) 22 05-Precursor of EM-640*S, W, SGGermany200FASP Method for PCBS, WU.S. EPA, OSWER-OERR703-603-8831FASP Method for PCPS, WU.S. EPA, OSWER-OERR703-603-8831spectrometersS, WU.S. EPA, OSWER-OERR703-603-8831	Rapid Optical Screening Tool for TPH, PAH	S	TX	713-778-5580
portable GC/MSBruker-Daltonik Products, 49 (421) 22 05- 200Precursor of EM-640*S, W, SG S, W, SG GermanyGermany 200FASP Method for PCBS, W S, WU.S. EPA, OSWER-OERR U.S. EPA, OSWER-OERR703-603-8831FASP Method for PCPS, WU.S. EPA, OSWER-OERR T03-603-8831703-603-8831spectrometersSMDA Scientificcall NERL			Navy NraD/SPAWAR, San	
SectrometersBruker-Daltonik Products,49 (421) 22 05-Precursor of EM-640*S, W, SGGermany200FASP Method for PCBS, WU.S. EPA, OSWER-OERR703-603-8831FASP Method for PCPS, WU.S. EPA, OSWER-OERR703-603-8831spectrometersSMDA Scientificcall NERL	Navy Cone Penetrometer (SCAPS-LIF) for TPH, PAH	S	Diego, CA	619-553-1172
Precursor of EM-640*S, W, SGGermany200FASP Method for PCBS, WU.S. EPA, OSWER-OERR703-603-8831FASP Method for PCPS, WU.S. EPA, OSWER-OERR703-603-8831spectrometersS, WU.S. EPA, OSWER-OERR703-603-8831Long Path Fourier Transform Infared Spectrometer*SMDA Scientificcall NERL	portable GC/MS			
FASP Method for PCBS, WU.S. EPA, OSWER-OERR703-603-8831FASP Method for PCPS, WU.S. EPA, OSWER-OERR703-603-8831spectrometersS, WU.S. EPA, OSWER-OERR703-603-8831Long Path Fourier Transform Infared Spectrometer*SMDA Scientificcall NERL				
FASP Method for PCPS, WU.S. EPA, OSWER-OERR703-603-8831spectrometersSMDA Scientificcall NERL		S, W, SG	•	
spectrometers Long Path Fourier Transform Infared Spectrometer* S MDA Scientific call NERL	FASP Method for PCB	S, W	U.S. EPA, OSWER-OERR	703-603-8831
Long Path Fourier Transform Infared Spectrometer* S MDA Scientific call NERL	FASP Method for PCP	S, W	U.S. EPA, OSWER-OERR	703-603-8831
	spectrometers			
Canister-based Sector Sampler SG Xontech, Van Nuys, CA 818-787-2593	Long Path Fourier Transform Infared Spectrometer*	S	MDA Scientific	call NERL
	Canister-based Sector Sampler	SG	Xontech, Van Nuys, CA	818-787-2593

immunoassay

	S, DF,	Dexsil Corporation, Hamden,	
L2000 PCB/Chloride Analyzer	Wp	CT	203-288-3509
		Dexsil Corporation, Hamden,	
Clor-N-Soil PCB Test Kit	S	СТ	203-288-3509
		Strategic Diagnostics,	
EnviroGard PCB	S	Newark, DE	302-456-6770
		Strategic Diagnostics,	
Ohmicron PCB RaPID ASSAY for PCP	S, W	Newark, DE	302-456-6770
		Strategic Diagnostics,	
EnviroGard PCP	S, W	Newark, DE	302-456-6770
		Strategic Diagnostics,	
EnSys PCP RISc Soil test kit	S, W	Newark, DE	302-456-6770
PCP Test Kit	S	HNU Systems, Newton, MA	617-964-6690
		Westinghouse Gov't Env	
PCP Test Kit*	S	Services	call NERL

Env. Security Technology Certification Program

Department of Defense

Note: ETSCP does not confer a "certification". Results determine DoD application & commercialization prospects for the tool.

Verified Site Characterization Technologies	Media	Vendor	Vendor Phone
Navy Cone Penetrometer (SCAPS-LIF) for TPH, PAH	S, W	Navy NraD/SPAWAR, San Diego, CA	619-553-2778
ESTCP Projects in Progress	Media	Contact and affiliation	Contact Phone
Rapid Sediment Characterization	AS	Dr. James Leather, USN	619-553-6240
Quantifying In Situ Contaminant Mobility in MarineSed	AS	Mr. Tom Hampton, USN	619-553-1172
SCAPS Heavy Metal Sensors	S	Dr. Stephen Lieberman, USN	619-553-2778
Tri-Service SCAPS Demonstration/Validation	S, W	Mr. George Robitaille, USA	410-612-6865
In Situ Radiation Detection	S	Mr. Chris Dewitt, USAF	505-846-0053
High Resolution Seismic Reflection (for DNAPLs)	Subsurf.	Mr. Nate Sinclair, USN	805-982-1005
TNT and RDX-detecting immunosensors	S	Ms. Anne Kusterbeck, USN	202-404-6042
Electromagnetic Surveys for 3D Imaging of Contam.	Subsurf.	Mr. Nate Sinclair, USN	805-982-1005

Rapid	Commercialization	Initiative
-------	-------------------	------------

Federal Multi-Agency Cooperation			
Verified Site Characterization Technologies	Media	Vendor	Vendor Phone
Multisampling Suction Lysimeter	S, W	Bladon International Hanby Environmental Lab,	Oak Brook, IL
Portable Spectrometer for use with test kits	S, W	Inc	281-391-4257

Useful phone numbers

NERL - Research Triangle Park, NC: (919) 541-2106 NERL - Las Vegas: (702) 798-2525 NERL - Cincinnati: (513) 569-7577 NRMRL - Washington, DC: (202) 564-3212

S, W	Bladon International	Oak Brook, IL
	Hanby Environmental Lab,	
S, W	Inc	281-391-4257

Key

Media S-soil W-water (incl groundwater) G-soil gas (air) AS-aquatic sediment DF-dielectric fluids Wp- surface wipes

*=report out of stock-"Media" represents only tested media